GULF STATES MARINE FISHERIES COMMISSION

Law Summary 2012



A Summary of Marine Fishing Laws & Regulations for the Gulf States

Sept 2012 GSMFC No. 209

The following is an unofficial compilation of marine laws and regulations for the Gulf States. Enforcement personnel of the Gulf States compiled it specifically for their use and convenience. The information is current as of September 1, 2012; however, changes may occur in each state at any time. For definitive enforcement regulations in your area, contact state or federal agencies directly.

GULF STATES MARINE FISHERIES COMMISSION Law Enforcement Committee

Major Scott Bannon Alabama Marine Resources Division

Colonel Walter Chataginer
Mississippi Department of Marine Resources
Office of Marine Patrol

Captain Rob W. Beaton
Florida Fish & Wildlife Conservation
Commission
Division of Law Enforcement

Assistant Chief Brandi L. Reeder Texas Parks & Wildlife Department Fisheries Enforcement

Lt. Colonel Jeff Mayne, *Chair*Louisiana Department of Wildlife & Fisheries
Division of Law Enforcement

Harold M. Robbins, Jr.
Special Agent in Charge
NOAA Office of Law Enforcement
Southeast Enforcement Division

Dr. Karen Raine Senior Enforcement Attorney NOAA General Counsel for Enforcement & Litigation, Southeast Region

James R. Gale
Special Agent in Charge
U.S. Fish & Wildlife Service
Office of Law Enforcement, Southeast Region

LCDR Jason Brand U.S. Coast Guard – District Eight Enforcement

Edited by
Debbie McIntyre
Gulf States Marine Fisheries Commission
2404 Government Street
Ocean Springs, Mississippi 39564
(228) 875-5912
www.gsmfc.org



TABLE OF CONTENTS

ALABAMA	1
Commercial Saltwater Regulations	12
Recreational Saltwater Regulations	13
FLORIDA	15
Recreational Saltwater Regulations	28
Commercial Saltwater Regulations	
LOUISIANA	67
Recreational Saltwater Regulations	86
Commercial Saltwater Regulations	
MISSISSIPPI	138
Commercial Saltwater Regulations	143
Recreational Saltwater Regulations	
TEXAS	178
Recreational Saltwater Regulations	206
Commercial Saltwater Regulations	
GULF OF MEXICO FEDERAL WATERS	260
Recreational Saltwater Regulations for Gulf of Mexico Federal Waters	263
Commercial Saltwater Regulations for Gulf of Mexico Federal Waters	287

ALABAMA

The following is an unofficial compilation of marine laws and regulations for Alabama. The information is current as of September, 2012, but changes may occur at any time. For definitive enforcement regulations, please contact the Alabama Marine Resources Division (AMRD), P.O. Box 189, Dauphin Island, Alabama 36528 (251) 861-2882, or visit our web page at www.outdooralabama.com.

Residency Requirements

Annual Resident Freshwater or Saltwater Fishing License

Any person who has been a bona fide resident of this state for a period of not less than 90 days prior to making application and who is between the ages of 16 and 65.

Use of Commercial Fishing Gear

A resident of the state of Alabama, as applicable to this article, shall be a person who has resided continuously in this state for 12 months prior to making application for a license. Wholesale and retail licenses shall be issued in the same manner and under the same provisions as provided under other licenses.

Proof of Residency

A current valid Alabama's driver's license or two of the following:

- Certificate of employment if containing proof of permanent residency.
- Copy of home property tax.
- Copy of previous year's tax return (mailing address only).
- Health insurance forms with address.
- The last three months of a utility bill with mailing address.
- Student identification plus copy of residence agreement or any other proof of residence listed.
- Military personnel with an out-of-state driver's license must have a copy of order of assignment to Alabama for a minimum of 30 days, or have Alabama as home of record.
- Health insurance card with address.
- Telephone calling card with address.
- Copy of school registration for non-driving students.
- Voter registration.
- Other legal documents that may establish residency after approval by the conservation department.

A non-driver identification card issued by the department of public safety is not acceptable proof of residency.

Saltwater Jurisdiction

For the purpose of saltwater commercial and recreational fishing and seafood management activities the following areas would be under the authority of the Marine Resources Division as defined in 220-2-.42. Those areas, which occur south of the following line, beginning at the Mississippi state line – a meandering line following U.S. Highway 90 eastwardly to its junction with State Highway 188; State Highway 188 eastwardly to its junction with State Highway 193; State Highway 193 northwardly to its junction with State Highway 163 northwardly to its intersection with Interstate Highway 10 (except the Theodore Industrial Canal); Interstate Highway 10 eastbound lane [except that portion of Interstate Highway 10 which lies north of state Highway 90 (Battleship Parkway) in which case the line follows the Parkway] to the Interstate Highway 10 intersection with U.S. Highway 98; U.S. Highway 98 southwardly and eastwardly to its intersection with State Highway 59; State Highway 59

southwardly to its intersection with Baldwin County Highway 20; Baldwin County Highway 20 eastwardly to its intersection with Baldwin County Highway 95; Baldwin Highway 95 northwardly to its intersection with U.S. Highway 98; U.S. Highway 98 eastwardly to its intersection with the western shore of Perdido Bay northwardly to the intersection of the Florida state line and the mouth of the Perdido River.

SHRIMP

All licenses expire September 30 of each year.

Commercial License

Commercial Shrimp Boats

- Under 30' \$51.00
- 30'- 45' \$76.00
- Over 45' \$101.00

(Nonresidents pay the same fee as that charged Alabama residents in the applicant's state of residence, except for the reciprocal state of Mississippi)

Commercial Shrimp Boat Licenses are only available at a MRD office or by mail.

Recreational License

- Boat License \$16.00
- If using a cast net from a boat to catch shrimp a boat license and recreational fishing license are required.

(Nonresidents pay the same fee as that charged Alabama residents in the applicant's state of residence, except for the reciprocal state of Mississippi.)

Commercial Season

Set by regulation/prohibited in permanently closed areas and designated exclusive bait areas.

Recreational Season

Prohibited in areas closed to commercial shrimping and permanently closed areas. Shrimping is allowed throughout the year in designated exclusive bait areas from 4:00 a.m. until 10:00 p.m.

Commercial Gear Limitation

There are no restrictions on mesh size. In inside waters (bay, sounds, etc.), a trawl or trawls used together cannot exceed 50' as measured along the main top line. No more than two trawls may be used at the same time (not including a try

trawl, which cannot exceed ten feet (10') on the main top line). No restrictions on trawl size offshore (Gulf of Mexico) - other commercial specifications apply. Trawl wings shall be cut and tied to the wing line only on points, and it shall be illegal to use a trawl or trawls on which the length of the top leg line exceeds the length of the bottom leg line (the length of the leg line being defined as the distance from the rear of the trawl door to the beginning of the wing). Webbing or netting shall not be hung, tied, or otherwise connected between the rear of the trawl board or door and the adjacent wing line or between the top leg line and bottom leg line of any trawl so as to extend the width of any trawl or trawls over the legal width (50').

Recreational Gear Limitations

One trawl, size not to exceed sixteen feet (16') as measured along the main top line. There are no restrictions on mesh size.

There are no restrictions on cast nets.

Commercial Legal Size

Shrimp smaller in size than 68 count (68 shrimp or less per pound) are not to be taken in Alabama waters.

Recreational Legal Size

No restrictions in areas open to commercial shrimping and designated exclusive bait areas.

Commercial Pounds Allowed

No limit.

Recreational Pounds Allowed

In areas open to commercial shrimping, five (5) gallons per person per day. In designated exclusive bait areas, one (1) gallon per boat per day.

LIVE BAIT

All licenses expire September 30 of each year.

License

- Sell live shrimp for bait and operate one boat and one truck \$101.00
- Sell live shrimp for bait and operate two boats and two trucks \$201.00

(Limit – two boats and two trucks per dealer)

Non-resident

Non-residents transporting and/or selling live or dead saltwater bait shall pay a license fee equal to that charged to an Alabama resident to conduct the same activity in the state of residence of the applicant and in no event less than double that of a citizen of the state of Alabama.

Live bait boats must have Alabama registration (no out of state catcher/facility boats)

Place of Business Shore Facility

A permanently erected building from which fishing bait and fishing supplies and tackle are routinely sold to the public; or

Vessel Place of Business Excluding Shrimp

A vessel that sells live or dead saltwater bait (excluding shrimp) to the public. Such vessel shall meet the requirements for a boat facility, shall provide a physical address where vessel will be docked or stored, shall not possess or attempt to possess or attempt to use a trawl, and shall make vessel immediately available for inspection. Such vessel shall have the words "Live Bait – No Shrimp" in letters at least six (6) inches high on both sides of the vessel; or

Vessel Place of Business Including Shrimp

A vessel that sells live or dead saltwater bait (including shrimp) from a designated location to the public. Marine Resources Division shall be notified of the GPS position of the designated location ten (10) working days prior to utilizing or moving such location. The vessel shall meet all the requirements of a shore facility and a boat facility, shall provide a physical address where vessel will be docked or stored, shall not possess or attempt to possess or attempt to use a trawl,

shall make a vessel immediately available for inspection. Such vessel shall have the words "Live Bait – For Sale" in letters at least six (6) inches high on both sides of the vessel.

Season

No closed season, but areas may be closed by regulation. Prohibited in permanently closed areas. Designated exclusive bait areas are open to live bait dealers year around from 4:00 a.m. until 10:00 p.m.

Gear

One trawl per boat. Trawl shall not exceed fifty feet (50') as measured across main top line except when in an area temporarily closed to commercial shrimping or in a designated live bait area the trawl shall not exceed sixteen feet (16'). No mesh restrictions. Boats shall display the words "LIVE BAIT" in letters no smaller than six inches (6") high on each side of the boat and shall have a tank with a spray system operated by a pump or commercial fish aerator or a live well with forced water exchange. Trucks must have a wooden or fabricated transport tank with water recirculation or commercial fish aerator and shall display the words "LIVE BAIT" no smaller than six inches (6") high on each side of the truck. Boats and Trucks licensed under a Vessel Place of Business Excluding Shrimp shall not possess or transport live or dead shrimp. These boats and trucks shall meet the same requirements as listed above except the words in six (6) inch high letters on each side of the boat or truck shall be "Live Bait – No Shrimp"

Bull minnow traps in possession onboard a boat on the waters of the state of Alabama or in use by a licensed live bait dealer shall be marked with the Alabama boat registration number.

Legal Size

No restrictions.

Pounds Allowed

Possession of no more than two standard shrimp baskets of shrimp (live or dead) per boat or truck. Possession of no more than four standard shrimp baskets of shrimp (live or dead) per place of business.

Restrictions

Drags shall not exceed 20 consecutive minutes before retrieving trawl and sorting boat shrimp into the live tank. Shrimp can be sold alive or dead. Dead shrimp must have heads attached and be packaged and sold in lots no greater than five pounds.

SHELLFISH - OYSTERS

License Requirements

All licenses expire September 30 of each year.

Persons are allowed to take up to 100 oysters for personal consumption without a Catcher's License.

- Commercial Oyster Catcher \$26.00 (Required by all persons, must be in possession, taking oysters for commercial purposes.)
- Oyster Dredge \$26.00
 (Required in addition to a Commercial Oyster Catcher's License before an oyster dredge can be used.)

Seasons

The Alabama Department of Conservation and Natural Resources (ADCNR) and the Alabama Department of Public Health (ADPH) are authorized to open and close public areas for commercial and recreational harvest from October 1 through April 30 of each year. Private leases may be closed at any time by the ADPH for public health reasons. Taking oysters from a closed area for any reason is a misdemeanor. Taking oysters from open areas before or after time as set by regulation is prohibited. Transporting oysters at night through closed areas is prohibited.

Gear

Oysters may be taken from public and private reefs and water bottoms by hand, oyster tongs or oyster dredge. Dredges may only be used on private leases or in designated public reef areas and must be inspected and permitted by MRD.

Oyster dredges must:

- not exceed 125 pounds,
- have self-dumping baskets
- have no more than 16 teeth
- no more than 3 inches between teeth

 have a rope no shorter than 15 feet with a minimum 6 inch buoy attached with the permit holders number affixed

No more than one dredge may be possessed onboard at one time.

Size Limits

Oysters taken for either commercial or personal consumption must be at least three inches (3") in length (5% undersize tolerance). Oysters must be culled on the reef where they are taken.

Possession Limits

Unlawful to take or have in possession more than the number of sacks of oysters per boat per day as set by regulation.

Leases

Persons, firms, or corporations desiring to lease oyster bottoms shall make application in writing to the Commissioner of Conservation and Natural Resources accompanied by such fee as may be prescribed. It is the duty of each lessee to have established an accurate survey by a registered surveyor of the bottoms, beds, or reefs under his control; each corner shall be clearly marked and defined with the lessee's name clearly attached. Intermediate markers shall be placed no more than 600 feet apart and plat (including GPS coordinates of the corners) of the area filed with the MRD together with a list of any persons using said lease area (list must be updated every 30 days). The Director of MRD may require the leases to be resurveyed every 5 years.

Restrictions

It is unlawful to drag any seines over the public reefs or private oyster grounds. Oysters taken commercially must be sacked (not more than ½ Alabama barrel per sack) and each sack tagged before landing. Tags may be purchased for \$0.35/each at MRD Oyster Management Stations. Oystermen must check out at an Oyster Management Station before oystering on Public Bottoms and check back in to the same Oyster Management Station. Commercially harvested oyster must be taken to a designated and certified dealer. No oysters shall be culled or sacked on board a boat in waters closed to the harvesting of oysters. No oysters taken from a

public reef shall be culled upon a private reef. It shall be unlawful to possess oysters taken from a private lease and oysters taken from a public reef on board a boat at the same time. Recreational and commercially harvested oysters may not be possessed onboard a vessel in the same trip. It is illegal to possess empty oyster sacks with tags attached.

SHELLFISH - CRABS

All licenses expire September 30 of each year.

Licenses

- Commercial \$51.00
- Recreational Saltwater Fishing License Required (five traps maximum)

Nonresidents pay the same fee as that charged Alabama residents to conduct the same activity in the applicant's state of residence, or not less than twice the amount of resident location.

Restrictions

No person, firm, or corporation shall take, catch, sell, transport, or possess blue crabs that measure less than five inches (5") carapace width as measured from the tip of one lateral spine to the tip of the opposite lateral spine. Provided, however, this limitation does not apply to soft-shelled crabs or to pre-molt crabs if the pre-molt crabs are taken solely for the purposes of shedding and held in compliance with applicable laws and regulations. Exempted pre-molt crabs shall exhibit, at a minimum, a pink or red line on the back paddle fin, which is recognized by the crab industry as a preliminary pre-molt stage.

Soft-shell or pre-molt crabs must be held in a separate container, marked "peelers" or "busters," from those crabs of legal size while in the possession of fishermen.

Pre-molt crabs in the possession of, or held by, a dealer for sale or processing as soft-shell crabs are exempted from the minimum prescribed size limit, if identified as premolt crabs and held in separate containers marked "peelers" or "busters."

Crabs in a workbox shall not be subject to the minimum prescribed size limit while aboard the

vessel. Commercial crab fishermen shall be allowed to have in possession aboard the vessel two workboxes. Crab boxes which are sealed or covered, other than by a grader, shall not be considered a workbox.

Commercial crab fishermen shall tag or mark any containers of Alabama crabs in possession, or that are sold, in a manner which will ensure that such commercial crab fisherman can be identified as the person who harvested the crabs. Such identification required shall be the full name of the crab fisherman and the number issued to the commercial crab fisherman by the MRD and the date on which the crabs were harvested. All containers of Alabama crabs in the possession of a dealer shall be tagged, marked, or otherwise identified in this manner. The identification number shall be assigned by the MRD when the fisherman purchases his or her commercial crab "catcher's" license. For subsequent years, the same identification number shall be assigned to the same commercial crab fisherman.

Crabs taken by a licensed live bait dealer for sale as bait shall not be subject to the minimum prescribed size limit.

Crabs taken for bait by licensed recreational shrimp boats shall not be subject to the minimum prescribed size limit, but such boats are limited to no more than the number of crabs held by a one (1) gallon container per boat per day.

Crabs taken by licensed commercial or recreational shrimp boats in waters open to commercial shrimping area limited to no more than one five-gallon container of legal size crabs in possession per boat unless the operator possesses a valid commercial "crab catcher's" license.

Persons, firms, or corporations may import crabs for commercial purposes from a licensed dealer or fisherman residing outside the state of Alabama, provided such crabs were taken and shipped pursuant to the state's laws and regulations. Containers of crabs shall be marked, tagged, or otherwise identified as required by the laws and regulations in that state.

A bill of sale or other proof of purchase showing the nonresident dealer's or fisherman's name and address, pounds or numbers of containers purchased, and date of purchase shall be maintained at the place of business for a period of one year and shall be available for inspection and presented without delay upon request by a conservation enforcement officer or other authorized agent.

Persons who have caught crabs from the waters of another state may import those crabs into the state of Alabama for commercial purposes, provided said crabs were legally taken, licensed, and transported pursuant to that state's laws and regulations. Containers of crabs shall be marked or tagged with the fisherman's name, commercial crab fisherman's license number issued by the state, and the date of harvest.

Traps used to take crabs or other seafood shall not exceed twenty-seven (27) cubic feet in volume.

Each commercial crab trap shall be marked with at least one (1) buoy no smaller than six inches (6") in diameter. At least one-half (1/2) of the buoy shall be white; each buoy shall be marked with the fisherman's identification number (assigned by the Marine Resources Division and remains the same for subsequent years) that is visible above the water line. Buoys shall be attached to the traps by the use of weighted line to prevent the line from floating. Plastic bottles are prohibited for use as a commercial crab trap buoy. Owners trap identification number must be painted or affixed to each side of the vessel used to harvest crabs in block type a minimum of 3 inches in height and contrasting with the background.

Plastic bottles are prohibited for use as a commercial crab trap buoy.

It shall be unlawful to set or place in the waters of this state any commercial crab trap, which does not have attached a float marked with the identification number of the owner of the trap. Such number shall be at least one inch (1") in height, colored to be a definite contrast with the color of the float, of block character, and readable from left to right.

It shall be unlawful to remove crab traps from the water or remove crabs from crab traps during the hours from sunset to one (1) hour before sunrise the following day.

It shall be unlawful to set or place any commercial or recreational trap used for the taking of crabs or other seafood in the access canals of Heron Bay (west of and adjacent to State Highway 193) or within three hundred feet (300') of any navigational channel marked by a lawfully established system of waterway markers or any public boat launching ramp, Heron Bay Cutoff, or the mouth of the West Fowl River, Weeks Bay, Fish River, Magnolia River, any man-made canal, or in any manner so as to prevent ingress or egress to or from any pier, wharf, dock, marina, or boat launching ramp.

It shall be unlawful to set or place any commercial trap used for the taking of crabs or other seafood in Mobile River, Dog River, Theodore Industrial Canal, Fowl River, the northwest arm of Heron Bay, Heron Bayou (off northwest arm of Heron Bay), Bill's Bayou (in Heron Bay), Bayou Coden, Bayou La Batre, or their tributaries, in Mobile County, or Blakely River North of the charted position of Blakely River Marker 18 then northwesterly to the southern tip of Big Island (30-38.305'N, 087-55.503'W), Magnolia River, Bon Secour River north of Channel Markers 7 and 8. Wolf Creek. Sandy Creek, Mifflin Creek, Hammock Creek, Roberts Bayou, Soldier Creek, Palmetto Creek, Old River (between Ono Island and Perdido Key), or their tributaries, in Baldwin County, or in any man-made canal [including but not limited to the following on Dauphin Island: Quivera Bay, Polaris Lagoon, Port Royal Lagoon, Lafitte Bay, Indian Bay, Indian Canal, Buchanan Bay, Columbia Bay, Colony Cove, Spanish Bay, Barcelona Bay, Confederate Bay, Salt Creek (Heron Bayou), Government Cut, and Billy Goat Hole].

It shall be unlawful to set or place any recreational trap used for the taking of crabs or other seafood in any area named in the above paragraph of this regulation, unless such trap shall be physically attached by a line to a pier, dock, piling, bulkhead, boathouse, or other structure, on or attached to the shore. Such line shall allow the crab trap to be placed no farther than a distance of ten feet (10') from the pier, dock, boathouse, or shoreline. No more than five (5) traps shall be allowed per property.

Recreational crab traps shall be marked with an orange floating, visible buoy not less than six inches (6") in diameter or width. The buoy shall have a legible letter "**R**" at least two inches (2") high, permanently affixed to it.

Crab traps which are no longer serviceable or in use shall be removed from the water by the owner thereof. No person shall intentionally damage or destroy crab traps or the floats or lines attached thereto.

Any unidentified, improperly marked, or illegally placed crab trap shall be considered a nuisance and may be confiscated by a conservation enforcement officer or other authorized agent of the ADCNR.

Any person, firm, or corporation taking, catching, selling, transporting, or possessing crabs shall have in their possession a valid license, if applicable, for such activity.

Such license shall be immediately available for inspection, upon request, by a conservation enforcement officer or other authorized agent.

FINFISH

Saltwater Rod and Reel License

Annual licenses expire August 31 each year.

Required by any person who is 16 years of age or older, but has not yet reached the age of 65, who takes, catches, kills, possess or attempts to take catch, kill, or posses by the use of rod & reel, artificial bait, lure, fly, gig, cast net, bow, crab trap or spear.

Resident - \$21.95 - Annual

• 7-day trip - \$9.35

Nonresident – 7 Day

- Florida \$30.00
- All other states \$26.10

Nonresident – Annual

- Louisiana \$90.00
- Florida \$47.00
- All other states \$47.00

Pier License

• Piers located in inside waters of the state - \$1.001.00

(Residents may fish without an additional license but must have Saltwater Angler Registry.)

Saltwater Pier License (license for individual) Resident - \$6.00 Non-resident - \$11.00 (Valid only on public piers)

Saltwater Angler Registration

Any Alabama resident 16 years of age or older fishing in, attempting to fish in or possessing fish taken from those waters under the Marine Resources Jurisdiction shall be required to register.

It is included in an annual saltwater, 7 day trip and pier fishing license.

Required for residents over the age of 64, lifetime saltwater license holders and persons that utilize a pier that purchases the \$1001.00 pier license.

The registration is at NO COST.

Commercial Party Boat – Certified

All licenses expire September 30 of each year.

- Up to 6 people \$201.00
- 7-25 people \$301.00
- Over 25 people \$501.00

(Persons onboard may fish without an additional license.)

Commercial Hook and Line License

All licenses expire September 30 of each year.

- Resident \$101.00
- Nonresident \$201.00

It is unlawful to possess in Alabama any species of saltwater fish or seafood product taken in Federal waters or the waters of another state unlawfully in violation of any applicable Federal or other state creel, possession, or size limit.

It is unlawful to sell speckled trout, red drum, striped bass (caught under the MRD jurisdiction) and tarpon caught in state waters. No allowance for undersize fish.

All commercial fishing operations, as well as recreational netting operations, and all gear used in any of such operations, in state jurisdictional waters south of Interstate 10 eastbound lane [except that portion of Interstate 10 which lies north of State Highway 90 (Battleship Parkway) in which case the line follows the Parkway] shall be subject to those laws, rules, and regulations of the ADCNR/MRD.

No hook and line device may contain more than five (5) hooks when used in Alabama waters under the jurisdiction of the MRD except from January 1 through April 30, when trotlines may be used to take legal species other than saltwater game fish east of Mobile Ship Channel and north of the line from MS#78 to Blakely R. Ch. #2 and due east to the shoreline. These trotlines cannot exceed 300' and 50 hooks.

Commercial fishermen landing Gulf Reef Fish shall have, in their possession, an Alabama Commercial Hook and Line License and must adhere to all provisions for landing, offloading, transporting and reporting of Gulf Reef Fish under 50 CFR Part 622

Any vessel or individual that is required to have a federal permit to harvest or retain a marine aquatic species must possess such permit to land that species in Alabama.

All species shall be maintained with heads and fins intact through landing. Sharks, swordfish

and tunas may be landed in the form permitted by federal fisheries regulations.

Closed Season and Creel/Possession Limit on King Mackerel and Reef Fish for Commercial Purposes

During such period of time that the Federal waters (adjoining Alabama waters) are closed to the commercial harvest of king mackerel or reef fish, it shall be unlawful to take, harvest, or possess, for commercial purposes, king mackerel or reef fish from the waters of the state of Alabama.

Season on Sharks for Commercial Purposes

During such period of time that the Federal waters adjacent to Alabama waters are open to commercial harvest of small coastal sharks (SCS) or large coastal sharks (LCS) as defined by Federal law or regulation, the Alabama waters of Mobile Bay, Bon Secour Bay, Mississippi Sound, and the Gulf of Mexico south of the Gulf Intracoastal Waterway and west of Little Lagoon Pass (87°44'24"W longitude) shall be open to the harvest of such sharks for commercial purposes from 12:01 a.m. each Monday through 11:59 p.m. each Friday weekends), except for commercial harvesting of sharks shall be prohibited from 12:01 a.m. through 11:59 p.m. on each of the following holidays: Memorial Day, Independence Day, and Labor Day. When Federal waters adjacent to Alabama are closed to the commercial harvest of either shark management unit (SCS or LCS), it shall be unlawful to take, harvest, or possess, or attempt to take, harvest, or possess, for commercial purposes, sharks of such closed management unit from the waters of the state of Alabama.

Closed Season and Zero Possession Limit on Certain Species for Commercial Purposes

No person shall take, possess, or attempt to take or possess from the waters of the state of Alabama, for commercial purposes, any of the following species: Atlantic Angel Shark, Bigeye Thresher Shark, Dusky Shark, Longfin Mako Shark, Sand Tiger Shark, Basking Shark, Whale Shark, White Shark, Smalltail Shark, Bigeye Sand Tiger Shark, Bigeye Six Gill Shark, Bignose Shark, Caribbean Reef Shark,

Caribbean Sharpnose Shark, Galapogos Shark, Narrow Tooth Shark, Night Shark, Seven Gill Shark, Six Gill Shark, Smalltooth Sawfish, Largetooth, Sandbar (unless fisherman possess a NOAA Fisheries sandbar research permit), Sawfish, Atlantic Manta Ray, Spotted Eagle Ray, Goliath Grouper (Jewfish), Nassau Grouper

By-catch Provisions on Sharks for Commercial Purposes

Regardless of the open or closed status of Federal and Alabama waters regarding the directed harvest of sharks, gill net fishermen targeting other fish shall be allowed to keep, for commercial purposes, an incidental bycatch of dressed weight of sharks (carcasses and fins) – except those species listed above – totaling no more than ten percent (10%) by weight of other fish taken.

SALTWATER NETS

All licenses expire September 30 of each year.

Purse Seine Licenses

- Resident \$1,501.00
- Nonresident \$3.001.00

Permits

Permits expire September 30 of each year. Recreational nets shall not exceed 300' in length; commercial nets shall not exceed 2,400' in length (main top line).

Resident

- Recreational \$51.00 + must have purchased a license prior to June 1, 2008 and must purchase the license each successive year.
- Commercial \$301.00 + additional \$501.00 for roe mullet and Spanish mackerel permit.
 Fisherman must have purchased a license prior to June 1, 2008 and must purchase the license each successive year.
- If a commercial or recreational gill net license holder fails to purchase a license in a license year they are ineligible to continue to purchase that license.

Nonresident

- Recreational pays the same fee as that charged an Alabama resident to conduct the same activity in applicant's state of residence provided nonresidents pay no less than twice the cost for license that Alabama residents pay. Must have license from previous year to purchase current year license.
- Commercial. Not available after June 1, 2008.

Permits for commercial net and seine permits shall only be issued to persons who purchased such licenses in two of five years from 1989 through 1993 and who have proof of 50% of their gross income from fishing or persons who purchased such a license in all five years and have filed annual income tax returns in all years. All nets and seines must be licensed except seines used for taking bait. Bait seines shall not exceed twenty-five feet (25') in length or four feet (4') in depth. A license made out to an individual is not transferable; licensee must be present when net is in use. A seafood dealer's license is also required if fish are sold to other than an Alabama seafood dealer. A saltwater fishing license is required for cast nets when used recreationally by Alabama residents.

Restrictions

It shall be unlawful to use purse seines for the taking or attempting to take fishes of other than those of the families Clupeidae (menhaden and herrings) and Engraulidae (anchovies). starting date for the commercial menhaden season in the territorial waters of Alabama shall be the third Monday in April, and the closing date shall be November 1 of each year (both dates inclusive). The taking of menhaden by purse seine shall be permitted only in those waters of Mississippi Sound and the Gulf of Mexico as described: "Mississippi Sound and the Gulf of Mexico west of a line extending from the southernmost tip of Point aux Pines to Bayou La Batre Channel Marker 17, then to the southernmost point of the Isle aux Herbes (Coffee Island), thence eastward to easternmost point of Marsh Island, then southward to Gulf Intracoastal Waterway Range Beacon "C," thence southward into the Gulf of Mexico for a distance of three (3) miles, except those waters lying within a radius of one (1) mile from the western point of Dauphin Island."

Gill nets must be marked every 100' with a color-contrasting float and every 300' with the fisherman's permit number. Recreational nets must be marked with the licensee's name and license number. The allowable depth commercial gill nets, trammel nets, and other entangling nets may vary by area. The minimum mesh size in the inside waters is $1\frac{1}{2}$ " (knot to knot).

Except as otherwise noted, gill nets, trammel nets, and other entangling nets used to catch any fish in Gulf waters in Alabama's territorial jurisdiction must have a minimum mesh size of 1^{1/2}" bar (knot to knot). A minimum mesh size of 2" bar is required for such nets used to take mullet in the Gulf & during the period from October 24 thru December 31 of each year for all Alabama coastal waters under the jurisdiction of the MRD, and only strike nets may be used in certain waters of Bon Secour Bay during this period. Any person using a 2" or larger bar mesh during the period October 24 through December 31 of each year must have a roe mullet permit. The minimum mesh for nets used in these excepted areas shall be generally the same as previously described by season for other coastal waters.

The use of purse seines to catch mullet is prohibited. Commercial and recreational gill net fishermen may use only one net at any time; however, commercial fishermen may possess more than one such net. Gill nets, trammel nets, seines, purse seines, and other entangling nets are prohibited in any marked navigational channel, Theodore Industrial Canal, Little Lagoon Pass, or any man-made canal; within 300' of any man-made canal or the mouth of any river, stream, bayou, or creek; and within 300' of any pier, marina, dock, boat launching ramp, or certain "relic" piers. Recreational gill nets may not be used beyond 300' of the shoreline. It is unlawful to use any seine or net in any manner so as to block ingress or egress from any of the aforementioned structures. It is illegal to use recreational gill nets in Gulf waters and Pelican Bay.

It shall be unlawful to use or possess a gill net, trammel net or other entangling net or seine in the Gulf of Mexico, including Pelican Bay, from March 15 through the day after Labor Day each year from 12:00 noon each Friday through 7:00 p.m. each Sunday.

Year round, gill nets, trammel nets, seines, haul seines, and other entangling nets are prohibited in Gulf waters within 1/4 mile of shore, except (and subject to other provisions) waters east of longitude 87°47.826'(Old Little Lagoon Pass) which will be open from 6:00 p.m. to 6:00 a.m. Monday through Thursday, 12:00 midnight. to 12:00 noon on Friday and from 7:00 pm. to from March 15 through May 12:00 midnight on Sunday 15. From October 2 through December 31, the waters east of Old Little Lagoon Pass to the Florida line are open 24 hours a day. From the day after Labor Day through March 14, Gulf waters within 1/4 mile of shore will be open to netting west of Old Little Lagoon Pass in Mobile and Baldwin Counties, , except from March 15 through Labor Day in waters west of Old Little Lagoon Pass. in Mobile and Baldwin Counties, waters shall be open from 6:00 p.m. to 6:00 a.m. Monday through Thursday, 12:00 midnight to 12:00 noon on Friday and from 7:00 pm. to 12:00 midnight on Sunday. West of Old Little Lagoon Pass to the last house on Dauphin Island (located at Longitude 88° 11.500'W). From March 15 through Labor Day, waters west of longitude 88°11.500' are open from 7:00 pm. Sunday to 12:00 noon Friday. From May 15 to October 2, all waters in the Gulf of Mexico east of Old Little Lagoon Pass to the Florida line are closed to gill nets, trammel nets, seines, haul seines, and other entangling nets. From January 1 through the day after Labor Day of each year, entangling nets are prohibited in certain waters in and around Dauphin Island.

It is illegal to remove the roe or otherwise process roe mullet aboard any boat or vessel in Alabama. All nets must be constantly attended by the licensee, and no dead fish or other dead seafood may be discarded within three (3) miles of Gulf beaches, 500' of any shoreline, or into any river, stream, bayou, or creek.

It is illegal to use or possess a gill net, trammel, or other entangling net that do not have a two inch (2") cork every five feet (5') or a six inch (6") buoy every fifty feet (50') on the top line.

SEAFOOD DEALER LICENSE

All licenses expire September 30 of each year.

Required of any person, firm, or corporation selling, brokering, trading, bartering, processing any fresh or frozen seafood. To seafood dealer license. obtain a tax identification, proof of business license, and appropriate health permit are required (if applicable). License required for each place of business ("place of business" means a permanent structure on land or a vehicle from which seafood is sold or purchased if owner/operator does not have a licensed permanent structure.)

- Resident seafood dealer \$201.00
- Nonresident seafood dealer \$401.00 or the same fee that is charged an Alabama resident in their state if Alabama residents are charged more than \$401.00

SEAFOOD DEALER VEHICLE LICENSE

Only holders of a valid Alabama seafood dealer license may purchase a seafood dealer vehicle license.

• Resident and nonresident - \$101.00 per vehicle

SEAFOOD REPORTING AND LANDING REGULATION

Alabama Code requires that each and every person, firm, or corporation holding a seafood dealer's license issued by the Commissioner of Conservation and Natural Resources or his or her authorized agent shall under oath make a monthly report to the MRD Director, on blanks provided for that purpose.

All saltwater finfish commercially harvested in the state of Alabama, except those lawfully taken by purse seine, shall be landed in this state and reported through a properly licensed Alabama seafood dealer. Persons who are transporting commercially harvested saltwater finfish out of the state of Alabama must have in their possession proof that said finfish were first landed and reported to a licensed Alabama seafood dealer.

Commercially harvested living marine products other than saltwater finfish taken from Alabama waters including, but not limited to oysters, crabs, shrimp, other marine invertebrates and live rock may be landed outside the state of Alabama provided the dealer to which products are sold provides to the MRD Director at monthly intervals the fisherman's name; license or permit number; species purchased; volume and price paid for the product; date and area of harvest; trip and fishing time; proper vessel identification; type, quality, and size of gear used; applicable mesh size of gear used; and date of purchase - provided that if the dealer outside the state of Alabama to which produce was sold fails to report as required, it will be the responsibility of the fisherman who sold the product to provide to the MRD Director at monthly intervals the above required information.

All motor vehicles, trailers, or semi-trailers transporting aquatic products for commercial purposes are required to exhibit the inscription "**FISH**" on the rear of the vehicle. The inscription shall read from left to right, be attached or painted on the vehicle in block Arabic letters of good proportion in contrasting color, and be at least six inches (6") in height.

Commercial Size and Possession Limits

SPECIES	DAILY BAG	POSSESSION	MINIMUM LENGTH IN INCHES	MAXIMUM LENGTH IN INCHES
Red Snapper ^{1,5}			13 TL	
Cobia		2	33 FL	
Gag Grouper 1,5			22 TL	
Black Grouper 1,5			22 TL	
Red grouper 1,5			18 TL	
Yellowfin Grouper ^{1,5}			20 TL	
Scamp 1,5			16 TL	
Florida Pompano		3	12 TL	
Vermilion Snapper ⁵			10 TL	
Lane Snapper ⁵			8 TL	
Gray Snapper ⁵			12 TL	
Tripletail		3	18 TL	
King Mackerel 5			24 TL	
Greater Amberjack ⁵			36 FL	
Sheepshead			12 FL	
Mullet ²		25/ person or vessel		
Flounder			12 TL	
Gray Triggerfish ⁵ All Sharks ^{3,4,5}			12 TL	
All Sharks 3,4,5			No size limit	
Lesser Amberjack ⁵			14 FL	22 FL
Banded Rudderfish ⁵			14 FL	22 FL
Yellowfin Tuna			27 CFL	
Bigeye Tuna			27 CFL	

¹Commercial vessels which hold a valid Federal red snapper license and/or a Federal reef fish commercial vessel permit may land in Alabama up to their (IFQ) Individual Fishing Quota issued to them by NOAA. They are required to follow all pertinent Federal regulations.

Shark - Atlantic Angel, Longfin Mako, Small Tail, Bigeye Thresher, Bignose, Sevengill, White, Dusky, Sixgill, Nurse, Sand Tiger, Whale, Bigeye Sand Tiger, Caribbean Reef, Caribbean Sharpnose, Galapogos, Narrowtooth, Night & Basking, Sandbar (unless fisherman holds a NOAA Fisheries Sandbar shark research permit), Sawfish - largetooth & smalltooth, Rays - Atlantic Manta & Spotted Eagle

Grouper - Goliath & Nassau

²October 24 through December 31 – taken by cast net or snagging.

³Recreational and commercial harvest of the following species are prohibited:

⁴ Illegal to use chumming or bloodbaiting within 300 feet of the shoreline or any pier in the waters under the jurisdiction of Marine Resources Division.

⁵ When adjoining federal waters are closed then state waters are closed to the taking of Gulf Reef Fish, King Mackerel & sharks.

Recreational Size and Possession Limits

SPECIES	DAILY BAG	POSSESSION	MINIMUM LENGTH IN INCHES	MAXIMUM LENGTH IN INCHES
Cobia	2	2	33 FL	
Spotted Seatrout	10	10	14 TL ¹	
Red Drum	3	3	16 TL ¹	26 TL ¹
Red Snapper	2 9	2 9	16 TL	
Gray Snapper	10,9	10,9	12 TL	
Vermilion Snapper	Note ^{2,9}	Note ^{2,9}	10 TL	
Lane Snapper	Note ^{2,9}	Note ^{2,9}	8 TL	
Spanish Mackerel	15	15		
King Mackerel	2 9	2 9	24 FL	
Greater Amberjack	1 9	1 9	30 FL	
Striped Bass	2 3	2^{3}	16 TL	
Gray Triggerfish	Note ^{2,9}	Note ^{2,9}	14 FL	
Gag Grouper	2/person in 4 grouper aggregate ⁹	2/person in 4 grouper aggregate ⁹	22 TL	
Black Grouper	4/person in 4 grouper aggregate ⁹	4/person in 4 grouper aggregate ⁹	22 TL	
Red Grouper	4/person in 4 grouper aggregate ⁹	4/person in 4 grouper aggregate ⁹	20 TL	
Yellowfin Grouper	4/person in 4 grouper aggregate ⁹	4/person in 4 grouper aggregate ⁹	20 TL	
Scamp	4/person in 4 grouper aggregate	4/person in 4 grouper aggregate ⁹	16 TL	
Tarpon	Tag required	Tag required	60 TL	
Florida Pompano	3	3	12 TL	
Mullet	Note ^{4,5,6}	Note ^{4,5,6}		
Atlantic Sharpnose & Bonnethead Sharks	1/person ^{7,9}	1/person ^{7,9}	None	
Other sharks	1/person ^{7,8,9}	1/person ^{7,8,9}	54 FL	
Tripletail	3	3	16 TL	
Flounder	10	10	12 TL	
Sheepshead	10	10^{10}	12 FL	
Lesser Amberjack	2,9	2,9	14 FL	22 FL
Banded Rudderfish	2,9	2, 9	14 FL	22 FL
Yellowfin Tuna	No limit	No limit	27 CFL	
Bigeye Tuna	No limit	No limit	27 CFL	

¹ redfish – no undersized fish allowed, one (1) may exceed the maximum size.

²There is a 20-fish aggregate bag limit for reef fish species for which there is no other bag limit (including banded rudderfish and lesser amberjack).

³When caught in areas designated as salt water.

⁴October 24 through December 31 – Possession limit on mullet caught by cast net or snagging is 25 fish per boat per day or 25 fish per person per day from shore.

Sharks - Atlantic Angel, Longfin Mako, Small Tail, Bigeye Thresher, Bignose, Sevengill, White, Dusky, Sixgill, Nurse, Sand Tiger, Basking, Bigeye Sixgill, Caribbean reef, Caribbean Sharpnose, Galapogos, Narrowtooth, Night and Whale

Sawfish - largetooth & smalltooth

Rays - Atlantic Manta & Spotted Eagle

Grouper - Goliath & Nassau

⁵Unlawful to possess onboard a boat more than 25 mullet while cast netting or snagging in waters close to the use of gill nets.

⁶October 24 through December 31 – Unlawful to take mullet by cast netting or snagging in Theodore Industrial Canal, Dog River, or the tributaries thereof.

⁷ Illegal to use chumming or bloodbaiting within 300 feet of the shoreline or any pier in the waters under the jurisdiction of Marine Resources Division.

⁸Recreational and commercial harvest of the following species are prohibited:

⁹ When adjoining federal waters are closed then state waters are closed to the taking of Gulf Reef Fish, King Mackerel & Sharks.

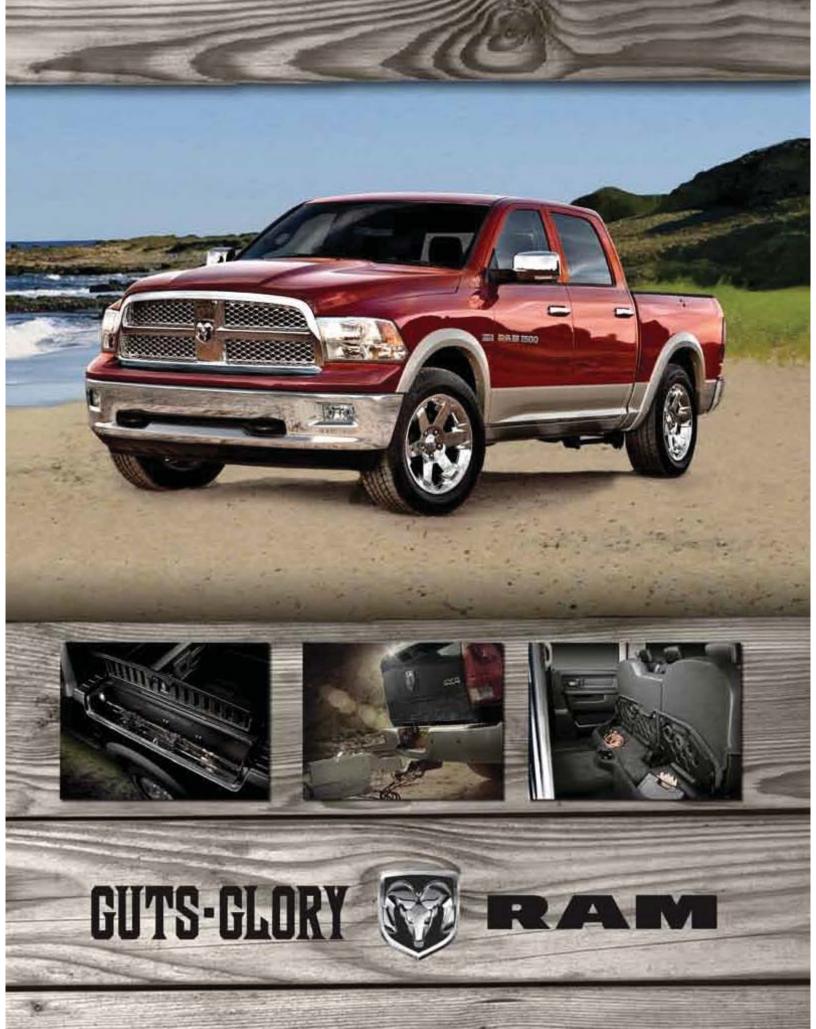
FISHING REGULATIONS



DRIVING ANY OTHER TRUCK IS JUST BOTTOM FISHING.

NEVER CAST WITHOUT PROPER EQUIPMENT

- 5.7L HEMI® V8 ENGINE WITH 390 HP AND 407 LB-FT OF TORQUE FOR EPA EST 20 HWY MPG¹
- 4-PIN AND 7-PIN TRAILER WIRE CONNECTORS TRAILER SWAY CONTROL PROVIDES PEACE OF MIND TO TOW UP TO 10,150 LB²
 - BACKED BY A 5-YEAR/100,000-MILE POWERTRAIN WARRANTY³
 - REAR UNDERSEAT STORAGE
- AVAILABLE CLASS-EXCLUSIVE RAMBOX® CARGO MANAGEMENT SYSTEM





Contact us

Go to MyFWC.com for up-to-date information on recreational saltwater fishing regulations, news and events as well as resources, publications and videos.

Visit the FWC's Fish and Wildlife Research Institute online at MyFWC.com/Research

For federal fishing regulations, please contact:

- Gulf of Mexico Fishery Management Council 888-833-1844 www.gulfcouncil.org
- South Atlantic Fishery
 Management Council
 866-SAFMC-10
 www.safmc.net
- National Marine Fisheries Service (NOAA Fisheries)
 727-824-5301 www.nmfs.noaa.gov



Buy your license online!

When you buy your license online, it's fast, convenient and saves time and travel.

You can obtain a license 24 hours a day at **License.MyFWC.com** and begin fishing immediately!

Licenses are also available toll-free at 1-888-FISHFLORIDA (1-888-347-4356). Processing fees apply to telephone and Internet sales.



2012 FWC Commission meeting dates and locations4
Saltwater fishing shows and events4
Last free fishing day of 20124
Message from Commission Chair Kathy Barco6
FWC regional offices6
Roundscale spearfish8
Grand slams and state records10
Recreational gear and spearing11
Basic saltwater fishing regulations12–13
Saltwater fishing license and exemptions14
Snapper identification guide16
Bay scallop season17
Marine life regulations18
New artificial reefs20
FWC conservation core concepts21
Gulf gag grouper and red snapper management22
FWC Division of Law Enforcement23
Lionfish control and gray triggerfish24



On the cover

Bay Scallops (Argopecten irradians)
Photographer: Chuck Simpson
www.BigBendFish.com

For additional information please contact:


Florida Fish and Wildlife Conservation Commission

MyFWC.com

Division of Marine Fisheries Management 2590 Executive Center Circle East Berkeley Building Tallahassee, Florida 32301 850.487.0554

Wildlife Alert Reward Program

Report fish and wildlife law violations by calling toll-free 1-888-404-FWCC (3922); on cell phones, dial *FWC or #FWC depending on service carrier; or click MyFWC.com/Contact. For more information, see page 23.



EVERYTHING FISHING

RODS | REELS | TACKLE BOXES & MORE



VALID 7/1/12-7/1/13

MORE EXCLUSIONS MAY APPLY.
VISIT SPORTSAUTHORITY.COM/EXCLUSIONS
OR SEE STORE FOR DETAILS.

No cash Value. No cash Dack. No rain checks. Coupon not valid on prior, online or S.A. Elite Sports Authority purchases gift cards, licenses or event tickets. Offer good on in-stock merchandise only. Must present coupon at time of purchase to redeem. Cannot be combined with any other offer, Cash Card, coupon or Employee or Friends & Family discount Coupon may not be reproduced. One coupon per customer per purchase. Excludes clearance items marked with 74 price endings; Power Play Deals; UGG; Titleist; Penn Reels Babolat, LifeFitness; firearms; and ammunition.



SPORTS AUTHORITY.

JOIN OUR NEW MEMBER PROGRAM



AND START SCORING YOUR REWARDS TODAY.

GET 5% BACK

on all in-store merchandise when you earn 100 points or more during a qualifying period. See store associate for more details.















Introduction

This publication is provided as a guide to Florida fishing laws and regulations. The Florida Administrative Code is the final authority on fishing laws. The Florida Fish and Wildlife Conservation Commission (FWC) strives to ensure information in this booklet is accurate, but assumes no liability for any errors that occur in this publication. Contact the FWC if you have any questions on issues not covered in this booklet. A continuously updated electronic version of this publication is available at MyFWC.com/Fishing/Saltwater/Regulations.

How your license fee helps

The money collected from saltwater fishing licenses is used to improve and restore fish habitat and for marine fisheries research, law enforcement and public education on marine resources.

An additional \$.50 fee will be charged for any license or permit not purchased directly from the county tax collector.

Obtain immediate license privileges, 24 hours a day, at License.MyFWC.com or by calling tollfree 888-FISH-FLORIDA (347-4356). Processing fees will apply to telephone and Internet sales.

2012 Commission meeting dates and locations

Subject to change regarding availability of appropriate facilities to hold the meeting.

- September 5-6, 2012 Tampa
- December 5-6, 2012 Apalachicola

For more information about Commission meeting dates, times, locations and agendas, visit our website at MyFWC.com and click on "About Commission Meetings" on the top of the page.

Shows and Events

Visit the FWC booth at these upcoming events to pick up your copy of the Recreational Saltwater Fishing Regulations and Fishing Lines: Angler's Guide to Florida's Marine Resources. For more information call 850-487-0554 or visit MyFWC.com/Fishing/Saltwater/Outreach-and-education.

Kids' Fishing Clinic

July 14th, 2012 Palm Coast, Florida

Kids' Fishing Clinic

November 3rd, 2012 Steinhatchee, Florida (tentative)

FL Sportsman Fishing & Boat Show

September 22nd-23rd, 2012 Tampa, Florida Floridasportsman.com/shows FL Sportsman Fishing & Boat Show

October 13th-14th, 2012 West Palm Beach, Florida Floridasportsman.com/shows

FWC Fish and Wildlife Research Institute St. Petersburg, Florida

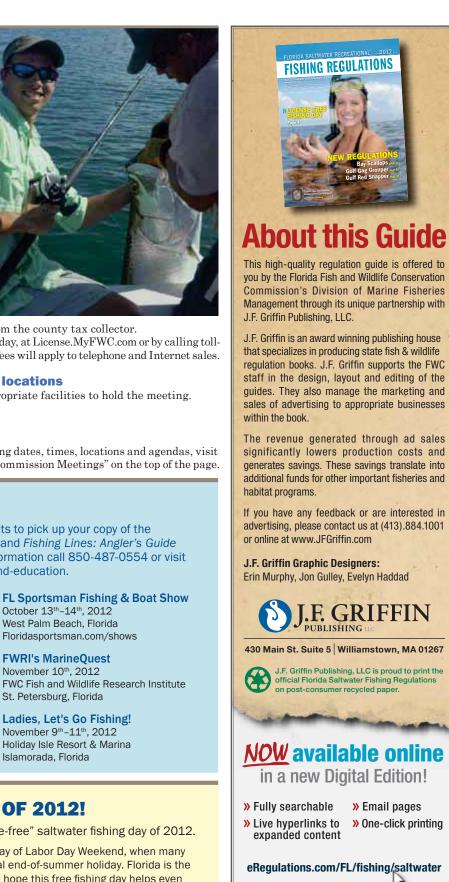
Ladies, Let's Go Fishing!

November 9th-11th, 2012 Holiday Isle Resort & Marina Islamorada, Florida

LAST FREE FISHING DAY OF 2012!

September 1st is the last remaining "license-free" saltwater fishing day of 2012.

This day was selected because it is the Saturday of Labor Day Weekend, when many people take time off to celebrate the traditional end-of-summer holiday. Florida is the saltwater fishing capital of the country, and we hope this free fishing day helps even more people find out why. The license-free fishing designation applies only to recreational saltwater fishing and all bag limits, size limits and seasonal restrictions apply. For more information on saltwater fishing in Florida, please visit MyFWC.com/Fishing.



Regulations



5156 International Drive Orlando, FL (407) 563-5200 11551 N.W. 12th Street Miami, FL (305) 341-4200 200 Gulf Stream Way Dania Beach, FL (954) 929-7710 81576 Overseas Hwy. Islamorada, FL (305) 664-4615 4301 Legendary Dr. Destin, FL (850) 269-6200 10040 Gulf Center Drive Ft. Myers, FL (239) 461-7800



Recreational fishing fun for everyone

Balancing the needs and wants of our saltwater fishermen with resource protection that will last well into the future is a constant challenge for the Florida Fish and Wildlife Conservation Commission. This may mean tough decisions such as limiting harvest in an effort to rebuild that species for future anglers. But these difficult decisions can lead to great rewards, and increased fishing opportunities as we have recently seen. Thanks to years of successful management strategies, the Commission was able to increase fishing opportunities for red drum and spotted seatrout in state waters.

Nearly two million saltwater anglers live and visit Florida's 2,276 miles of coastline. Increases to daily bag limits and the elimination of closed seasons not only allow for better fishing opportunities, they also provide economic opportunities. Recreational saltwater fishing in the state of Florida has an annual economic impact of \$5.7 billion. Bait and tackle shops, charter fishermen, hotels and restaurants are just a few of the businesses that benefit from the increased opportunities as more anglers flock to the Fishing Capital of the World.

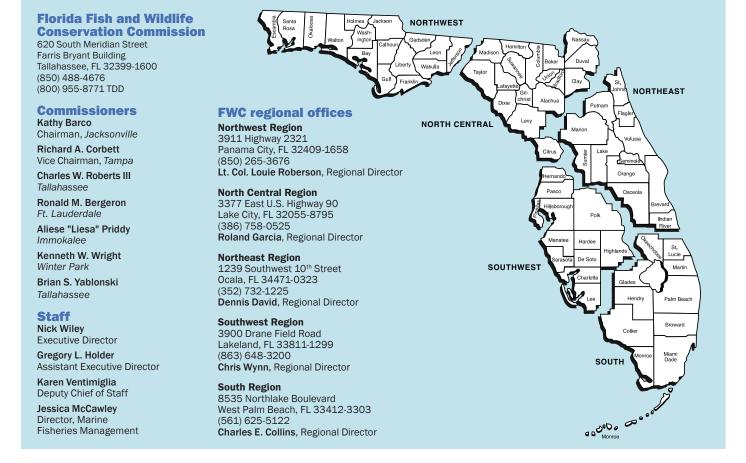
The state has been managing red drum and spotted seatrout since the late 1980s through conservation measures such as bag and size limits, harvest seasons and gear limitations. The effectiveness of these tools are reflected in the populations of red drum and spotted seatrout. In the span of 20 years, red drum numbers have not only met our goals, but have been consistently exceeding them in the northeast and northwest areas of the state, where the bag limit was increased from one to two fish. Spotted seatrout numbers are also meeting our goals and are doing exceptionally well in the northeast region of the state, where the daily bag limit was increased from five to six fish. Florida's healthy red drum and seatrout populations are great examples of how the right mix of management tools can result in increased fishing opportunities.

As government agencies impose strict regulations to reduce harvest pressure and rebuild stocks, recreational and commercial fishers may be forced to take cuts or even the temporary closure of a fishery. While such management decisions are difficult for both fishers and related industries, adherence to the regulations leads to healthier fisheries and increased future opportunities. Easing the regulations when science supports such a decision is what should be done. That's management success!

Kathy Barco

Chairman, Florida Fish and Wildlife Conservation Commission







THIS SEASON'S CATCH





YOUR NEXT HUNTING, FISHING AND CAMPING PURCHASE OF \$50 OR MORE






















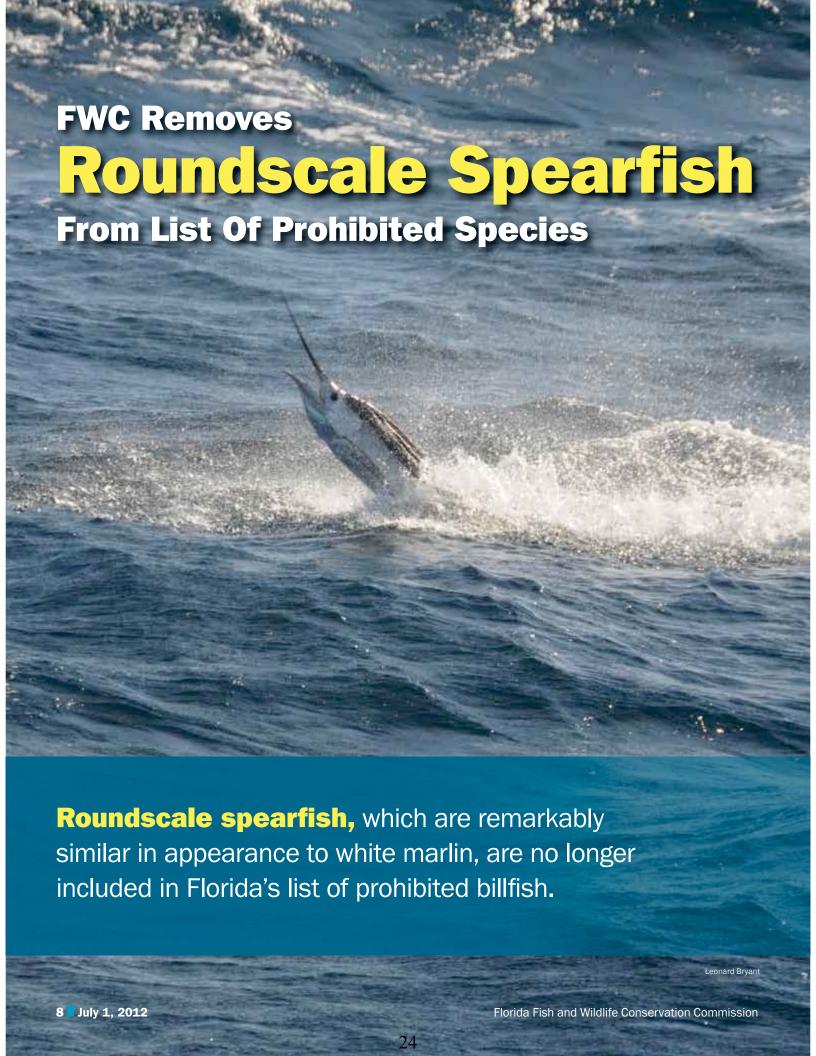








TO FIND A STORE NEAR YOU: 1.866.819.0038 DICKSSPORTINGGOODS.COM



mendments to Rule 68B-33 of the Florida Administrative Code which became effective on July 1, 2012, removed the harvest prohibition, established a 66 inch lower jaw fork length and included roundscale in the one fish per person harvest limit for non-prohibited billfish. In federal waters of the Atlantic, there is no bag limit or vessel limit on roundscale spearfish. In this region, the harvest season is closed when 250 fish have been harvested. Both white marlin and roundscale spearfish are included in the list of Highly Migratory Species (HMS). While billfish are primarily a catch and release fishery, harvesting any HMS species requires the possession of an HMS permit and all landings must be reported by telephone or via the web based federal reporting system. For further information, please visit www.hmspermits.gov.

While Florida has recognized roundscale as a separate species since 1999, it remained on the list of prohibited billfish due to its relative scarcity in Florida waters. Genetic testing has since revealed that the species is not nearly as rare as once thought. The testing also ended the scientific debate on whether or not roundscale is truly a separate and distinct species. Based on this genetic research, NOAA Fisheries — Highly Migratory Species Division (HMS) officially recognized the species in January 2011. This is important scientifically because it is now possible to monitor the stocks of both species more accurately. It will also resolve misidentification problems for recreational and tournament fishers. Genetic testing of tournament entries along the Atlantic coast during recent years revealed that approximately 19 percent of tournament winning white marlin were actually roundscale spearfish. Because Florida is on the southern edge of the normal range for this species, the misidentification problem has probably been much less significant in Florida.

So how do you tell them apart?

Short of an on-board genetics lab, the best way to differentiate the species is by measuring the distance from the front edge of the anal fin to the vent. While not visible in the comparison photograph below, on a roundscale this distance is about 5 to 6 inches as compared to about 2 inches for a white marlin. The mid-body scales of a roundscale are also more coarse in texture than those of a white marlin. Next time you catch a white marlin, have a close look — you just might have yourself a spearfish instead!



For additional information on billfish,

please visit MyFWC.com/Fishing/Saltwater/ Regulations/Highly-migratory-species.

Florida Wildlife Federation "FWF"



We welcome you!

Join FWF, a conservation organization dedicated for 75+ years to the health of Florida's fish and wildlife, its waters, native habitats, and sustainable outdoor recreation. We support scientifically based, professional management of natural resources and nature-based recreation, including hunting and fishing. Ecosystem restoration and recovery of depleted species are also primary objectives. We appreciate your support! Please join today!

Yes - I want to join Florida Wildlife Federation in promoting conservation of Florida's natural treasures and the enjoyment of our Great Outdoors! You will receive our publication Florida Fish and Wildlife News and periodic conservation updates by mail or email. Thank you.

□ Student	Please send completed form with check, money order, or credit card information to: Florida Wildlife Federation PO Box 6870
☐ Life Member\$500 ☐ Eagle Club Member\$1000	Tallahassee, FL 32314
■ Wildlife Legacy Club \$5000+	or
	Join or Donate online at: www.fwfonline.org
Enclosed is my payment for \$	
Please charge my payment to:	
☐ Visa ☐ MasterCa Cards #	ard American Express Exp. Date
Signature	<u> </u>
Name	
AddressState	Zip
EmailGtate	PhonePhone_
Please send me my FFWN by	Mail 🚨 Email
☐ Please add me to your list to recei	
	STRATION AND FINANCIAL INFORMATION MAY BE OBTAINED FROM TOLL-FREE, 1-800-435-7352, WITHIN THE STATE. REGISTRATION DOE:



Rod Holders - E-Box - Outriggers - Lights -Antenna Brackets - and

much, much more!









Casting Platform Rail

Leaning Post

www.Fishmaster.com 877-777-8693



Grand Slams and State Records

The Florida Saltwater Grand Slam program is managed by the FWC in partnership with the International Game Fish Association (IGFA). Grand Slams challenge anglers to catch three specific fish species in a single day and were created to increase the variety of species targeted by anglers. There are currently four Grand Slam challenges: Panhandle, West Coast, South Florida and East Coast. Successful applicants receive a certificate signed by both the President of the IGFA and the Executive Director of the FWC to recognize their achievement.

Another challenge hosted by the FWC is the Florida State Records program. There are currently 76 species eligible for state records in both conventional tackle and fly fishing categories. Almaco jack and vermilion snapper were both recently added to the list of eligibility and several other species are now being considered.

In addition to the programs mentioned, there are several exciting new programs currently being developed by the FWC. The intention of the new programs is to cultivate a saltwater fishing interest in new anglers as well as expand the activities of those already "hooked" on fishing. Send us your feedback on new grand slams and state records by taking a short survey on our website. Your opinions could lead to the development of an exciting new fishing challenge!

Take the survey at MyFWC.com/Surveys.

Grand slam certificate recipients

West Coast Grand Slam

Daniel Atkinson Kevin Muench David Atkinson Stanley McJunkin Mark R. King Cathy Fox Rodney L. Fletcher East Coast Grand Slam Kevin Muench

State Record

Rebecca Bursten caught a 2 lb. 2 oz. vermilion snapper (*Rhomboplites aurorubens*) on 7/2/11 near Panama City.

Grand Slams

North Florida

red drum, cobia, spotted seatrout

East Coast

red drum, tarpon, spotted seatrout

South Florida

bonefish, tarpon, permit

West Coast

red drum, snook, tarpon

Grand slam certificates are awarded based on the species caught, not the catch location. For more information or to apply for a state record or grand slam, contact the FWC Division of Marine Fisheries Management by calling 850-487-0554, or visit our website at MyFWC.com. Click on "Fishing." Entries are free!



Recreational gear

Additional regional gear restrictions may apply in your county. For further clarification, contact the local regional offices listed on page 6.

Reef fish gear rules (applies to species marked with ● on pages 12 and 13)

- Gulf of Mexico: These regulations require the use of a venting tool and dehooking device when recreationally or commercially fishing for reef fish in the Gulf of Mexico. All persons aboard a vessel harvesting reef fish must possess and use non-stainless steel circle hooks when using natural baits.
- Atlantic Ocean: Recreational and commercial fishers are required to use dehooking devices as needed while fishing for reef fish.

These rules apply to the following species. For a complete species list, please visit MyFWC.com.

- · Greater amberiack
- · Banded rudderfish
- · Black grouper
- Snowy grouper
- · Yellowmouth grouper
- · Warsaw grouper
- · Grouper, all others
- · Red porgy
- Black snapper
- · Cubera snapper
- · Lane snapper
- Red snapper
- Vermilion snapper
- · Golden tilefish

- · Lesser amberjack
- · Gag grouper
- · Red grouper
- · Yellowfin grouper
- Scamp grouper
- · Speckled hind
- · Hogfish
- Black sea bass
- · Wenchman snapper
- · Gray snapper
- · Mutton snapper
- · Schoolmaster snapper
- · Snapper, all other
- · Gray triggerfish

Hook-and-line gear

Hook-and-line anglers must tend their gear at all times to prevent people, marine life and shore life from becoming entangled in the line or injured by the hook. Also, it is against the law to intentionally discard any monofilament netting or line into or onto state waters. Monofilament line can entangle birds, marine mammals, marine turtles and fish, often injuring or killing them.

Nets

The following types of nets may be used for recreational purposes in Florida waters:

- Bully nets (for lobster only) no greater than 3 feet in diameter.
- Frame nets and push nets (for shrimp only) no greater than 16 feet in perimeter.
- Hand held landing or dip nets no greater than 96 inches in perimeter.
- Cast nets measuring 14 feet or less stretched length (stretched length is defined as the distance from the horn at the center of the net with the net gathered and pulled taut, to the lead line). Cast nets may be used as harvesting gear for the following species only: black drum, bluefish, cobia, flounder, mullet, Florida pompano, red drum, sheepshead, shrimp, Spanish mackerel, spotted seatrout, weakfish and unregulated species.
- Beach or haul seines measuring no larger than 500 square feet of mesh area, no larger than 2 inches stretched mesh size, not constructed of monofilament, and legibly marked at both ends with the harvester's name and address if a Florida resident. Non-residents using beach or haul seines for recreational purposes are required to have a commercial saltwater products license and legibly mark the seine at both ends with the harvester's saltwater products license number. Beach or haul seines may be used as harvesting gear for the following species only: black drum, bluefish, cobia, flounder, mullet, Florida pompano, red drum, sheepshead, shrimp, Spanish mackerel, weakfish and unregulated species.

Explosives, etc.

The use of powerheads, explosives, chemicals or the discharge of firearms into the water to kill or harvest marine life is prohibited in state waters

Spearing

Spearing is defined as "the catching or taking of a fish by bowhunting, gigging, spearfishing, or any device used to capture a fish by piercing its body." Spearing does not include the catching or taking of a fish by a hook with hook-and-line gear or by snagging (snatch hooking). Spearfishing is defined as "the catching or taking of a fish through the instrumentality of a hand or mechanically propelled, single or multi-pronged spear or lance, barbed or barbless, operated by a person swimming at or below the surface of the water." The use of powerheads, bangsticks, and rebreathers remains prohibited. The following is a list of species which are prohibited for harvest by spearing. Any other species not listed which are managed by the Commission, and those not managed by the Commission are allowed to be harvested by spearing.

- Billfish (all species)
 Manta ray
 Tarpon
 Spotted eagle ray
 Sharks
 Goliath grouper
 Snook
- Blue crab
 Red drum
 Nassau grouper
 Weakfish
 Spotted seatrout
 Stone crab

· Permit

- Florida PompanoTripletailAfrican pompanoLobster
- Families of ornamental reef fish (surgeonfish, trumpetfish, angelfish, butterflyfish, porcupinefish, cornetfish, squirrelfish, trunkfish, damselfish, parrotfish, pipefish, seahorse, puffers, triggerfish except gray and ocean)

You may NOT spearfish (excluding bowfishing and gigging):

- Spearfishing of marine and freshwater species in freshwater is prohibited. Possession of a spear gun in or on freshwater is also prohibited.
- Within 100 yards of a public swimming beach, any commercial or public fishing pier, or any part of a bridge from which public fishing is allowed.
- Within 100 feet of any part of a jetty that is above the surface of the sea—except for the last 500 yards of a jetty that extends more than 1,500 yards from the shoreline.
- In Collier County and in Monroe County from Long Key north to the Dade County line.
- For any fish for which spearing is expressly prohibited by law.
- In any body of water under the jurisdiction of the Department of Environmental Protection, Division of Recreation and Parks. (Possession of spearfishing equipment is prohibited in these areas, unless it is unloaded and properly stored.) Fishermen who catch and/or sell fish harvested by spearing are subject to the same rules and limitations that other anglers in the state are required to follow.
- In Monroe County there are additional regulations for spearfishing. For more information call 305-289-2320 or visit www.floridakeys.noaa.gov.

You may NOT spear, bowfish or gig:

■ In Volusia County inland waters with the exception of flounder and sheepshead using a spear with three or fewer prongs.

Permit, Florida Pompano and African Pompano

- Permit and African Pompano: Hook and line only in state waters; hook and line or spearing only in federal waters.
- Florida Pompano: Hook and line, cast net and beach or haul seine only in state and federal waters

Basic recreational saltwater fishing regulations for state waters of Florida

This brief summary of regulations governs the taking of saltwater species in Florida state waters for personal use. It is not applicable to the commercial harvesting of these species. The absence of complete laws, rules and regulations in this summary does not relieve persons from compliance with those laws, rules or regulations. State waters extend to 3 nautical miles on the Atlantic and 9 nautical miles on the Gulf. Federal rules apply beyond state waters unless expressly stated otherwise. For species that do not have an established bag limit, more than 100 pounds or two fish per harvester per day (whichever is greater), is considered commercial quantities. A saltwater products license and commercial vessel registration are required to harvest commercial quantities of unregulated species. It is illegal to sell recreationally harvested fish without compliance with commercial license requirements. Issue Forty One, July 2012. Highlights indicate recent regulation changes.

Species	Minimum Size Limits	Closed Season	Daily Rec. Bag Limit	Remarks
Amberjack, Greater ▲ ●	28" fork Atlantic ; 30" fork Gulf	June 1 – July 31 Gulf of Mexico	1 per harvester per day	
Amberjack, Lesser & Banded Rudderfish A	Not less than 14" or more than 22" fork		5 aggregate of lesser amberjack and banded rudderfish	
Billfish A	Sailfish 63"; Blue Marlin 99"; White Marlin 66" Roundscale Spearfish 66"		1 per harvester per day aggregate bag limit	Measured tip of lower jaw to fork. All landed fish must be reported to NOAA within 24 hours 800-894-5528 or hmspermits.noaa.gov. HMS permit required in federal waters.
Black Drum ▲ ◆ T ■	Not less than 14" or more than 24"		5 per harvester per day	May possess one over 24". Snatching prohibited.
Bluefish A	12" fork		10 per harvester per day	Catab and release only Healt and line grow only
Bonefish Clams (Hard)	1" thick across hinge	May not harvest half hour after official sunset until half hour before	O per harvester per day One 5 gal. bucket per harvester or 2 per vessel, whichever is less	Catch and release only. Hook and line gear only. Illegal to harvest from closed areas.
Cobin (Ling) A	33" fork	official sunrise	per day (whole in shell) 1 per harvester or 6 per vessel	Go to www.floridaaquaculture.com for allowable harvesting areas.
Cobia (Ling) A	33 IUIK		per day, whichever is less	
Crab, Blue		Sept. 20 – Oct. 4 Gulf state waters beyond 3 miles closed to traps; federal waters closed to traps; Regional trap closures apply.	10 gallons whole per harvester per day	5 traps maximum. Trap requirements apply. Harvest of egg-bearing crabs prohibited.
Crab, Blue Land		July 1 - Oct. 31	20 per harvester per day	Trapping prohibited, harvest of egg-bearing females prohibited, harvest prohibited in state parks and from the right-of-way of federal, state or county maintained roads.
Crab, Stone	2 ¾" claw	May 16 - Oct. 14	1 gal. Stone Crab claws per harvester or 2 gal. per vessel, whichever is less	5 traps maximum. Trap requirements apply. Illegal to possess whole crab. Harvest of egg-bearing crabs prohibited.
Dolphin 🔺	20" fork Atlantic		10 per harvester per day, not to exceed 60 per vessel per day	
Flounder ▲ ◆ T	12"		10 per harvester per day	May be harvested by spearing. Snatching prohibited.
Gag ▲ ♦ ●	24" Atlantic & Monroe County 22" Gulf (excluding Monroe County)	State waters of Gulf (except Franklin, Wakulla, Jefferson & Taylor) OPEN July 1, 2012 and CLOSE on Nov. 1, 2012. State waters off Franklin, Wakulla, Jefferson, Taylor are CLOSED July 1, 2012 – June 30, 2013. Atlantic & Monroe County CLOSED Jan. 1 – April 30.	1 per harvester per day Atlantic & Monroe County; 2 per harvester per day Gulf (excluding Monroe County)	No more than 1 fish may be Gag or Black Grouper, either individually or in combination in Atlantic & Monroe County . Included within the 3 per harvester per day (Atlantic & Monroe County) and 4 per harvester per day (Gulf excluding Monroe County) Grouper aggregate bag limit. Zero daily bag and possession limit for captain & crew on for-hire vessels. Please check back with MyFWC.com for the latest updates.
Grouper, Black ▲ ♦ ●	24" Atlantic & Monroe County 22" Gulf (excluding Monroe County)	Closed in Gulf (excluding Monroe County) Feb. 1 – March 31	1 per harvester per day Atlantic & Monroe County; 4 per harvester per day Gulf (excluding Monroe County)	
Grouper, Red ▲ ♦ ●	20"	Closed Atlantic & Monroe County Jan. 1 – April 30	3 per harvester per day Atlantic & Monroe County; 4 per harvester per day Gulf (excluding Monroe County)	Included within the 3 per harvester per day (Atlantic & Monroe County) and 4 per harvester per day (Gulf excluding Monroe County) Grouper aggregate bag limit. Zero daily bag and possession limit for captain & crew on for-hire vessels.
Grouper, Snowy A		01 1: 0 15/ 1 1: 1	1 per harvester per day Atlantic	
Grouper, Yellowfin & Yellowmouth ▲ ◆ ●	20"	Closed in Gulf (excluding Monroe County)		
Grouper, Scamp ▲ ◆ ●	20" Atlantic & Monroe County; 16" Gulf (excluding Monroe County)	Feb. 1 – March 31 Closed Atlantic & Monroe County Jan. 1 – April 30		Included within the 2 and however and dow/Atlantia & Manga County)
Grouper, Warsaw & Speckled Hind A			1 per vessel per day of each species	Included within the 3 per harvester per day (Atlantic & Monroe County) and 4 per harvester per day (Gulf excluding Monroe County) Grouper aggregate bag limit.
Grouper, all others ▲ ●		Closed in Gulf (excluding Monroe County) Feb. 1 - March 31 for Rock Hind and Red Hind Closed Atlantic & Monroe County Jan. 1 - April 30 for Tiger, Rock Hind, Red Hind, Coney, Graysby		Atlantic & Monroe County: Zero daily bag and possession limit for captain and crew on for-hire vessels.
Hogfish ▲ ●	12" fork		5 per harvester per day	Parlimit reduced to 1 in come state waters where find a limit reduced to 1 in come state waters where waters were waters where waters were waters where we water waters were waters where water
Mackerel, King ▲	24" fork		2 per harvester per day	Bag limit reduced to 1 in some state waters when federal waters are closed to all harvest.
Mackerel, Spanish A	12" fork		15 per harvester per day 50 aggregate per harvester per day;	Transfer of Spanish Mackerel to other vessels at sea is prohibited.
Mullet, Striped (Black) & Silver			Aggregate vessel limits Feb. 1–Aug. 31: 100 per vessel; Sept. 1–Jan. 31: 50 per vessel	Mullet aggregate bag limit includes Striped and Silver. Call DMFM for additional restrictions in Pinellas and Charlotte counties.
Oysters	3"	June, July, Aug. in Dixie, Wakulla, Levy counties. July, Aug., Sept. in all other areas.	2 bags per harvester or vessel, whichever is less per day. 1 Bag = 60 lbs. or two 5 gal. buckets (whole in shell)	Apalachicola Bay has summer & winter seasons/areas. Harvest from approved shellfish areas only. Go to Floridaaquaculture.com for allowable harvesting areas.
Permit ▲ T ■	22" fork SPZ; Not less than 11" or more than 22" fork all other areas	May 1 – July 31 SPZ Only	1 per harvester per day, not to exceed 2 per vessel per day SPZ; 2 per harvester per day all other state waters	May possess 1 over 22" fork length in all other areas, not to exceed 2 over 22" fork per vessel per day. See page 11 for gear restrictions. For map of SPZ, please see: MyFWC.com/Fishing/Saltwater/Regulations/Permit.
Pompano, Florida A T	11" fork		6 per harvester per day 2 per harvester per day, not to	Hook and line, cast net, and beach or haul seine ONLY.
Pompano, African ▲ T ■	24" fork		exceed 2 per vessel per day.	

Outsiles	Baladana Olas Harita	0110	Balla Bara Barattash	P
Species Red Drum	Minimum Size Limits Not less than 18" or more	Closed Season	Daily Rec. Bag Limit 2 per harvester per day N.E./N.W. Region	Remarks
(Redfish) ▲ ◆ T	than 27"		1 per harvester per day N.E./N.W. Region	Gigging, spearing, snatching prohibited. Harvest in Federal waters prohibited.
Red Porgy ▲ ♦ ●	14" Atlantic		3 per harvester per day Atlantic	
Scallops, Bay		Opens July 1, 2012. Please see: MyFWC.com/Fishing/ Saltwater/Regulations for season closure date.	2 gallons whole or 1 pint meat per harvester per day; no more than 10 gallons whole, or ½ gallon meat per vessel anytime	Harvest allowed only in state waters of the Gulf of Mexico from the Pasco- Hernando county line, to the west bank of the Mexico Beach Canal in Bay County.
Sea Bass, Black ▲ ♦ ●	12" Atlantic; 10" Gulf		15 per harvester per day Atlantic	
Shad			10 aggregate per harvester per day	American, Alabama & Hickory are part of aggregate limit. Hook & line gear only.
Shark ▲ T	No minimum size limit for Atlantic sharpnose, blacknose, blacktip, bonnethead, finetooth and smooth dogfish. 54" fork for all other non-prohibited sharks.		1 per harvester or 2 per vessel per day, whichever is less	Hook and line gear only. See list below for prohibited species.
Sheepshead ▲ ◆ T	12"		15 per harvester per day	Snatching prohibited.
Shrimp A		April & May closed to Nassau, Duval, St. Johns, Putnam, Flagler & Clay counties	5 gallons heads on per harvester or vessel per day, whichever is less	Contact FWC Regional Office for closed areas.
Snapper, Black & Wenchman ▲ ●			Included within 10 per harvester per day Snapper aggregate bag limit	
Snapper, Cubera ▲ ♦ ●	12" (see remarks)		Included within 10 per harvester per day Snapper aggregate bag limit if under 30"	May possess no more than 2 Cubera Snapper over 30" per harvester or vessel per day, whichever is less. 30" or larger not included within the Snapper aggregate bag limit.
Snapper, Gray (Mangrove) ▲ ♦ ●	10"		5 per harvester per day	Included within 10 per harvester per day Snapper aggregate bag limit.
Snapper, Lane ▲ ♦ ●	8"		Included within 10 per harvester per day Snapper aggregate bag limit Atlantic	Gulf not included within the Snapper aggregate bag limit.
Snapper, Mutton ▲ ♦ ●	16"		Included within 10 per harvester per day Snapper aggregate bag limit	
Snapper, Red ▲ ♦ ●	20" Atlantic; 16" Gulf	Closed July 11 - May 31 Gulf	2 per harvester per day	Included within 10 per harvester per day Snapper aggregate bag limit. Note: Check MyFWC.com/Fishing for most current regulations prior to fishing. Gulf: Zero daily bag and possession limit for captain and crew on for-hire vessels.
Snapper, Schoolmaster ▲ ◆ ●	10"		Included within 10 per harvester per day Snapper aggregate bag limit	
Snapper, Vermilion ▲ ♦ ●	12" Atlantic; 10" Gulf	Nov. 1 - March 31 Atlantic	5 per harvester per day Atlantic ; 10 per harvester per day Gulf	Vermilion Snapper not included within the Snapper aggregate bag limit. Atlantic: Zero daily bag and possession limit for captain and crew on for-hire vessels.
Snapper, all other ▲ ♦ ●	12"		Included within 10 per harvester per day Snapper aggregate bag limit	Includes: Blackfin, Dog, Mahogany, Queen, Silk & Yellowtail.
Snook (all species) ▲ ◆ T ■	Not less than 28" or more than 32" Atlantic Not less than 28" or more than 33" Gulf of Mexico, Monroe County, Everglades Nat. Park	Dec. 15 – Jan. 31; June 1 – Aug. 31 Atlantic. See Remarks for Gulf of Mexico, Monroe County, Everglades National Park.	1 per harvester per day	Gulf Snook season determined after development of this printed guide. See website at MyFWC.com/Media/2111581/Saltwater_seasons_chart_gulf.pdf for current information. Snook permit required for harvest when saltwater license required. Illegal to buy or sell snook. Snatch hooks and spearing prohibited.
Spiny Lobster 🛦	Carapace must be greater than 3" measured in the water	April 1 – Aug. 5 Exception: Sport Season (last consecutive Wed & Thurs of July each year)	Regular season: 6 per harvester per day	Recreational trapping prohibited. Spiny Lobster permit required when license required. Harvest of egg-bearing females prohibited. Special bag limit for 2-day Sport Season. Contact FWC regional office for current information on Sport Season.
Sponge, Commercial	Greater than 5" in greatest dimension measured across the top of the sponge		10 per harvester per day	Includes: Sheepswool, Yellow, Grass, Glove, Finger, Wire, Reef & Velvet sponge.
Spotted Seatrout ▲ ◆ T	Not less than 15" or more than 20" (statewide) except one fish over 20" per person		5 per harvester per day N.W. Region 4 per harvester per day S.W. Region 4 per harvester per day S.E. Region 6 per harvester per day N.E. Region	May possess no more than 1 over 20"; included in the regional bag limit.
Swordfish	47" lower jaw fork length with head attached or 29" cleithrum to keel length if head removed.		1 per harvester per day, not to exceed a maximum of 4 per recreational (not for-hire) vessel or 15 per for-hire vessel per day	All landed fish must be reported to NOAA within 24 hours 800-894-5528. HMS permit required in federal waters. Zero daily bag and possession limit for captain and crew of for-hire vessels.
Tarpon			2 fish possession limit	Requires \$50 tarpon tag to possess or harvest. Snatching and spearing prohibited. Boca Grande Pass has seasonal regulations. Contact DMFM for current information.
Tilefish, Golden ▲ ●			1 per harvester per day Atlantic	Included within the 3 per harvester per day (Atlantic & Monroe County) and 4 per harvester per day (Gulf excluding Monroe County) Grouper aggregate bag limit. Atlantic: Zero daily bag and possession limit for captain and crew on for-hire vessels
Triggerfish (Gray) ▲ ●	12" fork Atlantic; 14" fork Gulf			See page 24 for additional information.
Tripletail ▲ ♦ T	15"		2 per harvester per day	Hook & line gear only. No snatch hooks.
Wahoo ▲			2 per harvester per day	To sell or exceed the daily bag limit, follow commercial regulations.
Weakfish ▲ ◆	12"		1 per harvester per day	Regulations apply in parts of Nassau County only. See MyFWC.com for map.

- Must remain in whole condition until landed ashore (heads, fins & tails intact).
- Measured as total length. Total length is the straight line distance from the most forward part of the head with the mouth closed to the farthest tip of the tail with the tail compressed or squeezed together while the fish is lying on its side.
- State regulations apply in federal waters.
- Additional gear rules apply. See Reef Fish Gear Rules page 11.
- 1 Harvest prohibited by or with the use of any multiple hook in conjunction with live or dead natural bait.

Harvester: Regardless of what species you are fishing for, bag limits are only for properly licensed individuals and those people exempt from licensing requirements who are actively harvesting. People harvesting may not exceed the individual bag limit and take someone else's bag limit. That is, people (including children) who are not actively harvesting or are not properly licensed (if license is required) may NOT be counted for the purpose of bag limits.

FWC REGIONAL OFFICES

Northwest Region Panama City 850-265-3676; North Central Region Lake City 386-758-0525; Northeast Region Ocala 352-732-1225; Southwest Region Lakeland 863-648-3200; South Region West Palm Beach 561-625-5122; Wildlife Alert 888-404-FWCC (3922)

PROHIBITED SPECIES

It is unlawful to harvest, possess, land, purchase, sell, or exchange the following species:
Goliath Grouper (Jewfish), Nassau Grouper, Sawfish, Atlantic Angel Shark, Basking Shark, Bigeye
Sand Tiger Shark, Bigeye Sixgill Shark, Bigeye Thresher Shark, Bignose Shark, Caribbean Reef Shark,
Caribbean Sharpnose Shark, Dusky Shark, Galapagos Shark, Lemon Shark, Longfin Mako Shark,
Narrowtooth Shark, Night Shark, Silky Shark, Sand Tiger Shark, Sandbar Shark, Sevengill Shark, Sikgill
Shark, Smalltail Shark, Spiny Dogfish, Whale Shark, White Shark, Tiger Shark, Great Hammerhead
Shark, Scalloped and Smooth Hammerhead Shark, Manta Ray, Spotted Eagle Ray, Longbill Spearfish,
Mediterranean Spearfish, Sturgeon, Florida Queen Conch, Stony, Hard and Fire Corals, Sea Fans,
Bahama Starfish, and Longspine Urchin. Harvest of live rock in state waters is prohibited. Puffer fish
harvest is prohibited in Volusia, Brevard, Indian River, St. Lucie and Martin counties.



For saltwater fish identification, request a copy of FWC's Fishing Lines magazine or visit: MyFWC.com.



Saltwater fishing in Florida...

What you must know before you go

Saltwater fishing licenses are sold online at License.MyFWC.com, at all county tax collectors' offices and at many license agents. Licenses may also be obtained over the telephone by dialing toll-free, 1-888-FISH-FLORIDA (347-4356). An additional fee is charged for telephone and Internet services. For any recreational licensing information not contained in this publication, please go to MyFWC.com/License.

Florida residents

When applying for a saltwater recreational fishing license, you are considered to be a Florida resident if you are:

- Any person who has resided in Florida for six continuous months prior to applying for a resident license and who claims Florida as their primary residence.
- Any member of the U.S. Armed Forces who is stationed in this state and any family members residing with them.

Gold sportsman's license

- \$100 (valid for one year). Includes:
 - Hunting, Saltwater Fishing and Freshwater Fishing licenses
 - Management Area, Archery,
 Crossbow, Muzzleloading Gun,
 Turkey, Florida Waterfowl, Deer,
 Snook and Spiny Lobster permits
- Florida residents may buy a lifetime saltwater fishing license or a lifetime sportsman license. Holders of lifetime saltwater fishing licenses may fish in saltwater for life and will pay no additional fees. The lifetime license fee includes the taking of snook or spiny lobster, which would otherwise require a separate fee. A lifetime sportsman license allows holders to fish in freshwater or saltwater and to hunt in Florida. Both of the licenses require holders to obey fishing or hunting laws in effect at any given time.

You do not need a license if you are:

- A resident who is saltwater fishing from land or a structure fixed to land who has been determined eligible for the food stamp, temporary cash assistance, or Medicaid Program by the Department of Children and Family Services (DCFS). Proof of identification and a benefit issuance or program identification card issued by DCFS or the Agency for Health Care Administration must be on your person when fishing.
- \blacksquare A child under 16 years of age.
- Any resident fishing for recreational purposes only, within her or his county of residence with live or natural bait, using poles or lines not equipped with a fishing line retrieval mechanism.
- Fishing from a for-hire vessel—guide, charter, party boat—that has a valid charter boat license or charter captain license.
- A holder of a valid saltwater products license.
- A Florida resident 65 years of age or older

Costs for licenses

In addition to the cost of licenses and permits specified in this section, license agents may charge an issuance fee for selling licenses or permits. **Note: All sales are final.**

Florida resident licenses

Tiorida rootdone noonooo	
One-Year Shoreline Only License\$0.	.00
Covers shoreline fishing only , not fishing from a watercraft or from shore reached by watercraft.	
One-Year License\$17.	.00
Covers both watercraft and shoreline fishing.	
Five-Year License\$79.	.00
Combination licenses (Florida residents only)	
Fishing-Saltwater/Freshwater\$32.	.50

are active or retired members of the U.S. Armed Forces, the U.S. Armed Forces Reserve, the National Guard, the U.S. Coast Guard or the U.S. Coast Guard Reserve, upon submission of a current military identification card and proof of Florida residency. Purchase at county tax collector's offices only.)

Lifetime saltwater fishing license (Florida residents only; includes Snook and Lobster Permits) Age: 0-4......\$126.50

Age: 5-12\$226.50

7.60-	
Lifetime sportsman license (Florida residents only)	
Age: 0-4\$401	.50
Age: 5-12\$701	
Age: 13 or older\$1,001	
Non-resident licenses	
Three-day License\$17	.00

Three-day License	\$17.00
Seven-day License	
One-Year License	•
One rear Election	φ+1.00

Permits

Snook Permit	\$10.00
Five-Year Snook Permit (Florida residents only)	\$50.00
Spiny Lobster Permit	\$5.00
Five-Year Spiny Lobster Permit (Florida residents only)	\$25.00
Tarpon Tag (available only at tax collector offices)	\$51.50

If you are required to have a license, even the \$0.00 shoreline license, you are required to purchase permits to harvest Snook and Spiny Lobster.

and you possess proof of age and residency, such as a Florida driver's license or ID, or an optional no-cost Resident Senior Citizen Hunting and Fishing Certificate.

- A Florida resident who is a member of the U.S. Armed Forces, who is not stationed in this state, while on leave for 30 days or less, upon submission of orders. This does not include family members.
- Any person who has been accepted as a client for developmental services by the Department of Children and Family Services, provided the department furnishes proof thereof.
- Fishing for recreational purposes from a pier that has a valid pier saltwater fishing license.
- Any resident fishing for recreational purposes only, within her or his county of reational vessel fishing license.
 - A Florida resident who is fishing for mullet in freshwater with a valid Florida freshwater fishing license.
 - A Florida resident who possesses a no-cost Florida Resident Disabled Person Hunting and Fishing Certificate. In order to qualify for this, applicants must provide a certification of total and permanent disability

from the United States Armed Forces, Railroad Retirement Board, Florida Worker's Compensation or the United States Veterans Administration. Alternatively, current documentation from the Social Security Administration for Supplemental Security Income (SSI) or Supplemental Security Disability Income (SSDI) benefits also will be accepted.

Other saltwater fishing fees

Licenses (Charter Boat or Charter Captain) are required for all vessels that charge a fee (for-hire vessels) to take passengers out to catch marine fish.

Eleven or more customers	\$801.50
Five to ten customers	\$401.50
Four or fewer customers	\$201.50

Optional fees include the annual Recreational Vessel fee (\$2,001.50) for not-for-hire pleasure craft and the annual Pier license (\$501.50). For charter licensing information, contact your local county tax collector's office or visit MyFWC.com.

RED IS RELIABLE

When your day on the water takes an unexpected turn, count on TowBoatU.S. to get you back on track.

- Trustworthy Towing
- Battery Jumps
- Fuel Delivery
- Soft Ungroundings
- 24/7 Dispatch Service
- Fuel and Marina Discounts
- West Marine Rewards
- Over Half a Million Members

BoatU.S. has the nation's largest fleet, ready to serve you coast to coast at over 300 ports.

TowBoatU.S. is still only \$149, JOIN TODAY!





Scan to get the FREE BoatU.S. Towing App!

800-888-4869 or BoatUS-com/towing

KEYS TO FLORIDA SNAPPER IDENTIFICATION

Florida has a variety of snapper species, and their similar appearance sometimes leads to misidentification. Knowing a few of the key distinguishing characteristics for each species can make the identification process a breeze.

FLORIDA SNAPPERS

Red

Keys: Red eye Deep body Size 3-20 lbs.



Cubera

Keys: Large canine teeth Size 10–80 lbs.



Blackfin

Keys: Crescent-shaped black spot at base of pelvic fin



Gray

Keys: Dark streak (snout) Size 3-10 lbs.



Silk

Keys: Yellow eye Size 2-4 lbs. Max 12 lbs.



Dog

Keys: Yellowish fins
Large teeth
Blue streaks on gill plate



Mutton

Keys: Black lateral line spot Pointed anal fin Size 5-15 lbs.



Schoolmaster

Keys: Pale bars
Yellow fins
Horizontal blue line under eye



Lane

Keys: Black lateral line spot Yellow horizontal stripes Rounded anal fin



Yellowtail

Keys: Bright yellow streak and tail



Mahogany

Keys: Reddish margins on fins Size < 13"



Vermilion

Keys: Streamlined body Size < 2 lbs.





Wildlife

Discover the outstanding fishing, hunting and other nature-based activities that make Florida one of the top-ranked states in the nation for outdoor recreation.

FloridaWildlifeMagazine.com

Bay Scallop Season is HERE!



Based on early reports from recreational fishermen, bay scallops should offer great recreational opportunities in Northwest Florida this year. The 2012 harvest season for bay scallops was established at the FWC Commission Meeting on June 27–28, 2012. This publication was developed prior to the Commission's decision, therefore the season closing date was not available for the printed version. For the 2012 scallop season dates, please refer to the website at MyFWC.com/Fishing/Saltwater/Regulations.

Don't miss the fun! If you are a resident of Northwest Florida or you will be visiting the region during this scallop season, we hope that you will get out there and join the fun.

Scallop harvesting is special because, unlike many other types of saltwater fishing, it requires minimal equipment and minimal knowledge and ability.

All you will need is a recreational saltwater fishing license (unless you are exempt), a dive flag, and a mask and snorkel. A small boat to get you out there, a meshed harvest bag, and a good supply of sunscreen will also be very helpful!

The open region extends from the west bank of the Mexico Beach Canal in Bay County to the Pasco-Hernando county line. Scallops are concentrated in relatively small areas within the open region. If you are unfamiliar with the area, get some local information on the location of scallops before you go. Unlike closely held reef coordinates, other harvesters will be happy to share this information.


The daily limit is two gallons of whole bay scallops in the shell or one pint of bay scallop meat per person, with a vessel limit of 10 gallons of whole bay scallops in the shell or one-half gallon of bay scallop meat. Harvesting can only be accomplished by hand or with the use of a landing or dip net. ■

During the season, scallop harvesters can assist FWC's scallop researchers by completing an online survey at svy.mk/bayscallops.

For additional information on bay scallops, please visit MyFWC.com/Fishing/Saltwater/ Regulations/Bay-scallops.

For boater safety information, please visit MyFWC.com/Boating/Safety-education.









Marine life regulations

Requirements for Recreational Marine Life Harvest:

- Recreational saltwater fishing license
- Organisms must be landed and kept alive
- A continuously circulating live well, aeration or oxygenation system of adequate size to maintain these organisms in a healthy condition
- Allowable Gear: hand held net, drop net, rod, barrier net, slurp gun (use of quinaldine is prohibited)*
- Bag Limit: 20 organisms per person per day; only 5 of any one species allowed within the 20-organism bag limit
- Possession Limit: 2-day possession limit, 40 total organisms, no more than 10 of any one species allowed
- Allowable substrate: see species specifications in table
- Closed areas: Some closed areas exist**
- Sale of recreationally caught marine life organisms is prohibited
- Regulations apply in federal waters
- * Some organisms have additional gear limitations, see chart.
- ** Various closed areas exist. See regulations for Florida Keys National Marine Sanctuary, Everglades National Park, Biscayne National Park and Florida's State Parks before collecting in these areas.

Additional rules apply to the collection of shells containing live organisms in Lee or Manatee counties.

See MyFWC.com for FAQs about marine life harvest and information about collecting shells with live organisms.





Marine Life — Fish

SPECIES	REMARKS ¹	SIZE LIMITS	
31 20123	REMARKS	(total length unless otherwise noted)	
	No more than 5 per	Gray, French Angelfish: 1½ – 8" slot limit	
Angelfish	person per day in any	Blue, Queen Angelfish: 13/4 – 8" slot limit	
	combination	Rock Beauty: 2-5" slot limit	
Butterflyfish		1-4" slot limit	
Filofich /Triggorfich	Except Gray		
Filefish/Triggerfish	and Ocean Triggerfish		
Gobies		Maximum size limit: 2"	
Hamlets/Seabasses	Except reef fish ²		
Halliets/ Seabasses	and Longtail Bass		
Jawfish		Maximum size limit: 4"	
Parrotfish		Maximum size limit: 12"	
Porkfish		Minimum size limit: 1½"	
Pufferfish,	Includes Sharpnose		
Burrfish.	Pufferfish, Striped		
/	Burrfish, Spotted		
Balloonfish,	Burrfish, Balloonfish,		
Porcupinefish	Porcupinefish		
Tangs and Surgeonfish		Maximum size limit (fork length): 9"	
Wrasse/Hogfish/Razorfish	Except Hogfish Snapper	Spanish Hogfish: 2–8" slot limit	
wrasse/ noglish/ nazoriish Except noglish sh		Cuban Hogfish: 3-8" slot limit	

Other Marine Life fish include¹: Basslets, Batfish, Blackbar Soldierfish, Blennies, Brotulas (Black and Key), Cardinalfish, Clingfish, Cornetfish, Damselfish, Eels (Moray and Snake), Frogfish, Hawkfish, High-hat/Jackknife-fish/Spotted Drum/Cubbyu, Pipefish, Reef Croakers, Seahorses, Sleepers, Yellow Stingray, Sweepers, Toadfish, Trumpetfish and Trunkfish/Cowfish.

Marine Life — Invertebrates

SPECIES	REMARKS ¹
	Corallimorphs and Zoanthids: No more than 5 polyps of each may be landed
Anemones	per person per day, must be harvested with a flexible blade no wider than 2".
	Corallimorphs must be harvested as single polyps only.
Conch, Queen	Harvest prohibited
Corals, Hard (Stony)	Harvest prohibited
Corals, Soft (Octocorals)	No more than 6 octocoral colonies per person per day in any combination; harvest of
Corais, Sort (Octocorais)	attached substrate within 1" of base is permitted; harvest closes when quota met.
Crab, Hermit	Except Land Hermit Crabs
Crab, Horseshoe	Harvest prohibited
Live Rock	Harvest prohibited
Octopods ³	Except Common Octopus
Sea Fans	Harvest of Venus Sea Fan and Common (Purple) Sea Fan prohibited
Siphonophores/Hydroids	Harvest of Fire Coral prohibited
	Except Sheepswool, Yellow, Grass, Glove, Finger, Wire, Reef and Velvet Sponges; no
Spondos	more than 5 sponges per harvester per day in any combination; harvest of substrate
Sponges	within 1" of base permitted north and west of the southernmost point of Egmont
	Key, no substrate allowed south of Egmont Key
Starfish ³	Harvest of Bahama Starfish (Cushion Sea Star) prohibited
Urchins ³	Except Sand Dollars & Sea Biscuits; harvest of Longspine Urchin prohibited

Other Marine Life invertebrates include¹: Brittlestars³, Decorator (Furcate Spider) Crab, False Arrow Crab, Green Clinging (Emerald) Crab, Nimble Spray (Urchin) Crab, Red Mithrax Crab, Red-Ridged Clinging Crab, Spotted Porcelain Crab, Yellowline Arrow Crab, Fileclams³, Upside-down Jellyfish, Nudibranchs/Sea Slugs³, Sea Cucumbers³, Sea Lilies, Cleaner/Peppermint Shrimp, Coral Shrimp, Snapping Shrimp, Nassarius Snails³, Starsnails³, Featherduster Worms and Calcareous Tube Worms.

Marine Life — Plants

SPECIES	LIMITS
Algae, Coralline Red	
Caulerpa	One gallon of tropical ornamental marine plants per day in any combi-
Halimeda/Mermaid's Fan/	nation; 2 gallon maximum possession limit
Mermaid's Shaving Brush	

- Unless otherwise noted, combined bag limit of 20 marine life fish and invertebrates per person per day, only 5 of any one species allowed. A 2-day possession limit also applies (40 total organisms, only 10 of any one species).
- ² Such as groupers, snappers, seabass and amberjacks. Must abide by regulations for these species on pages 12–13.
- ³ Bag limit of 2 live shells of any single species per harvester per day in Manatee County. Harvest prohibited in Lee County.



Over 70 Florida locations to serve your fishing and boating needs!



Jacksonville Flagship Visit our flagship Scan the barcode below with your Smartphone stores! to shop our fishing products online. St. Petersburg **Flagship** N. Palm Beach Sarasota Flagship **Flagship** Ft. Lauderdale Ft. Myers Flagship **Flagship** first download a free QR code reader app.

West Marine has what Florida anglers need!

From the latest rods, reels and terminal tackle, to emergency gear and electronics, you'll find everything you need for fishing and your fishing boat at a nearby West Marine store.

With over 70 store locations across the state, there's bound to be a West Marine store where ever your passion for fishing takes you.

And don't forget about our website, westmarine.com. You can order online and pick-up your purchase at your local store. Or have what you need delivered direct to your door.

For Florida's anglers, West Marine has it all!

Follow us on:







Visit our stores! For the location nearest you, or to shop 24/7, go to westmarine.com



New Artificial Reef Locations*

COUNTY	DEPLOY DATE	REEF NAME	MATERIAL	TONS	LATITUDE	LONGITUDE	DEPTH	RELIEF
Dade	2/20/12	Golden Beach Eternal Reefballs Site #12	Modules Concrete Reefballs (5)	1	25° 57.772' N	80° 05.884' W	43	3
Manatee	2/16/12	Southeast Tampa Bay Bridge Reef	Bridge Spans and Rubble	12,500	27° 32.870′ N	82° 40.426' W	15	3
Manatee	12/30/11	2011 Florida Limestone Beach Reef North	Rock Limestone Boulders (5,405)	15,091	27° 27.185′ N	82° 41.882' W	17	7
Manatee	12/30/11	2011 Florida Limestone Beach Reef South	Rock Limestone Boulders (5,405)	15,091	27° 27.082' N	82° 41.866' W	17	7
Sarasota	10/24/11	I-1, Lynn Silvertooth, #25-6	Modules Concrete Reefballs (7)	3	27° 17.130′ N	82° 35.958' W	30	4
Palm Beach	9/25/11	Singer Island Mitigation Site	Rock Limestone	9,852	26° 47.140' N	80° 01.840' W	8	2
Palm Beach	9/23/11	Jupiter Inlet Site	Bridge Rubble	563	26° 57.900' N	80° 03.730' W	37	9
Palm Beach	9/23/11	Palm Beach Mid-Depth Site	Concrete Rubble	62	26° 45.280′ N	80° 01.620' W	42	4
Manatee	9/22/11	3 Mile North Bridge Reef	Bridge Spans and Rubble	12,500	27° 29.904' N	82° 46.946' W	31	6
Palm Beach	9/7/11	Boynton Inlet Mitigation Site	Rock Limestone	9,381	26° 32.630′ N	80° 02.510' W	6	2
Palm Beach	8/29/11	Boynton Inlet Site 2011	Rock Limestone	965	26° 32.710′ N	80° 02.210' W	31	8
Palm Beach	8/1/11	Everglades Island Barge 2011	Barge Steel 87'		26° 41.271' N	80° 02.687' W	18	9
Volusia	7/29/11	Site 6 E	Barge Steel 195'	200	29° 03.067′ N	80° 42.892' W	65	11
Bay	4/6/2012	John Thompson Memorial Reef	18 Concrete Modules of Three Types	36	29° 54.168′ N	85° 27.972' W	22	8
Bay	4/6/2012	Mexico Beach 139	7 Concrete Modules of Three Types	16.5	29° 46.321′ N	85° 41.704' W	94	8
Bay	4/6/2012	Mexico Beach 138	7 Concrete Modules of Three Types	16.5	29° 45.661' N	85° 35.930' W	84	8
Bay	4/6/2012	Mexico Beach 137	4 Concrete Modules of Three Types	8.5	29° 43.258′ N	85° 29.002' W	69	8
Bay	4/6/2012	Mexico Beach 136	4 Concrete Modules of Three Types	6.5	29° 43.444' N	85° 29.143' W	69	8
Bay	4/4/2012	John and Darlene Cox Memorial Reef	1 Concrete Module Florida Limestone	2.5	29° 54.260′ N	85° 27.704' W	22	8
Bay	4/4/2012	Mexico Beach 135	4 Concrete Modules of Two Types	9.5	29° 43.514' N	85° 28.498' W	60	8
Bay	4/4/2012	Mexico Beach 134	3 Concrete Modules of Two Types	7	29° 43.594' N	85° 28.809' W	65	8
Bay	4/4/2012	Mexico Beach 133	4 Concrete Modules of Three Types	9	29° 43.717' N	85° 29.394' W	70	8
Bay	4/4/2012	Mexico Beach 132	4 Concrete Modules of Three Types	9	29° 43.906′ N	85° 29.051' W	65	8
Bay	4/4/2012	Mexico Beach 131	7 Concrete Modules of Three Types	16.5	29° 44.124′ N	85° 29.022' W	66	8

^{*} Chart represents a small sample of more than 2,000 artificial reef sites in Florida; for additional reef locations, visit MyFWC.com/Fishing.



75 Years of Reeling in the Benefits By Kayla Michael

Did you know that every time you purchase fishing equipment or fuel for your boat you're contributing to fisheries conservation?

> Even better, the small contribution you make with each purchase

translates into millions of dollars toward sport fish restoration each year. In fact, with your help, Florida receives around \$13 million every year to support both fresh and saltwater fisheries

This cycle of money flow is all a part of the Sport Fish Restoration (SFR) Program, which is managed by the U.S. Fish and Wildlife Service. Angler contributions are made through a 10% excise tax on fishing tackle and boating fuels. This money goes to a general federal fund and is later distributed to the states based on the number of resident licensed anglers as well as the land area of the state, including water territory. When the state receives the money it is required to make a 25% matching contribution to the grants.

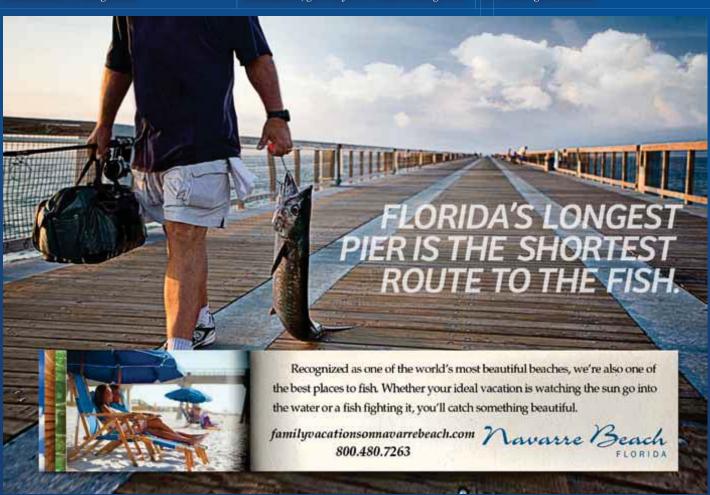
In Florida, the funds are managed by the Florida Fish and Wildlife Conservation Commission (FWC), and the 25% matching contribution comes from recreational fishing license fees. Of the total money received, about \$6.5 million supports saltwater projects such as fisheries research on species like seatrout and red drum, fish stock enhancement, artificial reefs and angler outreach and education programs including conducting fishing clinics and producing fishing related literature.

This cycle of success first began 75 years ago in 1937; since then SFR has worked to restore and safeguard sport fish populations and their habitats in all 50 states. The stories of success through this program are extensive. Though each state is responsible for managing their own funds, they regularly collaborate to improve and expand their SFR-funded programs. To learn more about nationwide efforts, visit WSFR75.com. For Florida-specific information, go to MyFWC.com/Fishing/SFR.

Thanks to this program, marine resources in Florida have reaped major benefits over the years and should have an even brighter future. Since Sport Fish Restoration money contributes to both marine research and angler education programs, fisheries are benefitted both directly and indirectly.

So the next time you catch a sport fish or use a public boat ramp, remember that you helped to make it all happen. Thanks to angler contributions and stewardship of marine resources, sport fishing will thrive for future generations.





2012 GAG GROUPER SEASONS

Why did FWC establish a new Gulf gag grouper season for 2012?

Stock assessments have shown that gag grouper populations in the Gulf of Mexico are significantly below healthy levels and the species continues to undergo overfishing. In an effort to rebuild stocks, the Gulf of Mexico Fisheries Management Council established a July 1-Oct. 31 season in federal waters of the Gulf.

The Florida Fish and Wildlife Conservation Commission met in February and subsequently adopted new management measures for gag grouper in state waters of the Gulf. These changes included a federally consistent harvest season in the Gulf, which is July 1-Oct. 31.

During the February FWC meeting, the Commission also approved an April 1 through June 30 gag grouper season for a four county region including Taylor, Jefferson, Wakulla and Franklin counties including all waters of the Steinhatchee River, Apalachicola Bay and Indian Pass. This regional gag grouper season is for 2012 only. Because this season was established as a regional alternative to

the Gulf wide season, state waters (within nine miles from shore) adjacent to the four county region will be closed for harvest during the July through October Gulf gag grouper season.

A map of the gag grouper region can be viewed at: MyFWC.com/Fishing/Saltwater/ Regulations/Groupers/Gulf-grouper.

What does this mean for harvesters within the four county region during the July 1-Oct. 31 gag grouper season?

Harvesters leaving port in the four county region can still keep gag grouper in federal waters that are open for gag grouper and return through closed waters to shore. The important thing to remember is that while you are traveling through closed waters, and in possession of gag grouper caught in open waters, you will need

to travel in a direct and expeditious manner. Do not stop in closed waters to fish for other species while in possession of gag grouper because law enforcement will have no way to determine if the fish were caught legally in open waters. To avoid law enforcement issues, please plan your trip accordingly and be safe out there.

When I'm out fishing, how can I tell if I'm in open or closed waters?

The only way to accurately determine where you are fishing, without visual references, is with the use of electronic navigation equipment and charts. As a licensed recreational harvester, it is your responsibility to know where you are fishing.

2012 GULF RED SNAPPER SEASON

While there are signs that red snapper populations are recovering in the Gulf, the species remains below healthy levels.



So, if red snapper stocks are improving and the quota was increased, why was the harvest season further reduced in 2012? This is the logical question being asked by many recreational anglers, and the answer lies in the calculations that are used to determine how long it will take to reach the recreational quota. These calculations are based on the average fish size and the expected fishing effort. Based on recent assessments, the average size for red snapper will be significantly larger this year. The larger average size means that stocks are improving, but it also means that the quota will be reached even faster than it was last year. These calculations resulted in the 40 day harvest season for federal waters of the Gulf.

In subsequent action during May, the FWC Commission discussed management measures for red snapper in state waters of the Gulf. After considerable deliberation, the Commission adopted a consistent June 1-July 10 season for red snapper in state waters. The minimum size limit in the Gulf will remain at 16 inches and the daily bag limit will remain at two fish per person as part of the 10 snapper aggregate bag limit.

For additional information on red snapper

please see MyFWC.com/Fishing/Saltwater/Regulations/Snappers/Gulf-red-snapper

For complete rules on reef species

please see www.FLrules.org/Gateway/ChapterHome.asp?Chapter=68B-14

For information on regulations in federal waters of the Gulf please see Gulfcouncil.org.



The FWC's Division of Law Enforcement patrols Florida's coastal waters to provide assistance to boaters and anglers as well as to enforce Florida's saltwater fishing and boating laws. FWC officers assist boaters who are in distress, provide advice and direction to those who are traveling Florida's coastline and waterways, and may issue citations for violations of state and federal fishing, wildlife and boating laws.

In emergencies or if state fisheries, wildlife or boating laws are being violated, call 888-404-FWCC (3922) or for cell phone users throughout the state, dial *FWC (*392) depending on your location, hail on VHF Channel 16 or report violations via text message. Most cell phones allow users to send text messages directly to an email address. You can text Tip@MyFWC.com; standard usage fees may apply.

Resource information

Join the nation's largest conservation law enforcement agency—become an FWC law enforcement officer.

For more information contact the Florida Fish and Wildlife Conservation Commission at 1-866-FWC-HIRE (392-4473) or visit MyFWC.com/Law

- To purchase fishing licenses: 888-FISH-FLORIDA (347-4356) License.MyFWC.com
- FWC Division of Law Enforcement 888-404-FWCC (3922)
- For up-to-date information on the Deepwater Horizon Oil Spill please visit MyFWC.com/OilSpill
- To report fish and wildlife law violations, call the Wildlife Alert Hotline: 888-404-FWCC (3922)
- FWC Fish and Wildlife Research Institute 727-896-8626 MyFWC.com/Research
- To report fish kills: 800-636-0511
- To report fish tags: 800-367-4461 TagReturn@MyFWC.com

- To report Sawfish sightings: 941-255-7403 sawfish@MyFWC.com
- Bird Entanglement888-404-3922727-391-6211 for Tampa area
- To request Tarpon DNA Sampling Kits: 800-367-4461
 TarponGenetics@MyFWC.com
- Red Tide Information Hotline 866-300-9399 toll free in Florida 727-552-2488 nationwide
- Aquatic Toxins Hotline 888-232-8635
- Shellfish Harvesting Questions FDACS, 850-488-5471 www.floridaaguaculture.com
- To report Lionfish sightings, please visit MyFWC.com/Reportlionfish or call 1-877-786-7267

Do you have a photo of your prize catch and want to show it off?

If so, the FWC invites you to participate in the Ethical Angler Photo Recognition Program!

Send in your photo, along with a signed photo release form to EthicalAngler@MyFWC.com and your photo may appear on the next cover of the regulations!

For additional information, please visit MyFWC.com/Fishing.



NEED YOUR CAPTAINS' LICENSE?

Get the training you need to prepare for a U.S. Coast Guard approved Captains' license through the Military, Public Safety and Security Division (MPSS) of Florida State College at Jacksonville in partnership with the Chesapeake Marine Training Institute. Using the USCG approved courses below, you'll be able to quickly prepare and take the licensing exam at the College.

OPERATOR UNINSPECTED PASSENGER VESSEL (OUPV):

The 66-hour (10-day) course provides training to mariners seeking their USCG license as OUPV (Six-Pack) upon the Great Lakes, inland and/or near coastal waters as specified in federal regulations. The course covers: International and Inland Rules; Basic Navigation; General Subjects for Deck and Safety.

MASTER 25, 50, 100 GROSS REGISTERED TONS (GRT):

The 80-hour (11-day) course provides training to mariners seeking their USCG license as Master 25, 50, or 100 GRT upon the Great Lakes, inland, and/or near coastal waters as specified in federal regulations. The course covers: Vessel Construction; Basic Cargo Handling; Vessel Stability.

Upon successful completion of either course an individual will be issued a certificate that the USCG will accept in lieu of taking either the OUPV or Master 25, 50, 100 GRT license examination at the USCG REC. The certificate is valid for one year at any REC, but an individual must obtain his or her license by completing the USCG required application process and submitting it to your local REC within one year.

DON'T MISS THE BOAT. CONTACT ED CLANCY AT ECLANCY@FSCJ.EDU OR (904) 632-5033, OR ANA HARVEY AT (904) 713-4814 OR AHARVEY@FSCJ.EDU FOR MORE INFORMATION.



WAGING WAR ON LIONFISH INVADERS—

Take No Prisoners!

Aren't they beautiful? Absolutely! With their long flowing fins and bold colorful stripes, lionfish appear graceful and beautiful to most observers. But don't be fooled by their beauty, lionfish are no friend to Florida's fragile reef ecosystems. Lionfish have no predators of their own and they prey on ecologically important native reef species causing dramatic reductions in species diversity. Since their unfortunate introduction to Florida waters during the late 1980's they have spread throughout the Caribbean, up the Atlantic Coast to North Carolina and along Florida's gulf coast to the Florida Panhandle region.

Invaders from another planet?

Not quite! Lionfish are native to the South Pacific and Indian oceans — and that's truly where they belong. Scientists are almost certain that lionfish did not swim here on their own with the intention of destroying our reefs. As it turns out, lionfish have been flying around the world on jet airplanes for a long time so there was no need to make the long swim.

So what can be done to save the reefs? The only thing we can do in the short term is fight fire with fire. For those who are willing and able to fight (and equipped with a recreational saltwater fishing license), this

means breaking out the dive gear, nets and bayonets and charging into battle!

So what are the rules? From a fisher-

ies management standpoint, the lionfish is

an unregulated species so you can:Harvest up to 100 pounds per person per day (no vessel limit) with a recreational

- license and that will make for one large fish fry.

 Use any otherwise legal recreational fish-
- ing gear including spear guns, gigs, hook and line and dip nets — no electricity, grenades, plastic explosives, etc!
- Shoot first and measure later because there is no size limit.



To learn more about lionfish, upcoming lionfish derbies and how you can help, please visit:

- MyFWC.com/Wildlifehabitats/Nonnatives/Marine-species/Lionfish
- Reef.org

On a serious note, if you decide to harvest lionfish, it is very important that you understand the dangers and that you follow all necessary safety precautions. Behind the veil of beautiful featherlike fins are venomous spines that can and will inflict painful wounds. Learn to properly capture and handle this species before you go! Be careful!

What's the long term plan? While all we can do right now is "harvest baby harvest," genetic solutions may be developed in the future that can stop their population explosion by eliminating successful reproduction. It is also possible that some of our native predatory species will eventually take up the fight and help to control these beautiful invaders. ■

I TRIGGERFISH CAN BE CONFUSING

Gray triggerfish and ocean triggerfish are similar in appearance causing misidentification of these fish. While they are both members of the triggerfish family, they are separate species with very different regulations. For this reason, it is very important for harvesters to be able to correctly identify and differentiate each species.

So how do you tell them apart?

There are several physical attributes that make each species unique and easy to identify. Gray triggerfish have bright blue spots and streaks on the upper portions of the head and body and white spots and streaks on the lower portions of the head and body. Gray triggerfish also have elongated filaments on the upper and lower rays of the tail fin. Ocean triggerfish are uniformly gray in color, have a black spot at the base of the pectoral fins, and have elongated second dorsal and anal fins that are more pointed than those of a gray triggerfish.

How are the regulations different?

Gray triggerfish are managed and regulated in both state and federal waters of the Gulf and Atlantic. Conversely, ocean triggerfish are not regulated in state or federal waters; therefore, a default daily bag limit of 100 pounds per person applies and there are no size limits or closed seasons.

What are the regulations for Gray Triggerfish? In

state waters of the Gulf and Atlantic, gray triggerfish have a minimum size limit of 14 inches

(fork length) and the daily bag limit is 10 fish per person. In federal waters of the Gulf, the size limit is 14 inches (fork length) and the bag limit is 20 fish as part of a 20 fish snapper aggregate bag limit. In federal waters of the Atlantic, the size limit is 12 inches (total length) and the bag limit is 20 fish as part of an aggregate reef fish bag limit.

So, how are they measured?

Throughout state waters of the Gulf and Atlantic, and federal waters of the Gulf, gray triggerfish are measured as a fork length which means the distance from the tip of the nose or mouth to the center rear edge of the tail fin. The elongated rays and filaments on



Gray Triggerfish



Ocean Triggerfish


the upper and lower edges of the tail are not used in the measurement. In federal waters of the Atlantic, the size limit is 12 inches and a total length measurement is used (excluding the filaments).

Why is this so important? Far too many undersized gray triggerfish are currently being harvested. Proper identification and measurement of gray triggerfish is important to the successful management of the species. You can facilitate management and improve gray triggerfish stocks by understanding this information and sharing it with others who harvest triggerfish. ■

24 July 1, 2012

Walmart Save money. Live better.





Enjoy the experience of boating without the maintenance, cleaning or hassles. Your membership provides access to over 600 boats and over 60 clubs throughout the United States and 22 in Florida. The affordable alternative to boat ownership!

www.FreedomBoatClub.com

JOIN THE CLUB CALL 888.766.7113



Commercial Saltwater Regulations



Florida Fish and Wildlife Conservation Commission

MyFWC.com

Seatrout page 23



Cummins understands that every job is critical to keep your business on track.

That's why we offer a complete line of propulsion and auxiliary power solutions designed specifically for the challenges of commercial marine applications. Whether you require a New or ReCon[™] Marine Engine to repower your vessel or are seeking Genuine Cummins Parts & Legendary Service, we provide a solution for your need.

Cummins Power South is the official distributor for Cummins engines, generators and parts in Florida. With an expansive distributor and dealer service network, our expert technicians can provide you with the highest possible availability on parts and superior service that is hassle-free.

N. FL, GA, TN: John Tyson - 904-517-5424 | Central FL: Frank Truluck - 813-664-5838 | S. FL: Mark Goosic - 239-229-4411





Table of Contents

Commission Meetings3
The Division of Law Enforcement (DLE)4
FWC Regional Offices4
Commercial Saltwater Fishing License Requirements5
Commercial Saltwater Fishing Gear Limitations 6
Reef Fish Regulations 7 & 8
Pompano and Permit9
Commercially Prohibited Species9
Mackerel Regulations10 & 11
Mullet Regulations11
Blue Crab Regulations
Stone Crab Regulations
Spiny Lobster (Crawfish) Regulations13
Shellfish (Oysters, Clams & Mussels) Regulations14
"Marine Life" Regulations (Tropical/Ornamentals)15 & 23
Basic Commercial Fishes Regulation Chart16
Ballyhoo Regulations22
Seatrout23
Baitfish Regulations23



Dear Friends,

Feedback offered by one fisherman or dealer can make a difference. Please keep the suggestions and photos coming, one of your photos could make the cover next year. If you have any suggestions on how we may improve the contents of future fisheries newsletters, please contact: Dan Ellinor, Commercial Outreach Coordinator, Phone: 850-487-0554, Fax: 850-487-4847, e-mail: daniel.ellinor@MyFWC.com. As always, do not hesitate to call me if you have any questions about commercial fisheries issues.

Sincerely,

Dan Ellinor Commercial Outreach Coordinator FWC Division of Marine Fisheries 2590 Executive Center Circle, East, Suite 203 Tallahassee, Florida 32301

Commission Meetings

(Dates and locations are subject to change.)

The Florida Constitution authorizes the Fish and Wildlife Conservation Commission to enact rules and regulations regarding the state's fish and wildlife resources.

To do this, the 7 Commissioners meet **5 times** each year to hear staff reports, consider rule proposals and conduct other Commission business. Because stakeholder involvement is a crucial part of the process, we conduct Commission meetings at different locations across the state and offer citizens the opportunity to address the Commission about issues under consideration.

September 5-6, 2012.....Tampa

December 5-6, 2012Apalachicola

For more information about workgroup and advisory board meeting dates, times and locations, and agendas visit our website at MyFWC.com.

Illustration by Amanda Ropp

Disclaimer: This unofficial summary has no legal effect and is provided for informational purposes only. For the official regulatory language, please refer to Chapter 379, Florida Statutes, and Chapters 68B and 68E, Florida Administrative Code. **NOTE:** This summary is for informational purposes only and has no legal force or effect. **Fishery regulations are subject to change.** This summary does not include regulatory changes that may have occurred after publication. Visit MyFWC.com to view official rule language.

The Division of Law Enforcement (DLE)

The Division of Law Enforcement patrols Florida's coastal waters to provide assistance to boaters and fishermen as well as to enforce Florida's saltwater fishing and boating laws. FWC officers assist boaters who are in distress, provide advice and direction to those who are traveling Florida's coastline and waterways, and may issue citations for violations of state and federal fishing, wildlife, and boating laws.

In emergencies or if state fisheries, wildlife. or boating laws are being violated, call 888-404-FWCC (3922) or for cell phone users throughout the state dial *FWC(*392) depending on your location, hail on VHF channel 16 or report violations via text message. Most cell phones allow users to send that text message directly to an email address. You can text Tip@MyFWC.com: standard usage fees may apply.

FWC Regional Offices



Northwest Region

3911 Highway 2321 Panama City, FL 32409-1658 (850) 265-3676 Lt. Col. Louie Roberson, Regional Director

North Central Region

3377 East U.S. Highway 90 Lake City, FL 32055-8795 (386) 758-0525 Roland Garcia, Regional Director

Northeast Region

1239 Southwest 10th Street Ocala, FL 34471-0323 (352) 732-1225 Dennis David, Regional Director

Southwest Region

3900 Drane Field Road Lakeland, FL 33811-1299 (863) 648-3200 Chris Wynn, Regional Director

South Region

8535 Northlake Boulevard West Palm Beach, FL 33412-3303 (561) 625-5122 Charles E. Collins, Regional Director

Florida Fish and Wildlife Conservation Commission

620 South Meridian Street Farris Bryant Building Tallahassee, FL 32399-1600 (850) 488-4676 (800) 955-8771 TDD

Commercial Saltwater Fishing Regulations

These rules apply in state waters extending nine nautical miles off the Gulf coast and three nautical miles off the Atlantic coast. Fish and Wildlife Conservation Commission rules may also include federal waters. The FWC is charged with establishing marine fisheries rules in Chapters 68B and 68E, Florida Administrative Code. License fees and penalties for fisheries violations rules and regulations in Chapter 379, Florida Statutes, are enacted by the Legislature. The official FWC marine fisheries regulations can be found at: myfwc.com. The FWC Division of Law Enforcement enforces fisheries laws in both state and federal waters.

Additional Regulations

Other federal and state regulations and permit requirements, local laws, and gear restrictions may apply when harvesting in state waters of Florida and the adjacent federal waters. Please contact the regional FWC Law Enforcement office before fishing. State and federal park regulations and permit requirements apply within park boundaries. Contact park personnel before harvesting in waters of a park or state recreation area.

Gulf of Mexico Fishery Management Council

2203 N. Lois Avenue, Suite 1100 Tampa, FL 33607 (Toll Free) 888-833-1844 813-348-1711 www.gulfcouncil.org Email: info@gulfcouncil.org

South Atlantic Fishery Management Council

4055 Faber Place Drive Suite 201 North Charleston, SC 29405 843-571-4366 or Toll Free 866/SAFMC-10 Email: safmc@safmc.net www.safmc.net

RESOURCE HOTLINES

To Report Fish Kills: 800-636-0511 To Report Fish Tags: 800-367-4461 TagReturn@MyFWC.com

For federal contact information:

NOAA Fisheries Service Southeast Regional Office

263 13th Ave South St. Petersburg, Fl. 33702 727-824-5301 http://sero.nmfs.noaa.gov

Highly Migratory Species Management Division

727-824-5399 HMS Automated toll free: 800-894-5528 http://nmfs.noaa.gov/sfa/hms

NMFS-Permit Department

728-824-5326

Toll Free: 888-872-TUNA (8862) http://hmspermits.noaa.gov

Sustainable Fisheries

727-824-5305

http://sero.nmfs.noaa.gov/sfa/hms



Commercial Saltwater Fishing License Requirements

A Saltwater Products License (SPL) is required to commercially harvest or sell all saltwater products. An SPL may be issued in the name of an individual or a valid boat registration number issued in the name of the license applicant. Any vessel used to harvest commercial quantities of saltwater products must have a commercial vessel registration. Such license is not transferable if the vessel is sold.

A saltwater product is any marine fish, marine invertebrate or marine plant, except non-living shells and salted, cured, canned, or smoked seafood. Harvest over the recreational bag limit, use of certain gear as required by law, or possession of more than 100 lbs. per person per day of species with no established bag limit is considered commercial harvest. Possession of two or fewer fish with no established bag limit is not considered commercial harvest.

A Restricted Species Endorsement (RS) is required to commercially harvest and sell the following species: Spanish Mackerel, King Mackerel, Black Drum, Spotted Sea Trout, Grouper, Snapper, Red Porgy, Gray Triggerfish, Amberjack, Sea Bass, Tropical/ Ornamental "Marine Life", Black Mullet, Silver Mullet, Bluefish, Hogfish, Blue Crab, Stone Crab, Crawfish/Spiny Lobster, African Pompano, Florida Pompano, Permit, Sheepshead, Tripletail, Clams (Brevard County only), Shrimp, Flounder, Cobia, Wahoo and Dolphin. Additional species may be designated as restricted by the Commission at any time. Licensed commercial fishermen must show proof of income in the form of trip tickets or out-of-state landings reported under their license (along with a copy of the out of state license) to qualify for the RS. Sales reported under a retail dealer's license cannot be used to qualify for the RS. Additional qualification criteria or exemptions to the income requirements may apply for first-time applicants.

Additional licenses, endorsements, permits or certificates are required to commercially harvest and/or sell: blue crab (VH#, VS#, VN#, VI#), marine life (MLD#, MLN#,MLB#), crawfish/spiny lobster (C# or CD#), stone crab (X# or I#), sponges (Q#); to harvest shrimp (LS#,DS# and TB#) and clams (KL#) in designated areas; to use a purse seine (PS#); to use a lampara net for the directed harvest of ballyhoo (L#); and to simultaneously possess a gillnet and pompano harvested from federal waters in the Cape Sable/Hurricane Pass area (P#). Federal permits may also be required. Please contact the Federal Permitting office at 727-824-5326 prior to obtaining an SPL in order to determine if required Federal Permits are available for purchase. The "Basic Commercial Saltwater Fishing Regulations" chart on pages 16-22 lists additional requirements for

regulated species. These requirements apply even if a species is harvested as allowable incidental bycatch.

A wholesale dealer's license is required to purchase saltwater products from a producer and sell products to retail dealers or other wholesale dealers. A retail dealer's license is required to purchase saltwater products from a wholesale dealer and sell to the consumer unless licensed by the Division of Hotels and Restaurants. A wholesale dealer's license is not required for products entering the state through interstate or international commerce as long as the products are continuously bonded during transit through the state. Wholesale dealers are responsible for reporting all purchases from a producer to the commission.

Some licenses, endorsements or permits may not be available at this time. Contact the licensing office to determine license requirements for new applicants. Additional information and applications are available online at **myfwc.com** or by contacting the Office of Licensing and Permitting at (850) 487-3122 or **SPLMAIL@myfwc.com**.



Sale and Reporting Requirements for Saltwater Products

It is unlawful for any unlicensed person to purchase or sell saltwater products. Penalties for unlicensed sale include criminal and civil fines of up to \$5,000, permanent revocation of license privileges, and imprisonment in addition to penalties levied by the court. Additional penalties for unlicensed sale by

a person whose fishing privileges have been revoked or suspended include forfeiture of property involved in the offense.

Dealers are required to confirm that potential sellers hold all of the required licenses prior to purchasing any saltwater product. All dealers must report products when landed for the first time to the FWC Fish and Wildlife Research Institute (FWRI) Trip Ticket Reporting Office. Wholesale and retail dealers who harvest their own products under an SPL must also submit trip tickets.

Commercial fishermen can only sell their catch to a licensed wholesale dealer. Fishermen are strongly advised to always obtain and retain copies of their trip tickets and to compare them with their landings summaries produced by the FWRI on an annual basis. For reporting or landings information contact the FWC FWRI Trip Ticket Office at (727) 896-8626.

DID YOU KNOW...

- Food fish may not be taken for the purpose of making oil, fertilizer or compost.
- Hook and line gear must be tended at all times. Possession of longline gear (a line or a series of connected lines with more than 10 hooks) is prohibited in state waters except for persons in continuous transit across state waters to or from federal waters.
- Spearfishing is prohibited within 100 yards of public bathing beaches, commercial or public fishing piers, and bridges where public fishing is permitted, or within 100 feet of a jetty, except for the last 500 feet of a jetty that extends beyond 1,500 yards of the shoreline. The use and possession of spear guns (other than spear guns that are unloaded, properly stored, and in continuous transit across such waters) is prohibited in State parks or recreation areas. Spearfishing is prohibited from Long Key to the Dade/Monroe County line. Check with the nearest FWC Law Enforcement office to find out if other local spearfishing restrictions apply.
- Use of firearms or explosives for harvest is prohibited. Harvest with or possession of fish harvested with a powerhead or bangstick is prohibited in state waters. Powerheads may be used for personal protection only. Use of a rebreather to harvest any marine species is prohibited. Use of a rebreather is allowed for nonconsumptive purposes only. Simultaneous possession of a rebreather and fish is prohibited, except for persons in continuous transit from federal waters.

Commercial Saltwater Fishing Gear Limitations

The chart on pages 16-22 lists the allowable gear for each regulated species. Statewide and regional limitations also apply to possession and use of nets, trawls, and traps and may not be included in the chart. A summary of basic gear limitations for the use of nets, trawls, and traps is provided below. Contact your regional Law Enforcement Office for local regulations (see page 3).

Net Limitations

Food fish caught in any net and not kept due to bag, size, or other reason must be immediately returned to the water alive.

The use of gill and entangling nets is prohibited in all state waters (nine nautical miles from the Gulf coast and three nautical miles from the Atlantic coast). Any net (other than a hand thrown cast net) with a stretched mesh size larger than two inches is considered an entangling net. Any net (other than a hand thrown cast net or handheld landing or dip net) constructed wholly or partially of monofilament or multistrand monofilament material is also considered an entangling net.

The use of a cast net with a stretched length (the distance from the horn to the lead line with the net pulled tight) of more than 14 feet and fishing with more than two cast nets per vessel are also prohibited in state waters.

Use of more than four seines is prohibited in state waters. This limitation applies to primary vessels and secondary vessels aboard or connected to the primary vessel. No more than two lawful nets may be fished per vessel in nearshore and inshore waters (all waters landward of a line three nautical miles from the Gulf coast and one nautical mile from the Atlantic coast). A person not on a vessel may fish no more than one such net.

The use of any net with a mesh area exceeding 500 square feet is prohibited in nearshore and inshore waters. Check rule number 68B-4.0081(3)(e) for how to measure a net. Tying, connecting, or fastening two or more nets together in any way so as to exceed 500 square feet of mesh area is prohibited.

No net may have more meshes attached per foot of corkline or leadline than 14 divided by the bar measurement of the mesh in the net. The use of trawls with a net or bag containing more than 500 square feet of mesh area is prohibited in nearshore and inshore waters.

Any vessel in state waters with gill or entangling nets aboard or more than four seines aboard and vessels in nearshore or inshore waters with any net with a mesh area larger than 500 square feet aboard (the trawl door or frame may not be deployed) must proceed as directly, continuously and expeditiously as possible from the place where the vessel is regularly moored to waters where use of such nets is lawful and back or to the

licensed wholesale dealer where the catch is to be sold. This requirement does not apply to vessels containing or otherwise transporting dry nets that are rolled, folded, or otherwise properly stowed in "lock boxes" so as to make their immediate use impracticable.

In all waters of the state, the possession of gill or entangling nets or seines with a mesh area larger than 500 square feet is prohibited on any airboat, on any vessel with a forward-mounted primary power source that is less than 25 feet in length, and on any vessel less than 22 feet in length.

Violations of these net gear regulations are considered major violations. Civil penalties and license suspensions may be assessed in addition to court assessed criminal penalties

Gill nets used in the federal gill net fishery must be marked at each end with the SPL number of the vessel operator or vessel from which it is deployed. Seines must be tended and marked with the SPL number at each end.

Beach or haul seines, with the exception of nets used in the specified area of the the Southwest region, may not be soaked for more than one hour from the time the mesh first enters the water until the mesh is first retrieved. In the Southwest region (Manatee, Sarasota, Charlotte, Lee, and Collier counties, except inside waters) nets may be fished from one hour after sunset to one hour before sunrise. Such nets may not be soaked for more than 12 hours from the time the first mesh is set until the first mesh is retrieved. In this area a seine net with one unattached wing is allowed; however, one end of the main net must be anchored on the shore, and a vessel with a white light visible from 360° and at least one mile must be anchored at the seaward end of the nets.

Purse seines or similar devices may not be used to take food fish other than tuna and menhaden. Lawfully used seines may have a pocket bunt on the middle of the seine with a mesh size less than two inches.

Use of trawls for the directed harvest of species other than shrimp and calico scallops is prohibited. When allowed by rule, other species harvested as bycatch may be retained. Refer to the official gear, shrimp and calico scallop regulations for specific trawling limitations and gear specifications.

Trap Limitations

Unless otherwise prohibited, finfish may be harvested in a lawful black sea bass or pinfish trap, or as bycatch in a lawful crab or crawfish trap (licensing requirements apply to bycatch). A lawful black sea bass trap may not exceed two feet in any dimension and must have a biodegradable panel and a throat not more than five inches high by two inches wide. Black sea bass traps are prohibited south of Latitude $27\,^\circ$

N (a line extending east and west through the Sarasota area on the west coast and Martin County on the east coast). A lawful pinfish trap may not exceed two feet in any dimension and must have a throat or entrance not more than 3 inches high and ¾ inches wide. Possession of fish traps not otherwise allowed by rule is prohibited in state.

Each black sea bass trap must have the trap owner's saltwater products license number permanently attached to the trap. Each buoy attached to such trap shall have the letter "B" and the owner's saltwater products license number affixed to it in legible figures at least 1.5 inches high.

Trap tagging requirements apply to stone crab, spiny lobster and blue crab. Stone crab, blue crab, and spiny lobster trap construction and trap/buoy/vessel marking specifications are summarized on pages 12-13. Refer to the official rules before building or buying traps.

The use of any trap is prohibited in designated areas off of Citrus, Hernando, and Pasco counties during the following closed seasons.

Zone II - closed season Oct. 5 - May 20

Zone IV - closed season Oct. 5 - Dec. 1 & April 2 - May 20

Zone V - closed season Oct. 5 - Nov. 30 & Mar. 16 - May 20



The boundaries for these zones are defined by longitude and latitude in rule 68B-38(2), F.A.C.

Trap theft or molestation is a felony crime; penalties include permanent loss of license and trap certificates in addition to court assessed penalties.

A trap puller is prohibited on vessels other than a commercial vessel operated pursuant to a saltwater products license with a crawfish, stone crab or blue crab endorsement.



"Reef Fish" Regulations

Species designated as "Reef Fish" are also designated as Restricted Species. An SPL with a Restricted Species (RS) endorsement is required to sell any species designated as "Reef Fish". A Federal Permit is also required to harvest in commercial quantities and sell "Reef Fish" species other than bank, black, or rock sea bass and red porgy harvested in the Gulf. No "Reef Fish" may be sold by or purchased from persons who do not hold the required state and federal permits.

Allowable gear for the harvest of "Reef Fish" is limited to hook and line gear, black sea bass traps, and spearing. Possession of "Reef Fish" harvested as incidental bycatch while targeting other species or with gear not allowed for the harvest of "Reef Fish" is limited to the

recreational bag limit. Incidental bycatch of red porgy harvested in the Atlantic during the closed season is limited to one fish and may not be sold. Possession of a recreational and a commercial bag limit of all reef fish species on the same trip is prohibited.

If at any time adjacent federal waters are closed to commercial harvest of a "Reef Fish" species, corresponding state waters are also closed to the harvest of that species. During any such closure, the purchase and sale of that species harvested from the closed area is prohibited.

Federally permitted for-hire reef fish vessels must comply with themore restrictive of federal or state reef fish regulations when fishing for reef fish in state waters.

Species designated as "Reef Fish":					
Groupers		Jacks	Snappers		Other
Black Grouper	Snowy Grouper	Greater Amberjack	Black Snapper	Queen Snapper	Hogfish
Coney Grouper	Tiger Grouper	Banded Rudderfish	Blackfin Snapper	Red Snapper	Red Porgy
Gag	Yellowedge Grouper	Lesser Amberjack	Cubera Snapper	Schoolmaster	Gray Triggerfish
Graysby	Yellowfin Grouper	Almaco Jack	Dog Snapper	Silk Snapper	Golden Tilefish
Misty Grouper	Yellowmouth Grouper		Gray (Mangrove) Snapper	Vermilion Snapper	
Red Grouper	Bank Sea Bass *		Lane Snapper	Wenchman Snapper	
Red Hind	Black Sea Bass*		Mahogany Snapper	Yellowtail Snapper	
Rock Hind	Rock Sea Bass*		Mutton Snapper		
Scamp					

^{*}Harvest of bank, black, and rock sea bass is prohibited in John Pennekamp Coral Reef State Park

Commercial Regulations

NOTE: This summary is for informational purposes only and has no legal force or effect. Fishery regulations are subject to change.

SNAPPERS	State Waters Florida	Federal Waters Gulf of Mexico	Federal Waters South Atlantic
Red	2 per person per day Atlantic: 20"TL Gulf: 13"TL	13"TL The Commercial red snapper fishery is managed under an Individual Fishing Quota (IFQ) system. Anyone commercial fishing for red snapper must possess (IFQ) allocation and follow the established reporting protocol.	Closed to harvest or possession in federal waters
Vermilion	Gulf: 10"TL Atlantic: 12"TL	10"TL	12"TL The fishery will reopen on July 1 with a July-Dec split ACL of 302,523 lbs (gw).
Lane	8"TL	8"TL	8"TL
Gray (Mangrove)	12" FL	12"TL	12"TL
Mutton	16"TL May and June: 10 per person per day or 10 per trip (whichever is more restrictive)	16"TL	16"TL May and June: possession limited to 10 per person per day or per trip (whichever is more restrictive)
Yellowtail / Dog / Mahogany	12"TL	12"TL	12"TL
Schoolmaster	10"TL	12"TL	12"TL
Blackfin / Silk / Queen	12"TL		12"TL
Black / Wenchman			
Cubera	12"TL 2 per person (not to exceed 2 per boat) for fish 30"TL or larger	12"TL	12"TL 2 per person (not to exceed 2 per boat) for fish 30"TL or larger off Florida
Reef fish as Bait	all fish must be landed in whole condi- tion; legal-sized whole fish may be used as bait but counted against bag limit	only sand perch & dwarf sand perch may be used for bait	must have heads and fins intact through landing

Commercial Regulations or call toll free 866/SAFMC-10 visit www.gulfcouncil.org **Federal Waters -Federal Waters -GROUPERS** State Waters - Florida **Gulf of Mexico South Atlantic** Goliath/Nassau Harvest prohibited Harvest prohibited Closed to possession or harvest Gulf: 24"TL 24"TL 24"TL Black Atlantic & Monroe Co: Closed The Commercial grouper fishery is managed under Closed Jan-Apr Jan-Apr an Individual Fishing Quota (IFQ) system. Anyone commercial fishing for grouper must possess (IFQ) allocation and follow the established reporting protocol. Jan 1 - Apr 30 "Edges" closure 24"TL Gulf: 24"TL 24"TL Gag Atlantic & Monroe Co: Closed Individual Fishing Quota (IFQ) System Closed Jan-Apr Jan 1 - Apr 30 "Edges" closure Jan-Apr Atlantic & Monroe Co: 20"TL Red 20" TL, Closed Jan-Apr Individual Fishing Quota (IFQ) System Closed Jan-Apr Gulf: 18"TL Jan 1 - Apr 30 "Edges" closure Scamp Gulf: 16"TL 16"TL 20"TL Individual Fishing Quota (IFQ) System Atlantic & Monroe Co: 20"TL, Closed Jan-Apr Closed Jan-Apr Jan 1 - Apr 30 "Edges" closure 20"TL 20"TL 20"TL Yellowfin Atlantic & Monroe Co: Closed Individual Fishing Quota (IFQ) System Closed Jan-Apr Jan 1 - Apr 30 "Edges" closure Jan-Apr 20"TL Individual Fishing Quota (IFQ) System 20"TL Yellowmouth Atlantic & Monroe Co: Closed Jan 1 - Apr 30 "Edges" closure Closed Jan-Apr Jan-Apr **Rock Hind/Red Hind** Atlantic & Monroe Co: Closed Individual Fishing Quota (IFQ) System Closed Jan-Apr Jan 1 - Apr 30 "Edges" closure Jan-Apr Yellowedge/Misty N/A No size limit -N/A Deep Water Grouper Individual Fishing Quota (IFQ) System Warsaw/Speckled Hind Commercial harvest and sale No size limit -Closed to harvest or possession in federal Deep Water Grouper prohibited Individual Fishing Quota (IFQ) System watersMay not be sold or traded: no transfer at sea N/A No size limit -No size limit. Snowy Deep Water Grouper Individual Fishing Quota (IFQ) System 100 lb trip limit Coney/Graysby/Tiger Atlantic & Monroe Co: Closed N/A Closed Jan-Apr Jan-Apr **Golden Tilefish** N/A Tilefish is managed under an Individual Fishing Closed until Jan. 1, 2013 Quota (IFQ) system. Anyone commercial fishing for Tilefish must possess (IFQ) allocation and follow the established reporting protocol. Tilefish (All: Goldface, N/A Tilefish is managed under an Individual Fishing N/A Quota (IFQ) system. Anyone commercial fishing for Blueline, Sand, Black-Tilefish must possess (IFQ) allocation and follow line, Anchor) the established reporting protocol. **Black Sea Bass** 10"TL 10"TL (state rules apply) 11"TL (as of July 1, 2012) Season reopens July 1, 2012 with a 1,000 lb (gw) trip limit

For updated information, visit www.safmc.net

For updated information,

	State Waters - Florida	Federal Waters - Gulf of Mexico	Federal Waters - South Atlantic
Banded rudderfish	14" - 22" FL	14" - 22" FL	Limited access permit required. Must be landed with heads and fins intact. Closed effective July 2, 2012 will reopen Jan. 1, 2013
Greater amberjack	36" FL Closed March, April, and May	36" FL March - May Closure	36" FL; no coring, 1,200 lbs (gw) See "allowable gear" at www.safmc.net
Lesser amberjack	14" - 22" FL Closed March, April, and May	14" - 22" FL	Limited access permit required. closed July 2, 2012- will reopen Jan. 1, 2013.

Pompano & Permit

Commercial Florida Pompano Fishing

Without Pompano endorsement:

Persons harvesting Florida pompano in **state** and **federal** waters who have a **saltwater products license** with a **restricted species endorsement**, but do not possess a pompano endorsement, shall be subject to a **daily harvest** and landing limit of 250 individual Florida pompano.

Simultaneous possession of Florida pompano and gill or entangling nets is **prohibited** in **state** waters unless pompano were harvested in **federal** waters as **incidental bycatch**. Vessels carrying pompano harvested in federal waters as incidental bycatch with gill and entangling nets must travel directly through state waters to land without stopping.

Incidental bycatch harvested with gill or entangling nets in federal waters may not exceed 100 Florida pompano.

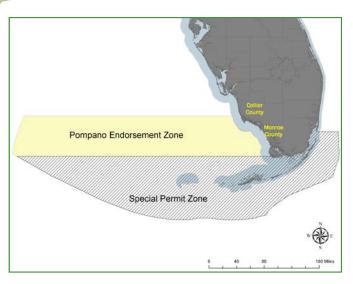
With Pompano endorsement:

Persons harvesting Florida pompano in **state** and **federal** waters who have a saltwater products license with a restricted species endorsement and a

pompano endorsement can harvest an **unlimited number** of pompano with **gill** and **entangling nets** in addition to allowable gear **within the Pompano Endorsement Zone**, south of Hurricane Pass and north of Cape Sable.

Florida pompano harvested in federal waters with gill or entangling nets must be landed in Florida within the boundaries of the Pompano Endorsement Zone. Vessels with gill nets and Florida pompano on board at the same time must travel through state waters without stopping.

Gill nets used to directly harvest Florida pompano in federal waters must be at least 400 yards long, at least 70 meshes deep at its shallowest point and have a stretched mesh size of at least 4 1/2 inches throughout.





The following species may not be commercially harvested and/or sold in Florida.			
Fish		Invertebrates	
Bonefish	Snook	Coral - Black, Fire, Hard, Stony	
Grouper - Goliath, Nassau, Warsaw, Speckled Hind	Spearfish	Crab - Mitten	
Marlin - Blue, White	Sturgeon (Gulf or Atlantic)	Live Rock - unless from lease	
Ray - Manta, Spotted Eagle	Tarpon	Queen Conch	
Red Drum (Red fish)		Scallops - Bay	
Sailfish		Seafans - Common, Venus	
Sawfishes		Starfish - Bahama	
Shark - Basking, Bigeye Sand Tiger, Sand Tiger, Spiny Dogfish, Whale, White, Atlantic Angel Shark, Bigeye Sixgill Shark,			
Bigeye Thresher Shark, Bignose Shark, Caribbean Reef Shark, Dusky Shark, Galapagos Shark, Longfin Mako Shark, Narrowtooth Shark, Night Shark, Sevengill Shark, Sixgill Shark, Smalltail Shark, Lemon Shark, Silky Shark, Sandbar Shark and Caribbean Sharpenose Shark		Urchin – Longspine	
		Oleilii - rollgəhilic	

Commercially Prohibited Species

The prohibition on the sale of warsaw grouper and speckled hind does not apply to legally imported fish or fish harvested from federal waters.

Possession, harvest, destruction, and sale of fresh, uncleaned, or uncured sea fan, hard or stony coral or fire coral is prohibited (does not apply to such species harvested outside state waters or adjacent federal waters and lawfully entering the state through interstate or international commerce and with acceptable proof of origin documenting the initial place of harvest and original sales transaction).

The prohibitions on the harvest and possession of live queen conch apply to Florida registered vessels in adjacent federal waters, but not to queen conch shells that are empty when collected. Licensed wholesale or retail dealers may possess conch meat when documentation is present to show that such meat was legally imported from a foreign country. Possession of shells with an off-center hole larger than 1/16 inch in diameter through the spire is prohibited in or on the waters of Florida.

Simultaneous possession of bay scallops and any trawl, drag, dredge or net other than a landing dip net is prohibited. Documentation on scallops harvested out-of-state and entering the state in interstate commerce must be maintained and presented upon request.

King Mackerel (Kingfish)

King mackerel are divided into two separate fisheries: the Atlantic fishery and the Gulf-Atlantic fishery. Bag limits vary by fishery, region, and season.

The boundaries between the Atlantic and Gulf-Atlantic fisheries shift between the summer and winter seasons. During the summer season (April 1 - Oct. 31), the Atlantic Fishery includes all Atlantic and Monroe County waters and the Gulf-Atlantic fishery includes all Gulf waters north of the Collier/Monroe County line.

During the winter season (Nov. 1 - March 31), the Atlantic fishery includes only Atlantic waters north of the Volusia/Flagler County line and the Gulf-Atlantic Fishery includes all Atlantic waters south of the

Volusia/Flagler County line and all Gulf waters east of the Alabama/Florida border.

In both the Atlantic and Gulf-Atlantic fisheries, the trip limit for the commercial harvest of king mackerel in state waters is reduced or closed in response to federal trip limit reductions and closures.

King mackerel must be at least 24 inches in fork length to be harvested and a saltwater products license, a restricted species endorsement and a federal king mackerel permit must be held to harvest king mackerel commercially.

Colored areas in the vessel/trip limits chart correspond to colored area in the maps.

King Mackerel Vessel/Trip Limits:

Nassau, Duval, St. Johns, and Flagler counties

From April 1 until the EEZ closes: 3,500 lbs. daily vessel limit applies

From the date of the EEZ closure thru March 31: Recreational limit

Volusia County

From April 1 until the EEZ closes:	3,500 lbs. daily vessel limit		
From the date of the EEZ closure thru Oct. 31:	Recreational limit		
From Nov. 1 until the FF7 closes:	50 fish daily vessel limit		

From date of the EEZ closure thru March 31: Commercial harvest prohibited

Brevard, Indian River, St. Lucie, Martin, Palm Beach, Broward, and Miami/Dade counties

From April 1 until the EEZ closes:	75 fish daily vessel limit
From the date of the EEZ closure thru Oct. 31:	Recreational limit
From Nov. 1, until the EEZ closes:	50 fish daily vessel limit
E	

Monroe County

From April 1 until the EEZ closes:	1,250 lbs. daily vessel limit
From the date of the EEZ closure thru Oct. 31:	Recreational limit
From Nov. 1 until the EEZ bag limit is reduced:	1,250 lbs. daily vessel limit
From the date of the bag limit reduction until EEZ closes:	500 lbs. daily vessel limit
From EEZ closure thru March 31:	Commercial harvest prohibited

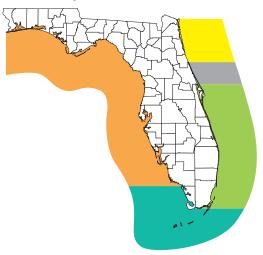
All Gulf coast counties except Monroe County

From July 1 until the vessel limit is reduced to 500 lbs.: 1,250 lbs. daily vessel limit

From the date of the vessel limit reduction until the EEZ closes: 500 lb. daily vessel limit


From the date of the EEZ closure thru June 30: Commercial harvest prohibited

April 1 - October 31



November 1 - March 31





Spanish Mackerel


The commercial Spanish mackerel fishery is divided into Eastern and Western regions. The boundary separating the regions is 25°20.4′ N. Latitude, (a line directly east from the Miami/Dade/Monroe County border to the edge of the EEZ). All Atlantic waters north of the boundary line comprise the Eastern Region. All Atlantic waters south of the boundary line and all state waters and adjacent federal waters in the Gulf comprise the Western Region. Although the trip limit for the commercial harvest of Spanish mackerel is reduced in response to federal trip limit reductions and closures, there is no closed season for the commercial harvest of Spanish mackerel in state waters. Transfer of fish between vessels is prohibited in the Eastern Region.

Spanish Mackerel Vessel/Trip Limits:	
Eastern	
From April 1 to Nov. 30:	3,500 lbs. daily vessel limit
From Dec. 1 until the EEZ closes to unlimited harvest -	
Mon Fri.:	3,500 lbs. daily vessel limit
Sat. and Sun.:	1,500 lbs. daily vessel limit
From date closure to unlimited harvest until EEZ closes:	1,500 lbs. daily vessel limit
From the date of closure until March 31:	500 lbs.
Western	
From April 1 until the EEZ closes:	Unlimited harvest
From the date the EEZ closes until Mar. 31	500 lbs. daily vessel limit

Mullet Regulations

Striped (black) and silver (white, fantail, or redeye) mullet are designated as "Restricted Species".

The minimum size limit for striped mullet is 11 inches (fork length), with an allowance for a quantity of undersized mullet not to exceed 10



percent of the total weight of all striped mullet possessed. Fork length is measured from the tip of the snout to the fork of the tail.

The use of any gear other than cast nets (no more than 14 feet long, and no more than two per vessel), beach or haul seines (no larger than 500 square feet, and no more than two may be fished per vessel), hook and line gear; and by spearing is prohibited. Spearfishing is prohibited in fresh water. Simultaneous possession of any mullet species in excess of the recreational bag limit and any gill or entangling net is prohibited. This prohibition applies to mullet and gill nets in separate vessels or vehicles that are operated in coordination with one another, including towed vessels. Sale of mullet harvested with illegal gear is prohibited.

Mullet Bag Limits & Closures

	ın	

Area Regional Bag Limits and Closures

Statewide Harvest is prohibited seaward of the 3-mile line (Gulf and Atlantic) and seaward of the Everglades National Park line in Florida Bay.

Striped Mullet Only

ourped municipality	
Area*	Regional Bag Limits and Closures
Pinellas County (Tampa Bay) - Riveria Bay and Bayou Grande (Papy's Bayou), Placido Bayou (Smack's Bayou), Snell Isle Harbour, and Coffee Pot Bayou, and certain connecting areas of Tampa Bay, and areas of Tampa Bay between the municipal pier head to just north of the southern tip of Weedon Island.	Oct 1 - Jan. 31 - 5 mullet per person or per vessel per day, whichever is more restrictive.
Manatee County - Manatee River upstream of a line from the eastern side of the mouth of Warner's Bayou northeasterly to the eastern side of the mouth of Tierra Ciea Cutoff.	Nov. 1 - Jan. 31 - 50 mullet per person per day or per vessel, whichever is more restrictive.
Charlotte County - Peace River upstream of a line from Mangrove Point running northwesterly through the northeastern most point of Locust Point to the shoreline in the body of water known as Myakka Cutoff. Coral Creek upstream of its mouth on Gasparilla Sound.	Nov. 1 - Jan. 31 - 50 mullet per person or per vessel per day, whichever is more restrictive.
Charlotte County - Punta Gorda area.	Nov. 1 thru the end of February, closed nightly 6 p.m. to 6 a.m. Possession is prohibited during the nightly closure.

^{*} Refer to official area descriptions in the Mullet Rule.

Silver Mullet Only	
Area*	Regional Bag Limits and Closures
All Atlantic waters north of the Miami/Dade/Monroe County line.	During February, commercial harvest prohibited.
Statewide	Weekend Closure - July 1 - Jan. 31 commercial harvest prohibited 12:01 a.m. Sat. morning to 12:01 a.m. Mon. morning. Mullet
	harvested under the recreational bag limit during the weekend closure may not be sold or purchased.

^{*} Refer to official area descriptions in the Mullet Rule 68B-39, F.A.C.

Blue Crab Regulations


The blue crab effort management plan for the commercial blue crab fishery limits both the number of fishermen and traps in the blue crab fishery. A hard crab endorsement (VH, VN), soft crab (VS) and a blue crab incidental take (VI) endorsement can be associated with either an individual or vessel SPL. The cost of a blue crab endorsement fee is \$125 for a hard shell endorsement, \$125 for a soft shell endorsement and \$25 for the incidental take endorsement. Endorsements must be renewed by September 30. From these endorsement fees, \$25 is dedicated to the trap retrieval program with the retrieval fee waived for up to 5 traps retrieved during trap retrieval. Traps retrieved during closed season by FWC will be assessed a retrieval fee of \$10 per trap. Commission issued blue crab trap tags will be required on blue crab traps an annual fee of 50 cents per trap tag and can be ordered in increments of 50. Leasing or renting of endorsements, tags or traps is prohibited. Blue crab endorsements will be transferable from May 1, through the end of February, but the buyer must purchase the endorsement and trap tags. The buyer must also work no fewer than 14 days fishing blue crab on the buyer's/endorsement holder's vessel and document this activity at the time of transfer. **Regualification:** Beginning with license year 2010/2011, the holder of a blue crab effort management endorsement must requalify for the endorsement number by documenting landings in at least one of the three previous license years. Each endorsement number will then be valid for three years from the date of requalification, but must still be renewed annually.

A hard crab (VH) endorsement is required to harvest commercial quantities of hard shell blue. A VH endorsement entitles the owner to fish up to 600 inshore blue crab traps, and an additional 400 traps offshore in the Gulf of Mexico, per endorsed SPL. A total of 150 soft crabs per endorsed SPL may be landed daily as bycatch. Fishermen can maintain as many as three shedding tanks without possessing a soft shell crab endorsement.

A **soft crab (VS) endorsement** is required to harvest commercial quantities of soft shell crabs. A VS endorsement allows up to 400 peeler traps to be fished and allows the holder to operate a blue crab shedding facility with greater than 3 shedding tanks. Entities with more than one qualifying SPL are entitled to receive up to 250 additional traps per additional endorsed SPL.

A hard crab (VN) endorsement is a nontransferable blue crab endorsement that allows the endorsement holder to deploy 100 hard shell blue crab traps in any state waters where blue crab traps are allowed. A total of 150 soft crabs per endorsed SPL may be landed daily as bycatch. Fishermen can maintain as many as three shedding tanks without possessing a soft crab endorsement. The nontransferable blue crab endorsement cannot be sold or other wise transferred. If the holder of a VN endorsement purchases a VH endorsement the non-transferrable endorsement shall be forfeited.

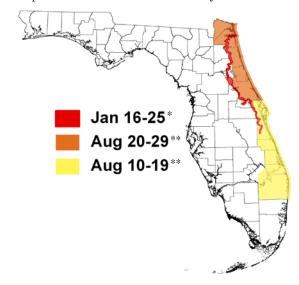
A **blue crab (VI) incidental take endorsement** allows persons possessing a valid stone crab endorsement or persons who can demonstrate landings of blue crabs as bycatch using legal shrimping gear, to harvest and sell up to 200 pounds of blue crabs as bycatch, provided the amount does not exceed 200 pounds of blue crabs per vessel per trip.



There are six regional closed seasons to the harvest of blue crabs with traps to help clean up Florida's waters. Traps that remain in the water will be removed and disposed of by FWC.

Blue crab closures that occur in even years:

- All waters of the St. Johns River system from Jan. 16–25*
- All other coastal waters from the Georgia/Florida state line south through Volusia County from Aug. 20–29**
- All waters of Brevard through Palm Beach counties from Aug. 10–19**
- * All waters of the St. Johns River, its associated lakes and tributaries from west of the St. Johns River's intersection with the Intracoastal Canal through and including Lake Hellen Blazes
- ** Except all waters of the St. Johns River system



Blue crab closures that occur in odd years:

- All waters of Broward through Pasco Counties from July 10–19
- All waters of Hernando through Wakulla Counties including all waters Ochlockonee River and Bay from July 20-29
- All waters of Franklin County to the Florida/Alabama state line from Jan. 5–14



Stone Crab Regulations

Size and bag limits, closed seasons and license requirements are found in the chart on pages 16-22. An SPL with a Restricted Species (RS) and Stone crab (X#) endorsement is required to commercially harvest and sell any stone crab. Only legal sized claws may be possessed, transported, or sold. Crabs must be kept alive and damp in containers that do not compress them until the claws can be removed. Transport of intact stone crabs or bodies is prohibited. Spears, grains, grabs, or hooks that can puncture or crush crabs are prohibited. Removal of claws from egg-bearing females is prohibited.

Trap certificates and tags are required for all stone crab traps. A valid tag must be securely attached to each trap. Stone crab trap specifications and trap, buoy, and vessel marking requirements apply. Traps, buoys, and vessels must display the X#. Traps must be constructed of wood, plastic, or wire and be no larger than two feet by two feet or a volume of 8 cubic feet with the entrance (throat) located on a horizontal side of wire traps and on the top of wood and plastic traps. Each plastic trap must have a degradable panel. Each wire trap must have at least three unobstructed escape rings (2 3/8" inside diameter) located on a vertical side of the trap as specified in rule. Refer to the official rules before building or buying traps. Traps may be worked during daylight hours only. Traps may be baited and placed in the water 10 days before the season begins. Stone crab traps are prohibited in all navigation channels of Inland Coastal Waterways or channels marked by the U.S. Army Corp of Engineers, USCG, state, county or local governments. Pulling another person's trap without express consent of the owner and FWC Law Enforcement is prohibited. Traps must be removed from the water within 5 days after the end of the season.

Spiny Lobster (Crawfish) Regulations

Size limits and closed seasons are found in the "Basic Commercial Saltwater Fishing Regulations" chart on pages 16-22.

An SPL with a Restricted Species (RS) and Crawfish (C#) or (CD#) endorsement is required to commercially harvest and sell any spiny lobster.

Additional requirements apply to harvest by diving and with traps.

Spiny lobster retained as an incidental bycatch in a net or trawl other than a hand-held net may not exceed five percent of the total whole weight of all species possessed (all license requirements apply). Spiny lobster may only be sold by or purchased from persons who hold the required licenses and endorsements. A federal permit is required to possess "wrung" tails in or on state waters. Tails must be at least 5 ½ inches in length (not including muscle tissue). Possession of undersized lobster is prohibited, except as provided for in the Spiny Lobster Trap Fishery section below. Undersized lobster may not be sold. Possession of any egg-bearing lobster is prohibited. Use of any device that could puncture or crush the lobster is prohibited.

The vessel limit for harvest with a bullynet is 250 lobster per vessel per day statewide.

Spiny Lobster Trap Fishery

Trap certificates and tags are required for all traps. A valid tag must be securely attached to each trap. Spiny lobster trap specifications and trap, buoy, and vessel marking requirements apply. Traps, buoys, and vessels must display the C#. Traps must be constructed of wood or plastic and be no larger than three feet by two feet by two feet or the volumetric equivalent (12 cubic feet) with the entrance (throat) located on top of the trap. Each plastic trap must have a degradable panel. Refer to the official rules before building or buying traps. Traps may be baited and placed in the water beginning Aug. 1. Traps may be worked during daylight hours only. Traps may not be placed within 100 feet of the intercoastal waterway or any bridge or seawall. Pulling another person's trap without the express written consent of the owner and FWC Law Enforcement is prohibited. Traps must be removed from the water by April 5 each year. Harvest is prohibited in designated areas of John Pennekamp Coral Reef State Park.

A person aboard a vessel with a C# and trap certificates may harvest and possess while on the water 50 undersized spiny lobster (shorts) and one short per trap aboard the boat. Shorts must be released alive and unharmed upon leaving trap lines (livewell specifications apply). The allowance for shorts applies to the trap fishery only and sale is prohibited.

Spiny Lobster Dive Fishery

All vessels used by persons commercially harvesting lobster by diving, scuba or snorkel must display the Commercial Dive Permit (CD#) on the vessel. A dive permit was issued to divers with trip ticket landings between July 1, 2000 and June 30, 2003. Trap certificates cannot be held by a person with a CD#. No dive permits will be issued, renewed or replaced except those that were active in 2004-05. Dive permits not renewed by September 30, of each year are forfeited to the FWC.

A 250 lobster per day vessel limit applies in Broward, Dade, Monroe, Collier and Lee counties and adjoining federal waters. Divers must permanently and conspicuously display a "divers down flag" placard on the vessel and affix the CD# to the diagonal stripe with 10" numbers visable from the air and 4" numbers visable from the water. Harvest from artificial habitat is prohibited. Divers must possess a carapace measuring device and measure lobster in the water. The use of bleach or chemical solutions or simultaneous possession of spiny lobster and any plastic container capable of ejecting liquid is prohibited. The recreational bag limit applies when diving at night.



Shellfish (Oysters, Clams & Mussels) Regulations

Shellfish may only be harvested from waters certified by the Department of Agriculture and Consumer Services (DACS) as open for harvest. The DACS is authorized to describe, open and temporarily close any shellfish harvesting area. Vessels used to harvest shellfish must have a portable or U.S. Coast Guard approved marine sanitation device with a holding tank and any through valve shut and fixed in a closed position. All vessels must have false bottoms and bulkheads fore and aft to prevent contact with bilge water. The presence of dogs or other animals on vessels is prohibited. Additional shellfish handling and area water quality requirements apply. Refer to Chapter 5-L, F.A.C.

Unauthorized harvest is prohibited within a distance of 25 feet from the lawfully marked lease boundaries or within the setback and access corridors within specifically designated high-density aquaculture lease areas and aquaculture lease areas and aquaculture use zones.

Oyster Regulations

Unless otherwise stated below the basic statewide bag limit and closed seasons and gear restrictions are listed in the chart on page 18.

A bag equals two five-gallon buckets, one ten-gallon bucket, or 60 lbs. of culled oysters in the shell. Undersized oysters must be culled immediately upon harvest and returned to the reef from which they were harvested. Undersized oysters may number no more than five percent (by count) of unattached oysters per bag and no more than 15 percent (by count) attached (such that separation would destroy either oyster) per bag. Vessels connected together, such as towing, may only claim one bag limit all together. Commercial and recreational harvest by any person during the same day is prohibited. Bycatch from trawling or dragging any gear over a public ovster bar should be returned to the water as closely as possible to the beds where taken and transport and sale of bycatch or oysters

taken intetenchenloly is prohibited. Wholesale and retail dealers may not sell oysters unless they are labeled and traceable to the point of harvest.

Upon leaving an area, harvesters must pass through a monitoring station when in operation. Harvest on leased parcels is subject to the established rules unless otherwise exempted by the approved lease provisions.

Harvest from public reefs is prohibited from July 1 – Sept. 30, except as provided below.

In Wakulla, Dixie, and Levy Counties, harvest is prohibited from June 1 – Aug. 31.

In Indian River County, harvest is prohibited within 75 feet of the shoreline of the Indian River, any canal bank, or any privately owned submerged lands, or dock without written permission of the owner. In Volusia County, oysters harvested from an approved public bar may not be stockpiled onto a lease.

Oyster Harvesting In Apalachicola Bay* the following seasonal bag limits and closures apply:					
Season	Closed days/Areas/Bag limit				
June 1 - Aug. 31	Harvest is prohibited on Fridays and Saturdays. Harvest is allowed only in areas referenced in paragraph 5L – 1.003(1) Table 2 of the DACS Comprehensive Shellfish Control Code.				
July 1 - Sept. 30	20 Bags per person per day or vessel, which ever is less.				
Sept. 1 - Nov. 15	Harvest is prohibited on Saturdays or Sundays.				
Oct 1 - June 30	20 bags per person per day.				
Nov. 16 - May 31	Harvest is allowed any day of the week, except upon notice of DACS, harvest will be prohibited on Saturdays and Sundays.				

^{*}Apalachicola Bay includes St. George Sound, East Bay, Apalachicola Bay, and St. Vincent Sound and their canals, channels, rivers, and creeks; and Indian Lagoon and its canals, channels, rivers, and creeks.





Hard Clam Regulations

Unless otherwise stated below, the basic statewide clam size and bag limits, closed season and gear restrictions are listed in the chart on page16. Clams may only be harvested from waters certified by DACS as open for harvest.

There is a three percent (by count) per bag allowance for undersized clams. The possession of unsorted clams aboard vessels underway is prohibited. Harvest is prohibited between one-half hour after sunset and one-half hour before sunrise (this restriction does not apply to properly permitted dredge operations).

Vessel engines must be turned off during manual use of gear. Use of rakes, dredges, or mechanical devices is prohibited in grass beds and pulling such gear under power is prohibited except under a Special Activity License. Vessels must be equipped with shades to shield clams from the sun and cull boards or racks with unobstructed clear space to allow undersized clams to fall through. Undersized

clams must be immediately returned alive to the place where taken.

In Apalachicola Bay, clams may only be harvested by hand, diving, swimming, or leaning from vessels, wading, and by tongs. The use of a dredge is prohibited. In Brevard County, divers must be certified. Harvest is prohibited within 75 feet of the Indian River or Banana River shoreline abutting property that is used for residential purposes or within 75 feet of any canal bank.

"Marine Life" Regulations (Tropical/Ornamentals) more information on page 23

Marine Life - Fish*		
Species	Remarks/Bag Limits	Size Limits (total length unless otherwise noted)
Angelfish▲	75 per person per day or 150 per vessel per day,	Gray, French Angelfish: 1 1/2 -8" slot limit
	whichever is less	Blue, Queen Angelfish: 1 3/4 -8" slot limit
		Rock Beauty: 2-5" slot limit
Butterflyfish▲	50 per day/100 per vessel**	1-4" slot limit
Filefish▲/Triggerfish▲	Except Gray and Ocean Triggerfish	
Gobies▲		Maximum size limit: 2"
Hamlets▲/Seabasses▲	Except reef fish† and Longtail Bass	
Jawfish▲		Maximum size limit: 4"
Parrotfish▲		Maximum size limit: 12"
Porkfish	75 per day/150 per vessel**	Minimum size limit: 1 1/2"
Pufferfish▲, Burrfish▲,	Includes Sharpnose Pufferfish, Striped Burrfish,	
Balloonfish▲, Porcupinefish▲	Spotted Burrfish, Balloonfish, Porcupinefish	
Seahorses▲	400 dwarf seahorses per person or per vessel per day,	
	whichever is less	
Tangs▲ and Surgeonfish▲		Maximum size limit (fork length): 9"
Wrasse▲/Hogfish▲/Razorfish	Except Hogfish snapper; Spanish, Cuban Hogfish: 50	Spanish Hogfish: 2-8" slot limit
	of each per day/100 total combined per vessel**	Cuban Hogfish: 3-8" slot limit

Species	Remarks/Bag Limits =
Anemones	Giant Caribbean anemone (Condylactis spp): 200 per day/400 per vessel***; Corallimorphs: 100 per day/200 per vessel** Zoanthids: 1 gallon per day/2 gallons per vessel**; Corallimorphs and Zoanthids: must be harvested with a flexible blade no wider than 2". Corallimorphs harvested as single polyps only.
Corals, Hard (Stony)	Harvest prohibited
Corals, Soft (Octocorals)	Harvest of attached substrate within 1" of octocoral base is permitted; harvest closes in response to federal octocoral closures
Crab, Emerald (Green Clinging)	400 per person or per vessel per day, whichever is less
Crab, Hermit	Except Land Hermit Crabs; Scarlet reef hermit (Paguristes cadenati): 1 quart per day/2 quarts per vessel**; Blue-legged/tricolor hermit crabs (Clibanarius tricolor): 1 quart per day/per vessel, whichever is less
Live Rock	Aquaculture only; live rock lease and/or state and/or federal permits required
Octopods	Except Common Octopus
Sea Fans	Harvest of Venus Sea Fan and Common (Purple) Sea Fan prohibited
Siphonophores/Hydroids	Harvest of Fire Coral prohibited
Sponges	Except Sheepswool, Yellow, Grass, Glove, Finger, Wire, Reef, and Velvet Sponges; harvest of substrate within 1" of base permitted north and west of the southernmost point of Egmont Key, no substrate allowed south of Egmont Key
Starfish	Harvest of Bahama Starfish (Cushion Sea Star) prohibited
Starsnails (Lithopoma americanum, Lithompoma tectum, Astralium phoebium)	One gallon per day/ 2 gallons per vessel**
Urchins	Except Sand Dollars & Sea Biscuits; harvest of Longspine Urchin prohibited

- *MLD or MLN required for use and possession of quinaldine used to harvest tropical fish (Special Activity License also required).
- MLB endorsement holders using gears other than those listed in 68B-42.007 F.A.C.: 20 total marine life finfish per day.
- ▲Collection prohibited in John Pennekamp Coral Reef State Park. See Chapter 68B-5 F.A.C. for other prohibited species including Bigeyes, Bonnetmouths, Congers, Dragonets, Goatfishes, Muraenesocids, Pikeblennies, Sand Stargazers, Scorpionfish, Sea chubs, False Morays, Soles, Spaghetti Eels, Squirrelfishes, Stargazers, Threadfins, and Tonguefishes. Collection of most fish species less than 8 inches total length is prohibited within John Pennekamp Coral Reef State Park unless a minimum size limit is otherwise established by rule or law.
- **Bag limit is per unique SPL number with a marine life endorsement; vessel possession limit is per vessel with two or more unique SPL numbers with marine life endorsements aboard.
- †Such as groupers, snappers, sea bass, and amberjacks. Must abide by regulations for these species on page 8-9.

***Bag limit is per unique SPL number with unique marine life endorsement; vessel possession limit is per vessel with two or more unique SPL numbers with unique marine life endorsements aboard.

Other Marine Life fish include*■: Basslets▲, Batfish▲, Blackbar Soldierfish▲, Blennies▲, Brotulas (Black and Key), Cardinalfish▲, Clingfish▲, Cornetfish▲, Damselfish▲, Eels (Moray and Snake) ▲, Frogfish▲, Hawkfish▲, High-hat▲/Jackknife-fish▲/Spotted Drum▲/Cubbyu▲, Pipefish▲, Reef Croakers▲, Sleepers, Yellow Stingray, Sweepers▲, Toadfish▲, Trumpetfish▲, and Trunkfish▲/Cowfish▲

Other Marine Life invertebrates include: Brittlestars, Decorator (Furcate Spider) Crab, False Arrow Crab, Nimble Spray (Urchin) Crab, Red Mithrax Crab, Red Ridged Clinging Crab, Spotted Porcelain Crab, Yellowline Arrow Crab, Fileclams, Upside-down Jellyfish, Nudibranchs/Sea Slugs, Sea Cucumbers, Sea Lilies, Cleaner/Peppermint Shrimp, Coral Shrimp, Snapping Shrimp, Nassarius Snails, Featherduster Worms, and Calcareous Tube Worms.

Marine Life plants include: Coralline red algae, Caulerpa, Halimeda/Mermaid's Fan/Mermaid's Shaving Brush

Basic Commercial Fishes Regulation Chart Trip Limit/ Bag Limit Closed **Size Limit Species & Area Other Regulations** Season **Baitfish** None None None Local baitfish restrictions apply. Ballyhoo (halfbeaks, balao, and None See page 22 *Lampara Net Endorsement (L) and/or Purse Seine (PS) silver stripe halfbeaks) endorsement may be required. Allowable gear: Cast net, hook and line, landing or dip net, lampara net. Use of a lampara net prohibited Aug. 1 - Aug. 31. Prohibition applies to state and federal waters. License requirements and bag limits are determined by the method of harvest and gear used. p. 22 14" - 24" TL 500 lbs. per person None *RS required. Prohibition on multiple or snatch hook applies Black Drum ▲ † or per vessel per day, to state and federal waters. Maximum size limit applies to whichever is less. sale. Bag limit applies regardless of the possession or use of additional vessels. Harvest prohibited in John Pennekamp Coral Reef State Park. 5" **Blue Crab** Regional (VH,VS,VN) and*RS required. Gear and harvest specifications p. 12 and size and bag limits differ for the various fishery segments (bycatch, peeler crabs, or live bait). 12" FL Atlantic north of Monroe Bluefish A None *RS required. Limits and gear restrictions apply in state and County - 7,500 lbs. per federal waters of the Atlantic north of Monroe Co. Nets must be vessel per day. Other tended. May set no more than 1 net per vessel. No more than state and federal waters 2 nets may be on a vessel, unless nets differ by 1/4" mesh size - None. and 25 meshes in depth. Nets may not be soaked more than 1 hr. Specific gear restrictions and net marking requirements apply to nets other than purse seines. In Atlantic waters, nets must be no more than 600 yards long (connected or unconnected) with stretched mesh size no less than 3 inches. Size limit applies to sale of fish. **Blue Land Crab** None 20 crabs per person July 1 -Allowable gear: by hand or landing or dip net Use of bleach Oct. 31 or other chemical solutions prohibited. Harvest from road or possession limit. right-of-way or state park prohibited. Prohibitions do not apply to imported crabs. Possession, stripping, purchase, and sale of eggbearing crabs prohibited. Sorted - None. None Clams. Hard 1" thickness Allowable gear: use of feet, hands, rakes, tongs. Rakes and Unsorted tongs with more than 7/8" space between teeth or bars or across hinge 1 bushel per vessel. dividers in basket prohibited. Wire or net may not be used in basket of manual rakes and tongs. A Brevard County Clam License is required to harvest hard clams in Brevard County. See: Hard Clam Regulations on p. 14.



Species & Area	Size Limit	Trip Limit/ Bag Limit	Closed Season	Other Regulations
Cobia (Ling)	33" FL	2 fish per person per day, maximum of 6 per vessel.	None	*RS required. May not possess a recreational bag limit and a commercial bag limit at the same time. Size limit applies to sale.
Dolphin A	20" FL	Directed harvest - None. Incidental bycatch - 10 fish per person.	None	*FP & RS required. FP for Atlantic. Allowable gear: hook and line, longline gear (federal waters only), and spearing. Size limit applies to purchase and sale of fish.
Eels other than moray and snake eels	None	None	None	"Marine Life" regulations p. 15 apply to moray and snake eels. Harvest of spaghetti eels is prohibited in John Pennekamp Coral Reef State Park.
Flounder - Gulf, southern, summer, fringed ▲ †	12"TL	Incidental bycatch - 50 lbs. shrimp trawls	None	*RS required. Allowable gear: beach or haul seine, cast net, hook and line, and spearing. In Volusia County, spearing with barbed spear having more than 3 prongs prohibited. Size limit applies to sale of fish.
Groupers A		See: "Reef Fish" Regulations. pgs. 7 & 8		See: "Reef Fish" Regulations. pgs. 7 & 8
Herring (blueback and river herring)	None	None	None	Allowable gear: hook and line only. Spearing prohibited.
Hogfish A	12" FL	None	None	Size limit applies to imported fish
Horseshoe Crab	None	25 crab per person per day or 100 per person per day w/ ML#	None	Allowable gear: by hand or gig. Limits extend to docks, piers, bridges, beaches and adjacent fishing sites. A biomedical collection permit is required for collecting blood (crabs must be released alive in the area where collected).
Jacks (Amberjacks) 🛦		See: "Reef Fish" Regulations. p. 8		See: "Reef Fish" Regulations on p. 8

Species & Area	Size Limit	Trip Limit/ Bag Limit	Closed Season	Other Regulations
Jellyfish	None	None	None	Harvest with gear other than a cast net with a radius of no more than 12.5', a beach or haul seine, a paired trawl with a stretched mesh size no less than 3 1/2" in the wing and 1 1/2" in the bag, no more than 2 wing nets with a perimeter no greater than 40 feet and a mesh size no less than 3 1/2", or more than 2 dip nets is prohibited.
Lobster, Slipper	None	None	None	Possession of eggbearing lobster prohibited. Possession prohibited in designated area of John Pennekamp Coral Reef State Park.
Lobster, Spiny	3" carapace (head) 5 1/2" tail	Trap fishery - None Bully Net - 250 lobster vessel limit. Dive Fishery - 250 lobster vessel limit.	April 1 - Aug. 5	*RS, C# required. CD# required for divers. Allowable gear: by diving, traps, hand-held net, hoop net (diameter no longer than 10'), or bully net (diameter no larger than 3'). Specific restrictions and requirements depend on the method of harvest. See: Spiny Lobster Regulations on page 13
Mackerel, King A	24" FL	See: King Mackerel Regulations. p. 10	Regional	*RS, FP required for commercial harvest in federal waters and to exceed the recreational bag limit in state waters. Allowable Gear: Atlantic fishery - hook and line and spearing.
Mackerel, Spanish A	12" FL	See: Spanish Mackerel Regulations. p. 11	Regional	*RS required. Allowable Gear: beach or haul seine, cast net, hook and line, or by spearing.
Mullet, Silver (white, fantail, or redeye)	None	See: Mullet Regulations on page 11	Regional	*RS required.
Mullet, Striped (black)	11" FL w/ a 10% allowance by weight for undersize fish	See: Mullet Regulations on page 11	Regional	*RS required.
Oysters	3" in greatest dimension.	20 bags per person or vessel per day, whichever is less. Additional regional limits apply. See: Oyster Regulations. p. 14	Regional	*AP required in Apalachicola Bay. Allowable gear: by hand, diving, swimming, or leaning from vessels, wading, and by tongs. Use and possession dredges or other mechanical devices is prohibited over beds. Harvest is prohibited between sunset or the posted daily closing time and sunrise. Local and regional restrictions and bag limits apply.

Species & Area	Size Limit	Trip Limit/ Bag Limit	Closed Season	Other Regulations
Permit A †	Not less than 11" or more than 20" FL	100 Incidental bycatch, Only incidental bycatch allowed outside SPZ when fishing with nets targeting other species in federal waters.		SPZ- Special Permit Zone, which includes all state and federal waters south of a line running due east from Cape Florida and south of a line running due west from Cape Sable. See p. 9
Pompano A †	11" - 20" FL	Florida pompano without endorsement - Direct harvest: 250 pompano trip limit Florida pompano with pompano endorsement in PEZ - Unlimited		Must have Pompano endorsement to use gill and entangling nets in the PEZ (Federal waters between Hurricane pass and Cape Sable in the Gulf). Must transit all harvested fish directly through state waters to land without stopping and must be landed within the PEZ. See p. 9
Pompano, African · †	24" FL	2 per person or per vessel whichever is less		State waters: hook and line only; Federal waters: Hook and line and spearing No spearing in state waters See p. 9
Red Porgy A	14" TL	50 lbs. daily vessel limit (Atlantic)	Jan 1 - April 30	Atlantic Ocean, a person harvesting other species for commercial purposes during the closure may harvest and possess three red porgy. During this closed season, the purchase, sale, or exchange of any red porgy harvested from state waters of the Atlantic Ocean is prohibited.
Scallops, Calico	None	250 individual meats per 1lb. sample.	None	Bycatch of other species prohibited. No person shall harvest calico scallops for commercial purposes within or without the waters of the state using any gear other than an otter trawl 68B-53.003
Shad (Alabama, American, hickory)	None	Aggregate bag limit of 10 American shad, Alabama shad, and hickory shad per day, nor possess at anytime more than 10 such fish.	None	Allowable gear: hook and line only. Spearing prohibited.
Sharks	None	1 shark per person per day or 2 sharks per vessel, whichever is less.	Federal closure applies in state waters.	*FP required. Spearing and filleting prohibited. Finning and removing heads prohibited in state waters. Purchase and sale of sharks landed after the closure date is prohibited. A federal permit is required for sale. Gear and license requirements apply when prohibited. Hook and line only in state waters. See: Prohibited Species on p. 9.
Sheepshead ▲ †	12" TL	Incidental bycatch - 50 lbs. shrimp trawls	None	*RS required. Allowable gear: beach or haul seine, cast net, hook and line, and spearing.

Species & Area	Size Limit	Trip Limit/ Bag Limit	Closed Season	Other Regulations
Seashells (Live Shellfish)	None	Manatee County - 2 shellfish of any single species per day. Lee County - Harvest Prohibited.	None	ML# required for the harvest of some species. See: "Marine Life" Regulations on pgs. 15 & 23. The term "Live Shellfish" includes mollusks and echinoderms such as clams, snails, starfish, brittle stars, urchins, sanddollars, etc. Manatee and Lee county prohibitions on harvest do not apply to shells that are empty when collected or to live oysters, hard clams, sunray venus clams, and coquinas.
Shrimp (Brown, Pinkspotted, Pink, White, Roughneck, Roughback, Seabob)	None	Food Shrimp - Regional. Live Shrimp - 5 gallons dead shrimp, heads on, except in NE Region, 1 gallon. 68B-31 F.A.C	Regional	*RS required; other licenses required in Tampa Bay and St. Johns River (TB#, DS#, LS#). Regional harvest and gear restrictions, size and bag limits, closed seasons, license requirements, and fishing gear limitations apply. Shrimp may not be harvested as live bait and food shrimp on the same trip. Turtle Excluder Device (TED) required on all otter and skimmer trawls, except single try net or roller from trawl. Otter and skimmer trawls must have bycatch reduction device (BRD) installed.
Shrimp, Other		See: "Marine Life" Regulations. pgs 15 and 23		See: "Marine Life" Regulations on pgs. 15 and 23.
Snappers A		See: "Reef Fish" Regulations. pgs. 7 & 8		See: "Reef Fish" Regulations. pgs. 7 & 8.
Sponges, Commercial	5", wet, across the top.	None	None	*Q# required. Commercial sponges = sheepswool, yellow, grass, finger, wire, reef, and velvet sponges. Size limit = measurement in greatest dimension across the top of the sponge and applies to possession and sale within the state. Hooks must be 5" wide. Diving prohibited, except in the Big Bend & Southwest Florida areas.
Sponges, Others		See: "Marine Life" Regulations. pgs. 15 & 23		See: "Marine Life" Regulations on pgs 15 and 23.
Spotted Seatrout ▲ †	15" - 24" TL	75 fish per person per day or a vessel limit of 150 with two or more licensed fishermen are aboard	Regional see p. 23	*RS required. Allowable gear: cast net or hook and line. Spearing prohibited. Simultaneous possession of gill nets and seatrout is prohibited. Towing extra vessel to exceed bag limit is prohibited. Sale of seatrout inventory will be allowed for 30 days after the season closes



Species & Area	Size Limit	Trip Limit/ Bag Limit	Closed Season	Other Regulations
Stone Crab	2 3/4" claw	None Incidental bycatch - 5 gallons	May 16 - Oct. 14	*RS, X# or I# required. Landings limited to legal size claws measured by a straight line from the elbow to the tip of the lower immovable finger. Transport and sale of intact crabs prohibited. License, trap and harvest specifications apply. See: Stone Crab Regulations on page 13.
Swordfish	47" lower jaw FL with head attached or 29" cleithrum to keel length if head removed, or 33 lbs. dressed	None	None	*FP required for harvest and sale. Spearing prohibited. Size limits apply to fish damaged by shark bites. "Lower jaw FL" = a straight-line measurement from the tip of the lower jaw to the fork of the caudal fin. "Cleithrum to keel length" = a curved measurement from the point of the cleithrum that provides the measurement along the body contour to the anterior portion of the caudal keel. The cleithrum is the semicircular bony structure at the posterior edge of the gill opening. A dressed fish may have its head, viscera, and fins removed, but its backbone and remaining carcass must remain intact and not be halved, quartered or otherwise further reduced.
Triggerfish ,Gray A	14" FL	None	Closed July 1, 2012 federal waters- applies to both federal and state waters if you hold federal permit	Size limit applies to imported fish
Triggerfish, Ocean	None	None	None	Harvest prohibited in John Pennekamp Coral Reef State Park.
Triggerfish, Other		See: "Marine Life" Regulations. pgs. 15 and 23		See: "Marine Life" Regulations on pgs. 15 and 23.
Tripletail ▲ †	15"TL	10 per person per day or per vessel, whichever is less. Incidental bycatch - 2 per person per day or per vessel, whichever is less.	None	*RS required. Allowable gear: hook and line. Spearing prohibited. Size limit applies to sale of fish.

Species & Area	Size Limit	Trip Limit/ Bag Limit	Closed Season	Other Regulations
Tropical Ornamentals		See: "Marine Life" Regulations. pgs. 15 and 23		See: "Marine Life" Regulations on pgs. 15 and 23
Wahoo A	None	500 lb. Commercial Daily Limit	None	*RS & FP required on the Atlantic coast.
Weakfish (gray seatrout or yellow-mouth trout) ▲	12"TL	None	None	Spearing is prohibited. Size limit applies to sale of fish.

Chart Key

- Must remain in whole condition until landed ashore (head & tail intact)
- † Harvest prohibited by or with the use of any multiple hook in conjunction with live or dead natural bait or any snatch hook.
- **TL** = total length measure; Tip of snout to tip of tail.
- **FL** = fork length measure; Tip of snout to fork of tail.
- * A Saltwater Products License (SPL) is required for commercial harvest and sale of all saltwater products. Additional Licenses, Permits, and Endorsements may also be required. See: Commercial Saltwater Fishing License Requirements
- **AP** = Dept. of Agriculture and Consumer Services Apalachicola Bay Oyster harvesting license.

- **C#** = crawfish endorsement required.
- **CD#**= commercial dive permit required to harvest spiny lobster for commercial purposes by diving.
- **DS#/LS#** = in St. Johns River, food shrimp or live shrimp production license required (moratorium in place for DS).
- **FP** = federal permit.
- # = incidental catch endorsement required to sell up to 5 gallons of stone crab claws harvested in lawful commercial blue crab and spiny lobster traps by persons who hold a C# and/or V# and no X#.
- **L#** = lampara net endorsement required to harvest more than 10 gallons of Ballyhoo per vessel per day.

- **MLD#, MLB#, MLN#**= marine life endorsement required to species designated as "Marine Life" including "Live Shellfish" species such as urchins, starfish, starsnails, sanddollars.
- P# = pompano endorsment applies to Cape Sable-Hurricane Pass area federal gill net fishery only.
- **Q#** = sponge endorsement.
- **RS** = restricted species endorsement.
- **TB#**= in Tampa Bay, food shrimp production license required (moratorium in place).
- VH#, VS#, VN#, VI# = blue crab endorsements required to sell or harvest blue crab, harvest in commercial quantities, or harvest with more than 5 traps.
- **X#** = stone crab endorsement.

Ballyhoo Regulations

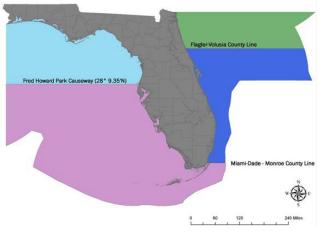
Ballyhoo (halfbeaks, balao, and silver stripe halfbeaks) License Requirements and Bag Limits by Method of Harvest and Gear Used:


and Gear Used:			
Harvest Method	Gear Used	License Requirements	Bag Limit
Directed harvest	Cast net, hook and line gear, landing or dip net.	Saltwater Products License (SPL)	5 gallons fish per person per day or per vessel.
Directed harvest	Lampara net.	SPL, with both Purse Seine (PS) and Lampara Net (L) endorsements.	10 boxes of fish per vessel (limit one trip per day). ‡
Incidental bycatch	Purse seine or lampara net.	SPL, PS	10 gallons per person per day or per vessel.
Incidental bycatch	All other gear.	SPL	5 gallons fish per person or per vessel per day.

[‡] Boxes must have rectangular or square sides, a base and lid with a dimension no larger than 4.25 feet by 2 feet (the volume equivalent of 17 feet³).

Seatrout

Current spotted seatrout regions:





Commercial Seatrout Regulations						
	Statewide	Seasons				
Slot limit	Slot Limit: 15-24 inches	Northeast Region	June 1-Nov. 30			
Daily harvest limit	75 fish per person per day or per vessel, whichever is less A commercial vessel limit of 150 with two or more licensed fishermen are aboard	Southeast Region	May 1- Sept. 30			
Allowable gear	Hook and line and cast net	Southwest and Northwest regions	June 1-0ct. 31			

^{*}NOTE: Sale and possession of seatrout inventory is allowed for 30 days after the season closes. All spotted seatrout inventory must be reported to the FWC on the Closed Season Spotted Seatrout Declaration and be submitted to the FWC by the seventh day after a regional closure. A copy must be kept at the place of business through the 30 days following a closure. After 30 days following a regional closure, no spotted seatrout may be possessed in a closed region.

Baitfish Regulations

Basic size and bag limits, closed seasons, license requirements, and gear allowances are listed on pages 6 and 7. All license requirements and general commercial fishing limitations apply to species harvested as baitfish. Local limitations also apply to the use of nets to harvest baitfish, such as herring, menhaden, or sardines, in waters off the coasts of Citrus, Hernando, Pasco, Pinellas, Hillsborough, Manatee, Charlotte, Collier, Lee and Sarasota counties. Contact the regional FWC Law Enforcement Office before using nets to commercially harvest baitfish. See: FWC Law Enforcement Regional Offices on page 3.

A National Marine Sanctuary Permit is required to harvest ballyhoo or herring in the Newfound Harbor Key, Cheeca Rocks, Eastern Dry Rocks, Hens and Chickens, Rock Key and Sand Key sanctuary preservation areas (SPAs). All bycatch other than ballyhoo, balao, halfbeaks, or herring must be returned to the water alive. Lampara nets are prohibited in the Florida Keys National Marine Sanctuary (FKNMS) Newfound Harbor Key SPA, and cast nets used in Newfound Harbor Key SPA can be no greater than 500 square feet in area (12'7" radius). Cast nets and/or modified lampara nets that are no greater than 500 square feet in area may be used in the Sand Key, Rock Key, Eastern Dry Rocks, Hens and Chickens, and Cheeca Rocks SPAs. Contact with or disturbance of the seabed is prohibited in the SPAs. Harvest of baitfish by hook and line in the Newfound Harbor Key, Cheeca Rocks, Eastern Dry Rocks, Hens and Chickens, Rock Key and Sand Key SPAs is prohibited.

"Marine Life" Regulations (Tropical/Ornamentals) Marine Life Chart on Page 15

Florida's commercial marine life fishery involves harvest of live saltwater finfish, invertebrates and plants, primarily for the aquarium trade. These organisms are landed and sold alive to wholesalers, retailers and aquarium owners. An SPL with a Restricted Species (RS) and Marine Life tiered endorsement is required for harvest of marine life species listed in rule 68B-42, F.A.C.

Marine Life Transferable Dive (MLD)

Required to harvest commercial quantities of listed marine life species using allowable gears, including harvest by diving. Initially issued to applicants with a reported income of at least \$5000 from landings of marine life species or live rock during one of the license years between July 1, 1999 and June 30, 2003. The MLD is transferable to another person with an SPL & RS. Requalification for this endorsement begins in 2010/2011, based on prior years landings.

Marine Life Bycatch Endorsement (MLB)

Required to harvest commercial quantities of marine life as bycatch which does not include harvest by diving. For persons who collected marine life primarily as bycatch in other fisheries, with gear other than diving gear, and with reported sales of less than \$5000 during one of the qualifying years. The bycatch endorsement is also transferable.

Marine Life Non-Transferable Dive (MLN)

Required to harvest commercial quantities of marine life by diving using dive gear for persons who had less than \$5000 in marine life landings or held a state live rock lease or federal live rock permit during one of the qualifying years and wish to harvest by diving. This endorsement is only transferable to immediate family members in the event of death or disability.



Cummins Onan Quiet Diesel™ Series

The Cummins Onan brand is leading the way by offering the most innovative marine generator sets available, making boating simpler. Cummins Onan digital series generator sets, which include Quiet Diesel - QD™ models, give you smart power with user-friendly diagnostic information. Our self-monitoring system and flexible network communications bring you a new level of information for worry-free boating.

To speak with a Cummins Onan Marine Generator Sales Representative, please call 239-349-8205 or Visit us online at cumminspowersouth.com/marinegen.html to learn more.





Join the Conversation


Cummins **Onan**Marine Generators





For Additional Information Please Contact: Florida Fish and Wildlife Conservation Commission Division of Marine Fisheries Management 2590 Executive Center Circle East Suite 203 Berkley Building Tallahassee, Florida 32301 MyFWC.com

PRFRT. STD U.S. POSTAGE PAID TALLAHASSEE, FL PERMIT 20



4 LICENSES

6 DEFINITIONS

8 GENERA	L FISHING INFORMAT	ION
What to do When How to Measure a	nsYou Go FishingFishter Line	8 11
14 FRESHW	ATER FISHING	
Shared LA/TX Wa Additional Freshw Reptile & Amphib	reel & Size Limitsters Regulationsvater Fishing Infovfishing	16 17 18
20 SALTWA	TER FISHING	
	oneel & Size Limits	
25 OTHER R	ECREATIONAL ACTIV	ITIES
	npingbing	

Recreational Oystering......27

28 WMA & REFUGE REGULATIONS

30 BOATING SAFETY



Cover photo: Having fun at the LDWF Louisiana Saltwater Series

LDWF SEASON DATE INFORMATION HOTLINE

1-800-256-2749 24 hours a day 7 days a week

DISCLAIMER

This publication is not an official copy of the laws in effect and should not be utilized or relied upon as such. It does represent an attempt by the publisher to present, as a public service, a partial summary of some of the laws in effect at the time of the printing of this publication. Substantive changes to the law may very well occur following the printing of this publication. For these reasons, the accuracy of the information contained within this publication cannot be guaranteed and the reader is cautioned that it is his responsibility to apprise himself of the laws in effect at any given time. These laws include those contained within the Louisiana Revised Statutes, particularly Title 56, the official regulations of the Louisiana Wildlife and Fisheries Commission, federal laws, and any local or parish ordinances. State laws can be viewed on the legislative website: www.legis.state.la.us/.

Fishing regulations on state Wildlife Management Areas and Refuges may differ from those contained in this pamphlet. Consult the Wildlife Management Area Regulations portion of this pamphlet or contact the nearest Department office for WMA regulations.



LOUISIANA DEPARTMENT OF WILDLIFE & FISHERIES

P.O. Box 98000 2000 Quail Drive Baton Rouge, LA 70898 225-765-2800

Bobby Jindal, Governor Robert J. Barham, Secretary

Lois Azzarello, *Undersecretary* Jimmy Anthony, *Assistant Secretary* Randy Pausina, *Assistant Secretary*

DIVISION ADMINISTRATORS

Kenneth Ribbeck, Wildlife
Bob Love, Coastal & Non-game Resources
Joe Shepard, Fisheries
Winton Vidrine, Enforcement

WILDLIFE AND FISHERIES COMMISSION

Stephen W. Sagrera, Chairman
Patrick C. Morrow
Stephen J. Oats
Ann L. Taylor
Ronald Graham
Michael C. Voisin
Billy Broussard

For updated information and the latest regulations visit us online at www.wlf.louisiana.gov.

HELP STOP POACHING

REPORT GAME VIOLATIONS

Operation Game Thief 1-800-442-2511 24 hours a day - 7 days a week

This public document was published at a total cost of \$ 18,430. 300,000 copies of this public document were published in the first printing at a cost of \$ 18,430. This document was published by the Louisiana Department of Wildlife and Fisheries, 2000 Quail Drive, Baton Rouge, LA to inform Louisiana residents and non-residents as to the rules and regulations governing the fishing resources of the State of Louisiana. This material was printed in accordance with the standards for printing by state agencies established pursuant to R.S. 43:31. Printing of this material was purchased in accordance with the provisions of Title 43 of the Louisiana Revised Statutes.

69

RECREATIONAL FISHING FEES			
	Resident	Non- Resident	
Basic Fishing Season	\$9.50	\$60.00	
Saltwater License (Basic Fishing required)	\$5.50	\$30.00	
Basic Fish Trip - 1 day		\$5.00	
Saltwater Trip - 1 day		\$17.50	
Hook and Line (cane pole)	\$2.50		
Charter Passenger License (3-day) 1	\$5.00	\$5.00	
Charter Skiff (3-day) ²		\$30.00	
LA Sportsman's Paradise License ³	\$100.00		
Senior Fish/Hunt ⁴	\$5.00		
Non-Resident Student Basic Fishing ⁵		\$9.50	
NR Student Saltwater Fishing (Basic Fishing required) 5		\$5.50	
LA Disabled Basic Fishing ⁶	\$2.50		
LA Disabled Saltwater ⁶	\$2.50		
MILITARY			
Military Basic Fishing	\$9.50	\$9.50	
Military Saltwater	\$5.50	\$5.50	
Resident LA National Guard Fish/Hunt	\$50.00		
FISHING GEAR			
Crab Traps (limit 10)	\$15.00	\$60.00	
Slat Traps (limit 5)	\$20.00	\$80.00	
Trawls - up to 16 feet	\$25.00	\$100.00	
Trawls - 16 feet to 25 feet	\$80.00	\$320.00	
Oyster Tong (per tong)	\$5.00	\$20.00	
Crawfish Traps (limit 35)	\$15.00	\$60.00	
Pipes/Drums (limit 5)	\$10.00	\$40.00	
Cans/Buckets (limit 5)	\$10.00	\$40.00	
Wire Nets (limit 5) 7	\$20.00	\$80.00	
Hoop Nets (limit 5) ⁷	\$20.00	\$80.00	
LIFETIME			
Lifetime Fishing - age 5-13	\$200.00		
Lifetime Fishing - age 14 and up	\$300.00		
Lifetime Hunt/Fish - age 0-4	\$200.00		
Lifetime Hunt/Fish - age 5-13	\$300.00		
Lifetime Hunt/Fish - age 14 and up	\$500.00		
NR Lifetime Hunt/Fish		\$3,000.00	
Lifetime Resident Senior Hunt/Fish (60 or older)	\$50.00		
Lifetime Fishing Gear	1	annual fee	
	l her ge	ar type	

Recreational fishing and hunting licenses may be purchased by phone toll-free at 1-888-765-2602 or online at www.la.wildlifelicense.com. Methods of payment are Visa or MasterCard. An authorization number for immediate use will be provided. A convenience fee is assessed.

Regulations of the U.S. Department of the Interior and U.S. Department of Commerce strictly prohibit unlawful discrimination in departmental federally assisted programs on the basis of race, color, national origin, age, or handicap. Any person who believes he or she has been discriminated against in any program, activity, or facility operated by a recipient of federal assistance should write to: Director, Office for Equal Opportunity, U.S. Department of the Interior, Washington D.C. 20240.

¹ Valid to fish from a charter vessel in saltwater areas of the state, with a licensed guide on board at all times.

² Valid to fish under the direction of a charter operation in a licensed charter skiff in saltwater areas of the state.

³ Sportsman's Paradise License: Includes Basic and Saltwater Fishing, Basic and Big Game Hunting, Bow, Primitive Firearms, Turkey, LA Duck and WMA Hunting Permit, and all recreational gear licenses (EXCEPT recreational trawls greater than 16 feet in length).

⁴ Senior Fish/Hunt License: Any resident born June 1, 1940 or later must obtain a senior fishing/hunting license to hunt or fish. This license is acceptable in place of a basic and saltwater fishing, basic hunting, big game, bow, primitive firearms, LA duck license, turkey stamp and WMA hunting permit. It does not include special gear such as trawls, crab traps, crawfish traps, hoop nets, etc.

⁵ NR Student: Applies to a nonresident who is enrolled as a full-time student at an accredited college or university that has a physical campus in Louisiana. Verification of full-time status on the Department form available at http://wlf.la.gov/licenses. Any person fishing under a "student license" must carry valid student I.D. card indicating current full time status while hunting or fishing

⁶ LA Disabled Fishing and Saltwater: See page 5.

⁷ Recreational wire and hoop nets shall be used only in the geographical areas of the state designated as freshwater (see page 13).

LICENSE DETAILS

RECREATIONAL LICENSES

About the License

- Recreational licenses are valid from the date of purchase, are available for purchase each June 1, and expire June 30 of the following year.
- To obtain licenses at resident rates, proof of residency is required.
 Valid forms of I.D. include:
 - · Louisiana driver's license
 - Louisiana ID card (issued by the Department of Public Safety)

Who Needs a License

Anglers 16 years of age or older who take or possess fish in Louisiana waters must possess a fishing license.

Who Does Not Need a License

- Children under the age of 16 do not need a fishing license (15 and under).
- Residents born before June 1, 1940 who have lived in Louisiana for one year prior to fishing are exempt from basic and saltwater licenses but MUST have appropriate gear licenses when using trawls, crab traps, slat traps, oyster tongs, crawfish traps, wire nets, hoop nets or any other legal fishing gear.

Fishing in Freshwater

Anglers fishing in freshwater must possess a basic fishing license.

Fishing in Saltwater

Title 56, Section 302.1.C.(1) requires that all recreational anglers fishing south of the "saltwater line" for saltwater species have in their possession a Louisiana saltwater angler's license IN ADDITION TO a basic Louisiana fishing license EXCEPT those persons otherwise exempted. All regulations apply regardless of where the fish is taken.

Activities that Require a License

A valid basic fishing license is required to possess fish in Louisiana waters OR to use the following:

- · Bow and arrow
- · A barbed or barbless spear
- Frog gig/catcher
- · Scuba gear
- Hook and Line (trot line)
- Cast net with a radius not to exceed 8 ft. 6 in.
- Crabbing on a refuge or Wildlife Management Area

Military Recreational Licenses for Active Military

- Active-duty members of the United States armed forces, including National Guard, are eligible to purchase annual licenses for the same fee that Louisiana residents pay for annual licenses.
- An active-duty military member's spouse and/or any dependents may also obtain a fishing license at the Louisiana resident rate.
- In order to obtain Louisiana resident rate licenses the active-duty member of the military, spouse or dependents must present a valid active duty military ID card at the time of the license purchase.
- A Louisiana resident who is a member of the Louisiana National Guard or any reserve component of the United States armed forces may purchase a combination license to hunt and fish for \$50. Information and applications are available at http://www.wlf.louisiana.gov/licenses or by calling 225-765-2887.

TEXAS/LOUISIANA RECIPROCAL

- 1. Louisiana and Texas residents who hold resident licenses from their resident state or who are exempted from holding resident licenses in their state may fish the border waters between Texas and Louisiana without additional licenses. Border waters include:
 - Caddo Lake
 - · Toledo Bend Reservoir
 - · Sabine River
 - Sabine Lake
 - Sabine Pass
- Louisiana residents who are 65
 years old or older may fish in
 Texas public waters (both freshwater and saltwater) as long as
 they possess valid Louisiana resident licenses and comply with
 Texas law.
- Louisiana residents born before June 1, 1940 are not required to have a license to fish border waters, only.
- 4. Louisiana residents who are 17 to 64 years of age must purchase Texas non-resident fishing license(s) when fishing in Texas, except when fishing in border waters.
- 5. Texas residents who are 65 years old or older may fish in Louisiana

- public water (both freshwater and saltwater) as long as they possess valid Texas resident license(s) and comply with Louisiana law.
- 6. Texas residents born before Sept. 1, 1930 must possess Texas resident fishing license(s) when fishing in Louisiana, except in the border waters.

DISABILITY LICENSES

- Resident veterans who have a permanent service-connected disability classification of 50 percent or more, and residents who are blind, paraplegic or multiple amputee can be issued recreational basic and saltwater fishing license(s) for free.
- Residents who are totally and permanently disabled and receiving federal social security disability benefits or disability retirement income from a retirement system whose members are exempt from social security pursuant to the Railroad Retirement Insurance Act or employees of the state or a political subdivision of the state that has not voluntarily agreed to participate in federal social security may qualify for reduced rate basic and saltwater fishing licenses. (This exemption does not apply to Supplemental Security Income benefits).
- Residents required to use one or more artificial limbs or permanent braces for mobility or a single amputee can be issued recreational basic and saltwater fishing licenses for free.
- As defined in R.S. 47:463.4(E), **Mobility impaired persons** that are bona fide residents of Louisiana, in possession of valid identification and over 60 years of age may use one legal slat trap and/or one hoop net not greater than 18x8 feet, without a license, for the purpose of catching catfish for home consumption.
- Applications for these licenses can be mailed to the Baton Rouge office or presented to the Baton Rouge office in person.
- Application forms and information are available at www.wlf.louisiana.gov/licenses or by contacting Sports License at 225-765-2887.

DEFINITIONS

- 1. **Angle:** to fish with rod, fishing pole or hook and line, with or without a reel.
- 2. Bait seine: a net measuring no more than 30 feet in length with a mesh size not exceeding 1/4-inch mesh bar, 1/2-inch mesh stretched, and operated solely by foot without any mechanical device, pulley or mechanical assistance whatsoever.
- 3. Bait species: all species of fish and other aquatic life utilized for bait.
- **4. Bandit gear:** vertical hook-and-line gear with rods attached to a vessel and with line retrieved with rods and with line retrieved by manual, electric or hydraulic reels. (Use prohibited in state waters)
- 5. Bona fide resident:
 - A. any person who has resided in this state continuously during the 12 months immediately prior to the date on which he applies for any license and who has manifested his intent to remain in this state by establishing Louisiana as his legal domicile, as demonstrated by compliance with all of the following, as applicable.
 - i. If registered to vote, he is registered to vote in Louisiana.
 - ii. If licensed to drive a motor vehicle, he is in possession of a valid Louisiana driver's license.
 - iii. If owning a motor vehicle located within Louisiana, he is in possession of a valid Louisiana registration for that vehicle.
 - iv. If earning an income, he has filed a Louisiana state income tax return and has complied with state income tax laws and regulations.
 - B. any person who possesses a resident license from any other state shall not qualify for a resident license in Louisiana.
- **6.** Can: a metal container of not more than 55-gallon capacity which is set for the purpose of taking fish.
- 7. Cast net: a light circular net of vegetable or synthetic materials and weighted around its perimeter that is thrown by hand over the water.
- **8. Crab dropnet:** any device constructed with vegetable, synthetic, or metal fibers and without flues or throat, attached to a wire frame that forms a net basket and is used for the purpose of taking crabs. This device shall be operated solely by hand and fished in a stationary, passive manner.
- **9. Crab trap:** a cube-shaped, device constructed of wire, no larger than 30 inches on any side, and with either a bait box or materials providing cover or shelter for peeler crabs. The entrance funnels must extend no further than seven inches into the inside of the trap, with the openings to the entrance funnels on the vertical wall of the trap such that the horizontal diameter of each opening is at least one and one-half times the vertical diameter of the opening.
- 10. Crawfish net: any device constructed with vegetable or synthetic material without flues or throats attached to a wire frame that forms a net basket and is used for the purpose of taking crawfish.
- 11. Crawfish trap: any device constructed of coated wire with the opening of the throats or flues not exceeding two inches and which is used for the express purpose of taking crawfish.
- 12. **Dip net:** a net, usually a deep mesh bag of vegetable or synthetic materials, on a fixed frame not to exceed three feet in diameter attached to a handle and held and worked exclusively by hand without any mechanical assistance and by no more than one individual.
- **13. Finfish:** (*noun*) any of numerous cold-blooded aquatic vertebrates that characteristically swim with fins, breathe with gills and are covered with skin or scales.
- **14.** Fish: (noun) all finfish, shellfish and crustaceans and all other species of aquatic life.
- **15. Fork length:** distance from tip of snout to midline of caudal fin. Used to measure some fish with deeply forked tails, such as amberjack.
- **16. Freshwater recreational fish:** any species of freshwater fish taken for recreational purposes.
- 17. Fyke net: any cone-shaped net of vegetable or synthetic fibers having throats or flues which are stretched over a series of rings or hoops to support the webbing, with vertical panels of net wings set obliquely on one or both sides of the mouth of the cone-shaped net.
- **18.** Game fish: all of the following species of freshwater and saltwater fish.
 - A. Freshwater game fish: largemouth bass (*Micropterus salmoides*), spotted bass (*Micropterus punctulatus*), shadow bass (*Ambloplites ariommus*), black or white crappie (*Pomoxis nigromaculatus*, *P. annularis*), white bass (*Morone chrysops*), yellow bass (*Morone mississippiensis*), striped bass (*Morone saxatilis*), hybrid striped bass (striped bass-white bass cross or striped bass-yellow bass cross) and any species of bream (*Lepomis sp.*).
 - **B.** Saltwater game fish: any sailfish (*Istiopharus platypterus*), blue marlin (*Makaira indica*), black marlin (*Makaira nigricans*), striped marlin (*Tetrapturus audax*), hatchet marlin (*Tetrapturus spp.*), white marlin (*Tetrapturus albidus*), and red drum (*Sciaenops ocellatus*).
- **19. Hook:** any curved or bent device attached to a line for the purpose of taking fish or alligator and consisting of not more than one eye and one shank with no more than three barbs.
- **20. Hoop net:** a cone-shaped net of vegetable or synthetic materials having throats or flues and which are stretched over a series of rings or hoops to support the webbing.
- 21. Landing net: means a net, usually a mesh bag of vegetable or synthetic material on a fixed frame attached to a handle held and operated by hand for the sole purpose of assisting in the landing of fish legally caught by other legal gear.

- 22. Lead or wing net: a panel of netting of any mesh size or length, with or without weights and floats, attached to one or both sides of the mouth of a cone-shaped net having flues or throats, and set so as to deflect or guide fish toward the mouth of the net.
- **23.** Licensee: any resident or nonresident lawful holder of an effective license duly issued under the authority of the department.
- **24.** Lower jaw fork length (LJFL): longest distance from tip of lower jaw to midline of caudal fin. Used to measure billfish such as marlin, swordfish and paddlefish.
- 25. Mesh size: the full measure of the mesh as found in use when measured as follows:
 - **A. Bar measure** is the length of the full bar stretched from the near side of one knot to the far side of the other after being tarred, treated or otherwise processed.
 - **B. Stretched measure** is the full stretched distance from the near side of one knot to the far side of the opposite knot diagonally across the mesh. This measurement shall not be applicable to weaved or woven nets commonly used for menhaden fishing.
 - C. In woven nets, stretched measure is the full stretched distance of the opening of the mesh; bar measure is one-half of stretched measure.
- **26. Monofilament:** a single untwisted synthetic filament.
- 27. Nonresident: any person who is not a bona fide resident as that term is defined by R.S. 56:8(69). See Bona fide resident.
- **28. Possess:** in its different tenses, the act of having in possession or control, keeping, detaining, restraining or holding as owner, or as agent, bailee or custodian for another. When possession of fish or other wildlife is prohibited, reference is made equally to such fish or other wildlife coming from without the state as to those taken within the state.
- **29. Recreational purposes:** a purpose other than deriving or attempting to derive an income of any kind from the harvest of fish. "Income" as used herein shall not include a prize or award offered as a prize in a fishing tournament.
- **30.** Reptiles and amphibians: native frogs, toads, turtles, snakes, lizards and salamanders.
- **31. Saltwater fish:** all species of finfish which normally inhabit the saline waters of the marine and estuarine environment for most of their life cycle.
- 32. Saltwater recreational fish: any species of saltwater fish taken for recreational purposes.
- **33. Shellfish:** an aquatic invertebrate species having a shell. These species include, but are not limited to, oysters, clams, crawfish, shrimp, crabs and other mollusks and crustaceans.
- **34. Slat trap:** any device, used solely for the capture of catfish, which is cylindrical, rectangular, or square in cross section configuration, constructed of slats forming the length of the trap, with at least one pair of slats spaced at least one inch apart from each other on at least three sides of the trap and which is no more than six feet in length, two feet in diameter or width and which has one or more cone-shaped throats, flues or entrances.
- **35. Slot limit:** protective size limits denoting that fish within the range, inclusive of stated measurements, must be returned to the water immediately.
- **36. Take:** in its different tenses, the attempt or act of hooking, pursuing, netting, capturing, snaring, trapping, shooting, hunting, wounding or killing by any means or device.
- 37. Test trawl: a trawl which is not more than 16 feet along the corkline or 20 feet along the headline or headrope.
- **38. Total length:** the longest measurable distance from the outermost portion of the snout lengthwise to the outermost portion of the caudal fin.
- **39. Transport:** in its different tenses, the act of shipping, attempting to ship, receiving or delivering for shipment, transporting, conveying, carrying or exporting by air, land or water, or by any means whatsoever.
- **40. Trawl:** any net, generally funnel-shaped, pulled through the water or along the bottom with otter boards to spread the mouth open while being fished. The term "trawl" also means and includes plumb staff beam trawls that do not exceed 16 feet, and that do not use otter boards but are held open laterally by a horizontal beam and vertically by two vertical beams (plumb staffs), and that are used while the vessel is under way.
- **41. Trigger:** any tension-loaded rubber band or spring device that contains several feet of line and a hook or hooks, which is baited and set, and which automatically hooks and plays a fish.
- 42. Wing net: see Lead net.
- **43. Wire net:** a cone-shaped net of vegetable or synthetic materials, with a mesh no less than one inch square or two inches stretched, having throats or flues and which is stretched over wire of five inch mesh or greater to support the webbing.

GENERAL FISHING REGULATIONS

ENFORCEMENT OFFICES

Have a specific question that you don't see answered here?
Call an enforcement office to speak with someone directly.

Baton Rouge	225-765-2999
Minden	318-371-3049
Monroe	318-343-2417
Alexandria	318-487-5634
Lake Charles	337-491-2580
Opelousas	337-948-0257
New Iberia	337-373-0032
Thibodaux	985-447-0821
New Orleans	504-284-2023

FISHING OFFSHORE

Ensuring you are fishing in the right places and for the right species in offshore waters is essential. Not sure where you can and can't fish or what you can fish for off the Louisiana coast in the Gulf of Mexico? Get the info directly from the federal agencies that regulate these offshore waters listed below. A federal recreational permit is also required for certain species; information on obtaining permits is available with the following Highly Migratory Species Divisions listed.

Gulf of Mexico Fishery Management Council

- www.GulfCouncil.org
- 1-888-833-1844

National Marine Fisheries Service, Southeast Regional Office

• 727-824-5305

National Marine Fisheries Service Highly Migratory Species Division (for tunas, billfishes, swordfish and sharks)

- www.nmfspermits.com
- 1-888-872-8862

SPECIES YOU CAN'T HARVEST

Some aquatic species are off-limits for fishing or recreational take. These federally listed threatened and endangered, or prohibited species are listed below. Some civil and criminal penalties may apply for taking the following aquatic species:

- Mussels
 - Lousiana pearlshell mussel
 - Inflated heelsplitter mussel
 - · Fat pocketbook mussel
 - Pink mucket mussel
- Sea turtles
- Gopher tortoise
- Ringed sawback turtle

- Dusky gopher frog
- All whales
- Dolphin (mammal)
- West Indian manatee
- Pallid sturgeon
- Gulf sturgeon
- Shovelnose sturgeon
- Sharks
 - · Basking shark
 - · Whale shark
 - · White shark
 - · Bigeye sand tiger shark
 - · Smalltail shark
 - · Bignose shark
 - · Caribbean reef shark
 - Dusky shark
 - Galapagos shark
 - · Narrowtooth shark
 - Sixgill shark
 - Atlantic angel shark
 - Caribbean sharpnose shark
 - · Sand tiger shark
 - Sevengill shark
 - · Bigeye sixgill shark
 - Night shark
 - Bigeye thresher shark
 - Longfin mako shark
- Smalltooth sawfish
- Largetooth sawfish
- Nassau grouper
- Goliath grouper

WHAT TO DO WHEN YOU GO FISHING

Fishing in Louisiana is exciting and rewarding. The more you hit the water, the better your chances of taking home beautiful, often delicious, fish. Knowing what to do when you go fishing, how to care for your catch, release what you don't keep and how you are permitted to fish is important. Here is some valuable information to make your next fishing trip a successful one.

METHODS FOR FISHING OR TAKING FISH

There are many ways to catch fish and other aquatic species, some are legal and others are not. The following is a breakdown of what methods are acceptable in Louisiana. Some regulated species may limit the methods for catch. In particular, some species of gamefish may not be taken with some of the methods listed. Always remember to check with an enforcement office or agent if you have questions.

Legal Methods (not for all fish)

NOTE: Certain species of game fish may not be taken with some gear listed below

- Rod
- Fishing Pole
- Hook and Line
- Trolling Line
- Handline
- · Bait Casting
- Fly Casting Apparatus
- Recreational Crawfish Traps (must be marked with a waterproof tag, provided by the fisherman, with the name and recreational gear license number of the fisherman legibly printed on the tag, and must have a minimum mesh size of a hexagon of threequarters by eleven-sixteenths of one inch from wire to wire not including any coating on the wire)
- Yo-yos or Trigger Devices
- Bow and Arrow
- Recreational Hoop Nets*
 - Recreational Wire Nets*

- Recreational Slat Traps
- Standard Spearing Equipment (used by a skin diver sport fishing in saltwater or freshwater when submerged in the water)
- Recreational Pipes
- Recreational Buckets
- Recreational Drums
- · Recreational Tires and Cans
- Barbless Spear or Multi-pronged Barbed Gig (may be used in saltwater for taking flounder ONLY)

*Recreational Hoop Nets and Recreational Wire Nets shall be used only in the geographical areas of the state designated as freshwater (*see page 13*).

Illegal Methods (for all fish)

It shall be unlawful to possess any of the prohibited instruments, weapons, substances or devices described below with the intent to take fish.

- Crossbows
- Gill Nets (freshwater and saltwater)

- Spears
- Poisons
- Stupefying Substances or Devices
- Explosives
- Guns
- Tree-topping Devices
- Electricity
- Any instrument or device capable of producing electric current to shock fish
- Snagging Devices (see Catfish exception)

EXCEPTIONS TO METHOD PERMISSIONS BY SPECIES

Some alternative methods are available for catching/taking specific aquatic species. Other species may not be harvested by particular methods. Those exceptions are listed below by species.

Freshwater Gamefish

Including largemouth, spotted, shadow, yellow, white, striped and hybrid striped bass, black or white crappie, and bream as defined in R.S. 56.8 (see definitions)

NOT Legal

- Standard Spearing Equipment (used by skin divers for recreational purposes in freshwater, when submerged in water)
- Bow and Arrow
- Possession with nets or traps including recreational hoop nets, slat traps, pipes, buckets, drums, tires or cans, including those licensed for recreational purposes

Catfish

• **Legal** – snagging devices

Paddlefish

Commonly called "spoonbill catfish," but are not catfish

NOT Legal – snagging devices

Red Drum

- Legal
 - · Bow and Arrows
 - Standard Spearing Equipment (used by skin divers while submerged in water)

Garfish

- Legal
 - Spears
 - · Bows and arrows

Legal Bait Species

Including minnows, crawfish and shrimp (not including game fish)

- Legal
 - Cast nets
 - Minnow traps
 - Dip Nets (no larger than 3 feet in diameter; must be operated solely by hand by no more than one person, without any mechanical assistance)
 - Bait Seines (with a maximum mesh size no larger than ¼ inch mesh bar, ½ inch mesh stretched and 30 feet in length; must be operated on foot and solely by hand without any pulley, mechanical device or assistance)

Silver Carp & Bighead Carp

- Legal
 - Boats
 - Dip nets
 - Spears
 - Snagging

ADDITIONAL RESTRICTIONS AND EXCEPTIONS BY METHOD

- Skin Divers
 - While submerged in water, the only legal method to take fish, with the exception of game fish, is with standard spearing equipment used by a skin diver.
- Mobility Impaired Individuals, as defined in R.S. 47:463.4(E), that are bona fide residents of Louisiana and over 60 years old
 - May use a single recreational hoop net in any waters of the state, no larger than 18 feet by 8 feet. Must be used only for catching catfish and only for home consumption.

ADDITIONAL RESTRICTIONS BY LOCATION

In addition to the general method of take restrictions, some Louisiana waterbodies have specific gear restrictions and are listed below.

Black Lake, Clear Lake And Prairie Lake

Yo-Yo restrictions

- No yo-yo or trigger device with a hook in the water may be left unattended between the hours after official sunrise and one-half hour after official sunset.
- The device will be considered unattended if the user cannot be

located and identified within the immediate vicinity of the device.

Bogue Chitto River

Seines, nets and webbing restrictions

 The use of seines, nets or webbing for the taking of fish in Bogue Chitto River from where it enters the state in the northern part of Washington Parish to where it enters into the Pearl River in St. Tammany Parish is prohibited.

Taking by hand

 The taking of fish from logs, buckets, barrels, drums or natural or artificial nesting areas by hand grabbing is also prohibited in this area.

Caddo Lake

Yo-Yo restrictions

- Only Louisiana residents may utilize yo-yo or trigger devices in Caddo Lake.
- No resident may deploy more than 24 tagged yo-yo or trigger devices at one time.
- All standard limitations on yo-yo devices apply.

Chicot Lake

Yo-Yo restrictions

- Only permitted from Nov. 1 through March 1 of each year.
- No more than 24 yo-yos or trigger devices shall be allowed per boat.
- All yo-yos must be attended and re-tagged at least every 48 hours.
- All standard limitations on yo-yo devices apply.

Cypress Lake and Black Bayou Reservoir, Bossier Parish

Hoop nets, wire nets and slat traps

- These devices are prohibited from March 1 through Oct. 31 of each year.
- These devices must be removed from the lakes prior to March 1 of each year.

Lake D'Arbonne

Yo-Yo restrictions

- No more than 50 yo-yos or trigger devices shall be allowed per person.
- All fish and any other animals caught or hooked shall be immediately removed from the device.
- Each yo-yo or trigger device must be re-baited at least once every 24 hours.
- When not being used in accordance to the above regulations,

- each yo-yo or trigger device shall be removed immediately from Lake D'Arbonne.
- No yo-yo or trigger device shall be attached to any metallic obiect.
- All standard restrictions on yo-yo or trigger devices apply.

Trotline Restrictions

- All trotlines must be marked, tagged and dated with the owner or user's name, address, phone number and the date of placement. The trotline must be marked on each end with a floating object that is readily visible.
- No person shall set more than three trotlines with a maximum of 50 hooks per trotline.
- All trotlines must be removed from Lake D'Arbonne when not in use.
- All trotlines must have an eightfoot cotton leader on each end of the trotline to insure that if the trotline is left unattended, the cotton leader will deteriorate and the line will sink.
- All trotlines must be attended daily while in service.

Lake Lafourche, Caldwell Parish

Yo-Yo restrictions

- No more than 50 yo-yos, or trigger devices, shall be allowed per person.
- Each yo-yo or trigger device shall be clearly tagged with the name, address and telephone number of the owner or user.
- All fish or any other animals caught or hooked, shall be immediately removed from the device.
- Each yo-yo or trigger device must be re-baited at least once every 24 hours.
- When not being used in accordance to the above regulations, each yo-yo or trigger device shall be removed immediately from Lake Lafourche.
- No yo-yo or trigger device shall be attached to any metallic object.

Trotline Restrictions

- All trotlines must be marked, tagged, and dated with the owner or user's name, address, phone number and the date of placement. The trotline must be marked on each end with a floating object that is readily visible.
- No person shall set more than three trotlines with a maximum of 50 hooks per trotline.

- All trotlines must be removed from Lake Lafourche when not in use.
- All trotlines must have an 8-foot cotton leader on each end of the trotline to insure that if the trotline is left unattended, the cotton leader will deteriorate and the line will sink.
- All trotlines must be attended daily while in service.

Poverty Point

 No person shall possess, set or use any recreational hoop nets, recreational wire nets, yo-yos, trotlines or slat traps.

Lake Saint Joseph, Tensas Parish Yo-Yo restrictions

- Fishing with the use of yo-yos or trigger devices shall be permitted On Lake Saint Joseph from Dec.
 1 through March 15 of each year under the following conditions:
 - Not more than 24 yo-yos or trigger devices shall be allowed per boat.
 - Yo-yos or trigger devices shall be attached only to a tree or pier. No materials shall be nailed to a tree, and no line shall be attached from tree to tree for the purpose of attaching a yo-yo or trigger device.
 - All standard restrictions apply.

Tchefuncte River

Seines, nets, webbing or traps of any kind and all types, including slat traps, for the taking of fish in the Tchefuncte River, and its tributaries, from its origin in Washington Parish to where it empties into Lake Pontchartrain in St. Tammany Parish, are prohibited.

BEST PRACTICES FOR RELEASING FISH

There are many reasons for releasing fish you have caught or harvested from both fresh and saltwater trips. In some instances, you may have caught your size and creel limits, in other instances, you catch a species you don't want to keep. Releasing fish back into the water using best practices will help ensure that they have a fighting chance at survival. And the more fish that live, the better the chance they may grow to live and be caught another day by Louisiana anglers.

Below is a list of best practices to ensure the survival of fish you may catch:

- When angling, do not use a slack line. Set the hook immediately. This will reduce the chance of getting the hook deeper into the throat or gut and may help increase chances of survival.
- If you plan to release the fish, do not let the fish become exhausted. Retrieve it quickly.
- Do not handle the fish more than absolutely necessary and do not take it from the water if possible. Handle with a wet hand, wet towel or wet glove to minimize removal of mucus (slime). Use a landing net only when necessary. Do not let the fish flop on a dry deck or beach.
- Use one of several tools available to remove the hook from the fish if the hook is visible and not in the gills.
- Where practical, use barbless hooks or flatten down the barb with pliers to make hook removal easier.
- A circle hook, used properly, decreases the chance for deep hooking compared to J-style or kahle hooks
- If the hook is deeply buried, cut the leader as close to the hook as possible.
- Immediately put the fish back into the water. If it is sluggish, gently hold it and move it forward and back to get water moving across the gills.

Even fish that seem in poor shape have a chance of survival. Treating them with care increases that chance. By conscientiously working to reduce stress on released fish, all anglers benefit

BEST PRACTICES FOR CARING FOR YOUR CATCH

Louisiana anglers have the chance to take home recreational catches for consumption. That, of course, means additional levels of preparation to ensure fish and shellfish stay safe and delicious. Below are some best practices to keep your catch safe for consumption:

- Be sure you have ample ice before leaving the dock. You'll need this in order to keep the fish you wish to take home.
- Once caught, quickly ice down fish. This sounds elementary, but it is easy to get swept up in the thrill of catching fish and forget this important step. Fish you intend to keep should be placed

- on ice immediately upon being caught.
- Take full advantage of your ice.
 This means pouring the ice out of the bag and making sure there is a layer of ice above and below the fish.
- Fish placed in an ice/water slurry chill faster than those placed on ice alone. Leave water in your ice chest as long as an adequate amount of ice stays in the water. Water temperatures will stay at or near 32 degrees Fahrenheit and help keep fish cool.
- Another technique effective in keeping fish fresh on hot days or for extended periods is to gut the fish and pack the body cavities with ice. That chills the fish faster.
- Bank and surf anglers often use stringers and live baskets to hold their catch. If using a stringer, put the stringer through the jaw tissue and not the gills.
- Those using baskets should be aware that overcrowded fish easily die. Anglers with live wells on their boats also should be aware of this danger.

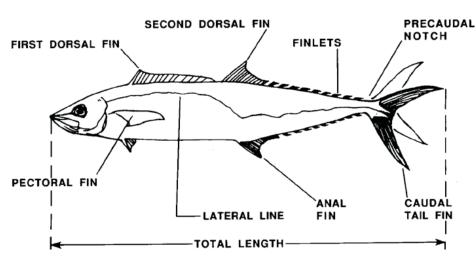
A bit of attention to details will ensure that fish stay fresh longer and taste better when cooked. It may take a few more minutes, but the result will be a more enjoyable and memorable trip.

HOW TO MEASURE YOUR FISH

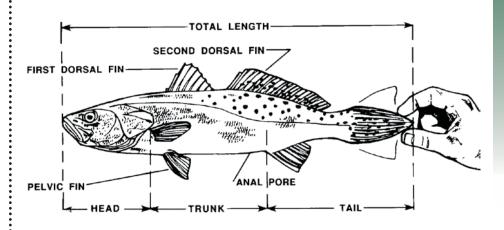
Use these guidelines to measure a fish correctly (refer to illustrations):

- 1. Place the fish on its side on a flat board with the jaw closed.
- **2. Total length** Measure in a straight line from the tip of the snout to the extreme tip of the tail fin. Adjust the tail by rotating (*Example 1*) or by squeezing (*Example 2*) to obtain the maximum length of the fish. (*illustration 1*)
- **3. Fork length** Measure in a straight line from the tip of the snout to the fork of the tail. (*illustration 2*)
- **4. Lower jaw fork length** Measure in a straight line the length from the tip of the lower jaw to the fork of the tail. (*illustration* 3)
- **5. Curved fork length** Measure from the tip of the upper jaw to fork of tail measured along the contour of the middle of the body. (*illustration 4*)
- **6.** Carcass length Measure the curve from posterior edge of gill opening to anterior portion of caudal keel. (*illustration 4*)

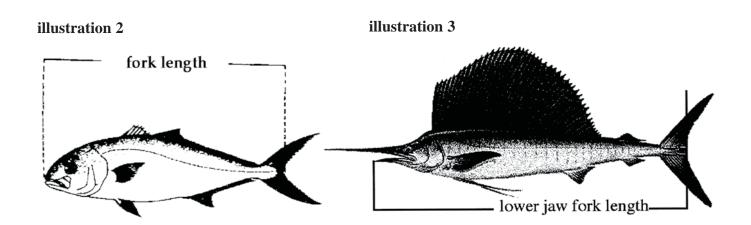
illustration 1

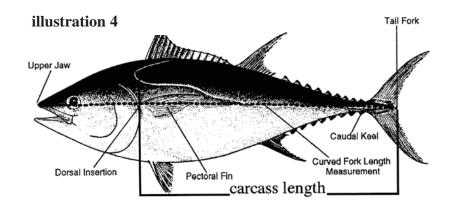


Example 1. Rotating.



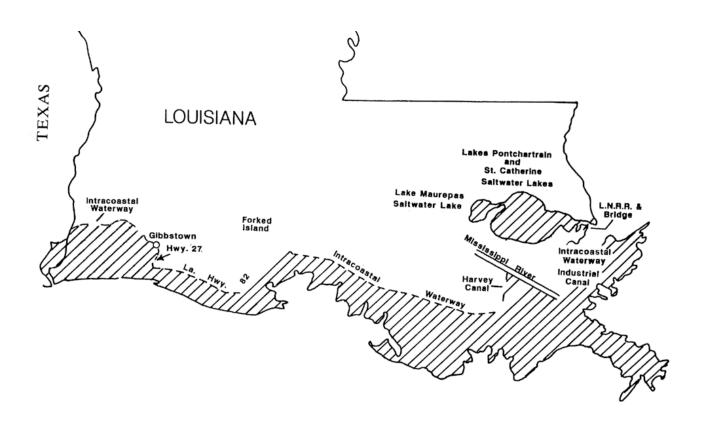
Example 2. Squeezing.







SALTWATER - FRESHWATER LINE



The saltwater-freshwater line in Louisiana extends from the Texas state line all the way east to the Mississippi state line. The areas north of this saltwater-freshwater line are deemed freshwater. Those areas south of the described line, including a number of saltwater lakes and waterway, are legally considered saltwater. Although the actual levels of salt in the water may differ from day to day due to tides and shifts in wind and currents, in most cases, the flora and fauna found on either side of the line differ dramatically. A detailed description of determining where the saltwater-freshwater line follows so that you may abide by fishing regulations for each area. As with any regulation issue, please contact your local enforcement officer with any questions you my have.

LOUISIANA SALTWATER LINE DEFINITION

The Intracoastal waterway from the Texas-Louisiana boundary to its junction with Louisiana Highway 27 at Gibbstown, and then south to Louisiana Highway 82 and then east to its junction with the Intracoastal

Waterway at Forked Island, the Intracoastal Waterway from Forked Island to Bayou Barataria to the Harvey Canal, the Harvey Canal to the Mississippi River, the Mississippi River to the Industrial Canal, the Industrial Canal to the Intracoastal Waterway, the Intracoastal Waterway to the Rigolets in Orleans Parish to the Louisville & Nashville Railroad bridge, the Louisville & Nashville Railroad right-of-way from the Orleans Parish line to the Mississippi state line.

The areas south of the above described line, plus the saltwater lakes known as Lake Maurepas, Lake Pontchartrain, Lake St. Catherine, Chef Menteur Pass (except that seven-tenths of a mile section from Bayou Sauvage south to the Intracoastal Waterway), the Rigolets, Unknown Pass, Pass Manchac, Intracoastal, and that portion of the Calcasieu Ship Channel from the Intracoastal Waterway south to the Gulf of Mexico, shall be designated as saltwater areas.

Persons fishing and/or possessing saltwater fish in these areas are required to have a saltwater fishing

license in addition to the basic fishing license (Source Title 56, Section 302.1). Persons fishing for and/or possessing freshwater fish in saltwater areas are not required to hold a saltwater license.

FEDERAL WATERS (EEZ)

Louisiana state waters generally extend out about three miles from the nearest land, but in some cases extend further. Federal Exclusive Economic Zone (EEZ) waters extend from that point out to 200 miles from the coast. A very easy way to tell if you are in state or federal waters is to pull up to the nearest platform. If the platform is in state waters it will have a placard with a State Lease Number. If the platform is in federal waters it will be designated with an OCS number. By utilizing a block map you can also estimate your position. The platform will be designated with an area and block number. For instance if you see ST-128 X, OCS 00498 you will be in federal waters at South Timbalier 128 platform X.

FRESHWATER STATE CREEL AND SIZE LIMITS

SPECIES	LOCATION	SIZE LIMIT	BAG & POSSESSION LIMIT	
Bass, Black (Largemouth, spotted)*	All state waters EXCEPT LA-TX boundary waters and as follows:	No size limits EXCEPT as follows:	10 daily, of any size EXCEPT as follows:	
Atchafalaya Basin, L Fausse Point/Dauteri	akes Verret/Palourde, ve Areas**	14" min total length	10 daily	Largemouth Bass
Eagle Lake		16" min total length	10 daily	1919171
Poverty Point Reserv	oir	15" to 19" protected slot limit***	8 daily No more than one over 19" total length	Spotted Bass
Caney Creek Lake (J	Jackson Parish)	15" to 19" protected slot limit***	8 daily No more than two over 19" total length	
False River (Pointe C	Coupee Parish)	14" min total length	5 daily	
Spanish Lake (St. Ma	artin and Iberia parishes)	16" to 21" protected slot limit***	8 daily No more than two over 21" total length	
Black Bayou (Bossie (Evangeline), Cross I Rodemacher (Rapide Bayou Reservoir (Re Lake (Vernon)	Lake (Caddo), Lake s), John K. Kelly-Grand	14" to 17" protected slot limit***	8 daily No more than four over 17" total length	
Bass, Striped or Hybrid Striped (or any combination thereof)	All state waters	No minimum length	5 daily No more than two over 30" total length	Striped Bass
Bass, White	State waters EXCEPT LA-TX boundary waters	None	50 daily	White Bass
Bass, Yellow	State waters EXCEPT LA-TX boundary waters	None	50 daily	Yellow Bass
Bowfin (Choupique)	All state waters	16" min total length	No limit	Bowfin
Buffalo Fish (or their hybrids)	All state waters	16" min total length	25 per day	Smallmouth Buffalo Bigmouth Buffalo
Crawfish	All state waters	None	150 pounds daily	
Freshwater Drum (Gaspergou)	All state waters	12" min total length	25 per day	Freshwater Drum

80

SPECIES	LOCATION	SIZE LIMIT	BAG & POSSESSION LIMIT	
Catfish, Blue		12" min total length	100 daily in the aggregate.	
Catfish, Channel	State waters EXCEPT LA-TX boundary waters	11" min total length	A fisherman may possess up to 25 undersized catfish of the three species com-	Blue Catfish Channel Catfish
Catfish, Flathead		14" min total length	bined.	Flathead Catfish
Crappie	State waters EXCEPT LA-TX boundary waters	None	50 daily, EXCEPT 25 at Poverty Point and LA-TX boundary waters	Black Crappie White Crappie
Frogs and Turtles	All state waters	None	See Reptiles and Amphibians section	
Paddlefish	No open season in boundary waters with TX or below the saltwater line.	30" max lower jaw fork length	Two per person	Paddlefish
Shad	All state waters	None	50 pounds daily	Gizzard Shad
Sturgeon	All state waters	n/a	No legal harvest or possession	Atlantic Sturgeon
Other Freshwater Game Fish	All state waters	None	No limit	Bluegill Redear Sunfish Spotted Gar Alligator Gar

^{*}NOTE: For enforcement purposes, a spotted bass is defined as a black bass with a tooth patch on the tongue.

Black Seabass: US Government; All other images by Duane Raver

^{**}See official 2012 Louisiana Fishing Regulations Pamphlet for area descriptions.

^{***}Fish falling within a protected slot limit must be immediately released.

SHARED LA/TX WATERS REGULATIONS

2011 - CADDO LAKE		
Species	Size Limit	Bag & Possession Limit
Channel Catfish	No minimum length limit (MLL) Only 5 fish over 20"	50 fish bag limit in aggregate of Blue & Channel Catfish
Blue Catfish	Only 5 fish over 20"	30 fish dag fillift in aggregate of Dide & Chainlet Catrish
Flathead Catfish	18" MLL	10 fish bag limit
White Bass	No MLL	25 fish bag limit
Yellow Bass	No MLL	No bag limit
Largemouth Bass	14-18" protected slot limit	8 fish bag limit in aggregate with spotted bass; only 4 fish over 18"
Spotted Bass	No MLL	8 fish bag limit in aggregate with Largemouth Bass
Black & White Crappie	No MLL	25 fish bag limit

2011 - TOLEDO BEND & SABINE RIVER*

*River Proper from the Toledo Bend Dam to the I-10 bridge. River Proper upstream from Toledo Bend Reservoir to the point at which the entire river enters TX (state line is marked with a sign).

Species	Size Limit	Bag & Possession Limit
Channel Catfish	No MLL	50 fich has limit in aggregate of Plus & Channel Catfich
Blue Catfish	Only 5 fish over 20"	50 fish bag limit in aggregate of Blue & Channel Catfish
Flathead Catfish	18" MLL	10 fish bag limit
Striped Bass	No MLL Only 2 fish over 30"	5 fish bag limit
White Bass	No MLL	25 fish bag limit
Yellow Bass	No MLL	No bag limit
Largemouth Bass	14" MLL	8 fish bag limit in aggregate with Spotted Bass
Spotted Bass	No MLL	8 fish bag limit in aggregate with Largemouth Bass
Black & White Crappie	No MLL	25 fish bag limit in aggregate with Black & White Crappie





ADDITIONAL FRESHWATER FISHING INFORMATION

No fish of any species from outside of the state shall be liberated within the state except upon written permission of the Secretary of LDWF.

No fish of any species shall be liberated into state without written permission of the Secretary of LDWF.

DAILY BAG LIMIT

All recreational anglers must not exceed the daily bag limit for any species.

POSSESSION

No recreational anglers can have in their possession more than twice the daily bag limit of any kind of freshwater recreational fish. For example, anglers may have one day's bag limit of black bass in their possession while on the water. On Toledo Bend Reservoir, an angler may only have one day's bag limit of any and all species of fish. A separate possession limit is detailed under the creel limits for catfish in the chart on page 15. Also, anglers may only possess one day's bag limit of crappie while on the water at Poverty Point.

All freshwater game fish caught in any type of recreational or commercial net or trap must be returned immediately to the water from which taken without avoidable injury.

All regulations regarding these species apply whether caught in saltwater or freshwater areas.

SALE OF RECREATIONAL FISH PROHIBITED

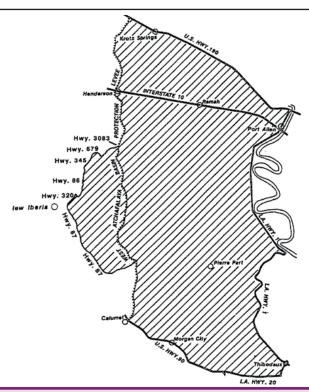
It is illegal to purchase, sell, exchange or offer for sale or exchange, or possess or import with intent to sell or exchange any freshwater or saltwater recreationally caught fish, or any fish taken recreationally or taken with any recreational gear.

PROHIBITED FRESHWATER FISH

No person may possess or sell in this state the following fishes:

- All species of piranha
- Tilapia
- Carp [except koi or common carp (Cyprinus carpio) and Goldfish (Carassius auratus)]
- Rio Grand Cichlid
- Freshwater electric eel (*Electrophorus* sp.)
- Rudd (Scardinius erythrophthalmus)
- All members of the families Synbranchidae (Asian swamp eels), *Channidae* (snakeheads), *Clariidae* (walking catfishes), and *Trichomycteridae* (pencil catfishes)
- Exotic species of Asian carp (silver, bighead, black and grass) taken recreationally from state waters must not be returned to the water and may not be possessed alive.

ATCHAFALAYA BASIN, LAKE VERRET-PALOURDE AREA AND LAKE FAUSSE POINT-DAUTERIVE AREA



The area south of U.S. 190 from the West Atchafalaya Basin Protection Levee (WABPL) to the intersection of LA 1 and U.S. 190 due north of Port Allen, west of LA 1 from U.S. 190 to LA 20 in Thibodaux, north and west of LA 20 from LA 1 to U.S. 90, north of U.S. 90 from LA 20 to the WABPL, east of the WABPL from U.S. 90 to the Corps of Engineers (USACE) Locks on the WABPL at the Charenton Drainage and Navigation Canal (CDNC), north of and including the CDNC from the USACE Locks on the WABPL to Highway 87, north and east of Highway 87 from the CDNC to Highway 320, east of Highway 320 from Highway 87 to Highway 86, south and east of Highway 86 from Highway 320 to Highway 345, east of Highway 345 from Highway 86 to Highway 679, south and east of Highway 679 from Highway 345 to Highway 3083, south of Highway 3083 from Highway 679 to the WABPL and east of the WABPL from Highway 3083 to U.S. 190.

REPTILES AND AMPHIBIANS

Catching reptiles and amphibians is a popular recreational sport in Louisiana. Regulations for reptiles and amphibians apply to all frogs, salamanders, lizards, snakes turtles and related species. These regulations do not include alligators. For alligator regulations, please visit www.wlf. la.gov.

ABOUT COLLECTING OR CATCHING THESE SPECIES

General

- Individuals must possess a basic resident or non-resident fishing license.
- Reptiles and amphibians caught are for personal (non-commercial) use only.
- Removal of nesting or nesttending animals is prohibited.
- Use of gasoline to flush animals from hiding places is prohibited.
- Natural cover such as stumps and logs may not be destroyed while searching for animals.

Turtle Traps

- Traps must be checked daily.
- Turtle traps
 - Must be open above water to allow breathing
 - Must be marked as "turtle trap"
 - Must be constructed as a horizontal, single-throated device
 - No additional gear license is required for a turtle trap
 - Possession of finfish while turtle trapping is prohibited.

About Taking Frogs

- Frogs may be taken using any visible light and mechanical devices known as frog catchers or with devices that puncture the skin, such as gigs or spears.
- Possession of firearms while taking or hunting frogs at night is prohibited.

Bullfrogs (Rana catesbeiana) and Pig Frogs (Rana grylio)

- Legal during all months except April and May.
- Length requirements (measured from tip of the muzzle to the posterior end of the body between the hind legs):

- Bullfogs harvested must be 5" or larger
- Pig frogs harvested must be 3" or larger
- Frogs harvested on private lands, ponds or waters where the individual is an authorized representative are not limited by length requirements.

Alligator Snapping Turtles (Macroclemys temmincki)

- No size limit
- Take is limited to one snapping turtle per day per person per vehicle

Diamondback Terrapins (Malaclemys terrapin)

- May not be taken by trap of any kind
- Legal during all months except between the dates of April 15 and June 15
- Must measure 6 inches or more carapace length

Turtle Eggs

• No turtle eggs may be taken except for those of the red eared slider (*Trachemys scripta*)

Box Turtles

- Possession is limited to four box turtles of the genus *Terrapene* at any time
- Only two box turtles may be taken per day

Species You Can Not Harvest

- Tiger salamander (*Ambystoma tigrinum*)
- Southern red backed salamander (*Plethodon serratus*)
- Webster's salamander (*Plethodon websteri*)
- Mud salamander (*Pseudotriton montanus*)
- Red salamander (Pseudotriton ruber)
- Threatened or endangered species:
 - Green sea turtle (*Chelonia mydas*)
 - Hawksbill sea turtle (*Eretmochelys imbricata*)
 - Kemp's ridley sea turtle (*Lepidochelys kempii*)
 - Leatherback sea turtle (*Dermochelys coriacea*)
 - Loggerhead sea turtle (*Caretta caretta*)
 - Gopher tortoise (*Gopherus polyphemus*)
 - Ringed map turtle (*Graptemys oculifera*)
 - Dusky gopher frog (*Rana sevosa*)

SAFETY ON THE WATER

- Personal flotation devices save lives. Get one and wear it when you're on the water.
- Remember that children 16 years old or younger must wear a properly sized and fitted, personal flotation device approved by the U.S. Coast Guard at all

times when a vessel is underway. Get your child fitted for a proper life vest and lead by example by wearing one too.

For more information on how to find the right life vest or for more boating safety tips, visit http://www.uscgboating.org or www.wlf. la.gov.



RECREATIONAL CRAWFISHING

CRAWFISH TRAP

A crawfish trap is defined as any device constructed of coated wire with the opening of the throats or flues not exceeding two inches, which is used for taking crawfish. Crawfish traps are typically of the pillow style or cone style with minimum mesh size no smaller than 3/4 inches by 11/16 inches. No more than 35 traps may be used per person while fishing recreationally for crawfish. Crawfish traps shall be marked with a waterproof tag, provided by the fisherman, with the name and recreational gear license number of the fisherman legibly printed on the tag.

CRAWFISH NET

A crawfish net is defined as any device constructed with vegetable or synthetic material without flues or throats attached to a wire frame that forms a net basket and is used for taking crawfish.

LICENSE REQUIREMENTS

In addition to a recreational basic fishing license, a recreational crawfish trap gear license is required to use crawfish traps in public waters.

Any person using crawfish nets, dip nets, hand lines, or bait seines for taking crawfish recreationally shall not be required to purchase or possess a basic recreational fishing license or be required to purchase a gear license. However, persons using crawfish nets, dip nets, hand lines, or bait seines on LDWF wildlife management areas (WMAs) or refuges must possess a basic recreational fishing license or a Wild Louisiana Stamp.

METHODS OF TAKE

Crawfish may be taken with any legal crawfish trap, crawfish net, hoop net, wire net, handline, bushline, bait seine, dip net or cast net (not to exceed 8.5 feet in radius).

SEASONS

There is no closed season for wild crawfish harvest EXCEPT for certain areas.

SIZE/POSSESSION LIMITS

There is no minimum size for crawfish. The bag and possession limit for crawfish is 150 pounds daily per person in state waters.

WILDLIFE MANAGEMENT AREAS, STATE REFUGES & FEDERAL REFUGES

WMAs, state refuges and federal refuges may have specific regulations regarding open seasons, harvest and gear restrictions. For state-regulated areas please consult the WMA and Refuge Regulation section of this pamphlet. For National Wildlife Refuges, please contact the area offices as follows:

- North Louisiana Complex -318-726-4222
- Central Louisiana Complex -318-253-4238
- Southeast Louisiana Complex -985-882-2000
- Southwest Louisiana Complex -337-598-2216

For fishing information on the Indian Bayou Recreational Area within the Atchafalaya Basin or the Bonne Carre Spillway contact the Corps of Engineers at 337-585-0853.

CLEAN WATER - DO YOUR PART Be part of the solution

- Use shore-side toilet facilities before going out on the water.
- Dispose of waste from portable toilets or on-board sewage holding tanks properly.
- Don't throw anything overboard.
- Bring cut fishing line ashore.
- Avoid discharging bilge waste into the water.
- Be careful when fueling; try to prevent spills.
- For more information on boat sewage disposal facilities or the CVA Grant Program, please contact the Louisiana Department of Wildlife and Fisher-

ies at (225) 765-2864, or visit the Louisiana CVA web page at www. wlf.louisiana.gov (click on "Boating," click on "Programs" then click on "Clean Vessel Program").



GENERAL SALTWATER FISHING INFORMATION

NOTICE TO OFFSHORE FISHERMEN

Louisiana recreational and commercial anglers fishing offshore beyond the Louisiana boundary are in federal waters and are subject to rules and regulations that may differ from those in state waters. To ensure that vou are in compliance with federal regulations, you should contact the Gulf of Mexico Fishery Management Council toll free at 1-888-833-1844, e-mail a request for regulations to gulfcouncil@gulfcouncil.org or visit www.gulfcouncil.org. All persons possessing fish in Louisiana waters must be in possession of applicable basic or saltwater license. Contact your local Wildlife and Fisheries Enforcement Agent for specific information (numbers listed on page 8).

GENERAL NOTES

All finfish caught in saltwater areas of the state, except tuna and swordfish, and possessed by a recreational angler shall have the head and caudal fin intact until on shore. Garfish may have the head and caudal fin removed prior to the fish being on shore as long as a sufficient patch of skin, that clearly identifies the fish, is retained on the fish.

Tuna, swordfish and shark possessed by a recreational angler shall not be skinned or scaled until set or put on shore. Tuna meeting minimum size requirements may have the head removed if the carcass length is in excess of minimum total length.

Fillets may not be possessed on the water, except for the purpose of consumption at sea aboard the harvesting vessel. An individual shall not have more than two pounds of finfish parts per person in state waters, or more than 1.5 pounds of finfish parts per person in federal waters, on board the vessel, provided that the vessel is equipped to cook finfish and that the finfish does not exceed applicable bag limits. These provisions do not apply to bait species.

Saltwater finfish caught or transported by a recreational fisherman are presumed to have been caught in Louisiana waters, for license requirements.

All regulations regarding these species apply whether caught in fresh or saltwater areas.

For a person onboard a vessel to fish for or possess Gulf reef fish in the Gulf EEZ, the vessel must possess onboard and such person must use the gear as specified below.

Non-stainless Steel Circle
 Hooks: Non-stainless steel are
 required when fishing with natu ral baits for reef fish.

- Dehooking Device: At least one dehooking device is required and must be used to remove hooks embedded in Gulf reef fish with minimum damage. The hook removal device must be constructed to allow the hook to be secured and the bard shielded without reengaging during the removal process. The dehooking end must be blunt and all edges rounded. The device must be of a size appropriate to secure the range of hook sizes and styles used in the Gulf reef fish fishery.
- Venting Tool: At least one venting tool is required and must be used to deflate the swim bladders of Gulf reef fish to release the fish with minimum damage. This tool must be a sharpened, hollow instrument, such as a hypodermic syringe with the plunger removed, or a 16-gauge needle fixed to a hollow wooden dowel. A tool such as a knife or an ice pick may not be used. The venting tool must be inserted into the fish at a 45-degree angle approximately 1 to 2 inches (2.54 to 5.08 cm) from the base of the pectoral fin. The tool must be inserted just deep enough to release the gases, so that the fish may be released with minimum damage.

Unless otherwise established, there are no size limits on species not listed and unless otherwise noted, possession limits for saltwater fish are the same as the daily bag limit.

SALTWATER STATE CREEL AND SIZE LIMITS

SPECIES	SIZE LIMIT	BAG & POSSESSION LIMIT	
	COMN	ION COASTAL SPECIES	
Cobia (Ling or Lemon Fish)	33" min fork length	2 daily per person	Cobia
Drum, Black	16" min total length	5 daily per person - bag and possession No more than one over 27" max total length	Black Drum
Drum, Red (Redfish) ¹	10 mm total length	5 daily per person - bag ² No more than one over 27" max total length	Ped Drum

SPECIES	SIZE LIMIT	BAG & POSSESSION LIMIT	
	COMM	ION COASTAL SPECIES	
Flounder, Southern	None	10 daily per person (for each consecutive day on the water)	Southern Flounder
Mackerel, King ³	24" min fork length	2 daily per person	King Mackerel
Mackerel, Spanish ³	12" min fork length	15 daily per person	Spanish Mackerel
Mullet, Striped	None	100 lbs. daily	Striped Mullet
Seatrout, Spotted (Speckled Trout) ⁴	12" min total length	25 daily per person - bag ² ; 15 daily per person with no more than two over 25" (in specified areas)	Spotted Seatrout
	HIGHLY	MIGRATORY SPECIES 5	
Marlin, Blue Marlin, White	99" min lower jaw fork length 66" min lower jaw fork length	None	Blue Marlin
Sailfish	63" min lower jaw fork length	None	White Marlin Sailfish
Shark, Atlantic Sharpnose and Bonnethead ⁶	None	1 daily per person - possession	1
Other Sharks (EXCEPT prohibited, silky and sandbar) ⁶	54" min fork length	1 in aggregate per vessel per trip - possession. No silky or sandbar sharks or prohibited species.	Atlantic Sharpnose Shark
Swordfish ⁷	29" min carcass length or 33 lbs. min dressed weight 47" min length (lower jaw to tail fork)	1 per person or 4 per vessel per trip	Swordfish
Tuna, Bluefin ⁸	73" min curved fork length	1 per vessel per year with appropriate federal permit	Bluefin Tuna

SPECIES	SIZE LIMIT	BAG & POSSESSION LIMIT	
	HIGHL	Y MIGRATORY SPECIES 5	
Tuna, Bigeye ⁸	27" min curved fork length	None	Bigeye Tuna
Tuna, Yellowfin ⁸	27" min curved fork length	3 daily per person	Yellowfin Tuna
		REEF FISH ³	
Grouper, Black and Gag 9, 10	22" min total length	5 daily in aggregate No more than one speckled hind	All Comments
Grouper, Red and Yellowfin ^{9, 10}	20" min total length	and one Warsaw grouper per vessel and not more than one red grouper per person included in the bag	
Grouper, Scamp ^{9, 10}	16" min total length	limit. ^{3,9}	
Grouper, Goliath and Nassau	Take Prohibited	Take/Possession prohibited	Gag Grouper
Snapper, Red ^{10, 11}	16" min total length	2 daily per person ²	Mary Control of the C
Snapper, Mutton	16" min total length		
Snapper, Queen, Blackfin, Silk and Wenchman	None	10 daily per person in aggregate ³	Red Snapper
Snapper, Schoolmaster, Cubera, Gray (man- grove), Yellowtail, Dog and Mahogany	12" min total length	To daily per person in aggregate	Gray Snapper
Snapper, Lane	8" min total length	20 daily per person in aggregate ³	
Snapper, Vermilion	10" min total length	20 daily per person in aggregate	Lane Snapper
Almaco Jack	None	20 daily per person in aggregate ³	Almaco Jack
Gray Triggerfish	14" min fork length	20 daily per person in aggregate ³	Gray Triggerfish
Tilefish, Goldface, Blackline, Anchor and Blueline Tilefishes	None	20 daily per person in aggregate ³	
Amberjack, Greater ^{10, 12}	30" min fork length	1 daily per person ³	
Amberjack, Lesser and Banded Rudderfish ¹²	14" min fork length 22" max fork length	5 daily per person in aggregate	Greater Amberjack
Hogfish	12" min fork length	5 daily per person	(42)
Seabass, Black	8" min total length	None	Black Seabass

Black Seabass: US Government; All other images by Duane Raver

EXPLANATION OF SALTWATER CREEL AND SIZE LIMITS

¹ Red Drum (Redfish) and Spotted **Seatrout (Speckled Trout):**

Recreational saltwater anglers may possess a two days' bag limit on land; however, no person shall be in possession of fish over the daily bag limit in any one day or while fishing or while on the water, unless that recreational saltwater angler is aboard a trawler engaged in commercial fishing for a consecutive period of longer than 25 hours. Take or possession of red drum in federal waters is prohibited.

² Two days' bag limit allowed in possession off of the water, not while fishing or in a boat.

³ Two day limit allowed in possession only on charter vessels and headboats on multi day trips, if the vessels have two licensed operators, as required by the U.S. Coast Guard for trips more than 12 hours, and if each angler has in possession a receipt issued on behalf of the vessel verifying the length of the trip.

⁴ Seatrout, Spotted (Speckled Trout):

12" minimum total length, 25 fish per person daily bag limit. EXCEPT: 15 fish daily take and possession limit, with no more than two spotted seatrout exceeding 25" total length, regardless of where taken, in a defined area of Cameron and Calcasieu parishes in southwestern Louisiana. Within those areas described here, including coastal territorial waters: south of Interstate 10 from its junction at the Texas-Louisiana boundary eastward to its junction with Louisiana Highway 171, south to Highway 14, and then south to Holmwood, and then south on Highway 27 through Gibbstown south to Louisiana Highway 82 at Creole and south on Highway 82 to Oak Grove, and then due south to the western shore of the Mermentau River, following this shoreline south to the junction with the Gulf of Mexico, and then due south to the limit of the state territorial sea, under the authority of the provisions of R. S. 56:325.1(A), the daily take and possession limit shall be 15 fish, regardless of where taken, with no more than two spotted seatrout exceeding 25 inches total length. Those spotted seatrout exceeding 25" in length shall be considered as part of the daily recreational take and possession limit.

⁵ Highly Migratory Species:

All owners/operators of vessels fishing recreationally for and/or retaining regulated Atlantic Highly Migratory Species (Atlantic tunas, sharks, swordfish and billfish) in the Atlantic Ocean, including the Gulf of Mexico and Caribbean Sea, must obtain an Atlantic Highly Migratory Species (HMS) permit. Similar to Atlantic tunas permits, 2011 Atlantic HMS permits will be valid from the date of issuance through December 31, 2011. Federal regulations currently require a federal HMS angling permit for all owners/operators of recreational vessels fishing for and/or retaining regulated Atlantic Highly Migratory Species (Atlantic tunas, sharks, swordfish and billfish) in the federal waters of the Gulf of Mexico. Those regulations also require an Atlantic HMS Charter/ Headboat permit for all charter or headboat fishing for and/or retaining regulated Atlantic HMS in federal waters of the Gulf of Mexico. For information contact the National Marine Fisheries Service (NMFS) Permitting Office at 1-888-USA-TUNA (1-888-872-8862) or visit NMFS Permit Shop at http:// www.nmfspermits.com/initialapp.asp.

Recreational tournament operators:

A person conducting a tournament involving scorekeeping or awards for highly migratory species including Atlantic billfish, swordfish, tuna and sharks (whether or not retained), must register with the NOAA Fisheries Permit Office, 263 13th Avenue South, St. Petersburg, FL, 33701 or by FAX to 727-824-5398. The registration must be in writing, at least four weeks prior to commencement of tournament fishing. A tournament registration form is available upon request from the above address or can be requested by FAX to 727-824-5398. NOTE: Federal regulations currently require registration of all fishing tournaments involving the catch and/or landing of any HMS in federal waters of the Gulf of Mexico.

⁶ Sharks:

CLOSED SEASON: All Louisiana state waters out to the seaward boundary of the Louisiana Territorial Sea shall be closed to the recreational and commercial harvest and possession of all sharks between April 1 and June 30 of each year.

Small Coastal Sharks:

Atlantic sharpnose shark; bonnethead shark; blacknose shark; finetooth shark

Large Coastal Sharks:

Blacktip shark; nurse shark; smooth hammerhead: bull shark: sandbar shark*; spinner shark; great hammerhead; scalloped hammerhead; tiger shark: lemon shark: silky shark* *NOTE: Recreational harvest of

sandbar and silky sharks (ridgeback sharks) is not allowed.

Pelagic Sharks:

Blue shark; porbeagle shark; thresher shark; oceanic whitetip shark; short-

A person subject to a bag limit shall not possess at any time, regardless of the number of trips or the duration of a trip, any shark in excess of the bag limits mentioned above. The practice of "finning," that is, removing only the fins and returning the remainder of the shark to the sea, is prohibited within and without Louisiana waters. Notwithstanding other provisions of this part, a person may fish for, but not retain, white shark (Carcharodon carcharias) with rod and reel only under a catch-and-release program, provided the person releases and returns such fish to the sea immediately with a minimum of injury.

⁷ Swordfish:

Recreational fishing vessels shall not possess more than four swordfish per vessel per trip. Swordfish taken under a recreational bag limit shall not be sold, purchased, exchanged, bartered, or attempted to be sold, purchased, exchanged or bartered. No person aboard any vessel shall transfer or cause the transfer of swordfish between vessels on state or federal waters.

⁸ Tuna:

Anglers fishing for tunas within or without Louisiana state waters, are subject to both state and federal laws, rules and regulations. Federal regulations on recreational harvest of tunas change often, especially for bluefin tuna. Prior to harvest of tuna, be aware of the most current federal regulations on harvest, including sizes, bag limits and closed seasons. The "Atlantic Tunas Regulations Brochure" is available at http:// hmspermits.noaa.gov/library.asp and announcements of changes may be accessed via the web at http://hmspermits.noaa.gov/news.asp.

All bluefin tuna must be reported within 24 hours of landing to NMFS by calling 888-872-8862 or visiting www.hmspermits.noaa.gov. For further information regarding angling category permits please call the NMFS HMS Division at 888-872-8862.

Permanent Louisiana regulations on tuna harvest may be superseded by seasonal changes within the federal regulatory system. See websites referenced above for current federal regulations.

⁹ Grouper:

NOTE: A closed season has been established for recreational harvest of gag, black and red grouper, effective February 15 through March 14 of each year in Louisiana state waters. As of the publication date of this pamphlet, modified rules on bag limits were being considered. Please refer to the LDWF website for current information:

www.wlf.louisiana.gov/fishing/recreational/saltwater/seasons and www.wlf.louisiana.gov/fishing/recreational/saltwater/regulations

Other seasons and rules are currently in place in Federal waters off of Louisiana. Please check those rules at http://www.gulfcouncil.org/ under "Fishing Regulations."

¹⁰ No harvest of red snapper, greater amberjack or grouper of any species is allowed for the captain and crew of vessel, under charter (their creel limit is zero).


11 Red Snapper:

A federal recreational quota for red snapper is in effect. The recreational season for harvest of red snapper is scheduled to open June 1. For red snapper season information check the LDWF website at:

www.wlf.louisiana.gov/fishing/recreational/saltwater/seasons and www.wlf.louisiana.gov/fishing/recreational/saltwater/regulations

¹² Amberjack:

For amberjack season information, check the LDWF website at www.wlf. la.gov/fishing/recreational/saltwater/seasons.



Culinary masterpieces begin with delicious Louisiana seafood. No matter the course, inspiration can be found in the variety and delectability of our abundant Louisiana harvest. And while flavor reigns supreme, seafood is widely recognized as an integral part of a healthy diet and lifestyle. Find suppliers and recipes at our website today.

Find this recipe and more at LouisianaSeafood.com





RECREATIONAL SHRIMPING

To recreationally shrimp, individuals need both a basic and saltwater license. To use a trawl, individuals also need a gear license for a trawl that can be purchased at any license issuing facility.

AREAS

Shrimping areas in Louisiana are divided into inshore waters, the off-shore territorial sea and the federal Exclusive Economic Zone (EEZ). The line (shrimp line) that separates inside waters from outside territorial waters generally follows the coastline, although there are some exceptions. For specific boundary locations check with your local Wildlife and Fisheries Enforcement Agent or visit the LDWF Website at http://www.wlf.louisiana.gov/fishing/insideoutside-shrimp-line for a description.

Maps of the shrimp line are available at a charge of \$10 per map by writing the Department of Wildlife and Fisheries, 2021 Lakeshore Drive, Suite 220, New Orleans, La., 70122 or by calling 504-284-5272. Please specify which area of the coast in which you are interested. The line that separates state territorial waters from the EEZ generally follows the Louisiana coast three miles seward from shore.

For specific boundary locations, particularly in the Grand Isle and Marsh Island area, you should contact your local Wildlife and Fisheries Enforcement Agent.

For management purposes, both state inside and state outside territorial waters are divided into three shrimp management zones:

- Zone 1: Extends from the Louisiana/ Mississippi state line to the eastern shore of South Pass of the Mississippi River
- Zone 2: Extends from the eastern shore of South Pass of the Mississippi River to the western shore of Vermilion Bay and Southwest Pass at Marsh Island
- Zone 3: Extends from the western shore of Vermilion Bay and Southwest Pass at Marsh Island to the Louisiana/Texas state line

NOTE: Restricted areas exist within Wildlife Management Areas (WMAs), refuges and other areas may be closed to certain gear types or methods of fishing. Consult your local Wildlife and Fisheries Office or Enforcement

Agent and the WMA section of this pamphlet.

Night shrimping, between the hours of one-half hour after sunset to one-half hour before sunrise, is prohibited in Vermilion Bay, East and West Cote Blanche bays, and in the Atchafalaya Bay, from the western shore of Vermilion Bay to the western shore of the Atchafalaya River and the Atchafalaya River Ship Channel out to Eugene Island as described by the inside-outside line in R.S. 56:495.

Taking shrimp with saltwater trawls from May 1 through September 15 each year is prohibited in state waters on the south side of Grand Isle from Caminada Pass to Barataria Pass in Jefferson Parish, from the southeast side of the Caminada bridge to the northwest side of Barataria Pass at Fort Livingston, extending from the beach side of Grand Isle to a distance of 500 feet beyond the shoreline into the Gulf of Mexico.

TRAWLING

- No person shall trawl over any privately leased bedding grounds or oyster propagating place that is staked off, marked or posted as required by law or regulation.
- Trawling is prohibited in Lake Maurepas and that portion of Lake Pontchartrain from the shoreline to 1.25 miles out from the Jefferson/ Orleans Parish line east to the eastern shore of South Point, from South Point to North Shore along the railroad bridge west from North Shore to Goose Point.
- Trawling is prohibited between the railroad bridge and Interstate 10 in Lake Pontchartrain.
- Trawling at night is prohibited in Cameron Parish sections of Calcasieu Lake, the Black Lake Bayou System, Grand Bayou and Little Burten's Ditch. Trawling at night is prohibited in Grand Lake and White Lake.
- Trawls are prohibited in the waters of Bayou Judge Perez (Bayou Hermitage) from its entrance into Lake Judge Perez (Bayou Hermitage) to Devils Bayou, a distance of approximately one mile, located in Plaquemines Parish.
- Trawling north of the LA Highway 631 Bridge at Des Allemands, Louisiana, and in

- Lake Des Allemands, its streams and tributaries, is prohibited.
- Trawling is prohibited in the cove immediately adjacent to Cypremort Point State Park landward of a line from Blue Point to Cypremort Point to the shoreline.

SEASONS

Trawls cannot be used for any purpose in state waters during closed season. Shrimp seasons are flexible and are fixed by the Louisiana Wildlife and Fisheries Commission based upon biological and technical data relative to shrimp populations in Louisiana waters. Generally, the spring inshore season will begin in early to mid May and may extend into July. The fall inshore season usually begins near mid-August and typically extends into December. The shrimp season in Louisiana's outside territorial waters is generally open year round EXCEPT for a closed season in portions of state outside waters, which may be set during the late winter to early spring months usually beginning in December or January and extending into March or April. The shrimp season in the federal waters of the Gulf outside (south) of Louisiana's territorial waters is usually open all year; these waters are controlled by the federal government. A federal shrimp vessel permit is required for all vessels fishing shrimp in the Gulf of Mexico EEZ.

Information concerning federal shrimp vessel permits, Turtle Excluder Device (TED) and Bycatch Reduction Devices (BRD) requirements and exemptions can be obtained by contacting the NOAA Fisheries Service at (727) 824-5312 for TEDs or (727) 824-5305 for BRDs or at www.nmfs. noaa.gov. Detailed information on TEDs may be found at the following link to the NOAA Fisheries website http://www.sefsc.noaa.gov/labs/mississippi/ted/regulations.htm.

SIZE LIMIT

There is no size limit on any salt-water shrimp taken during the spring open season nor is there a size limit on brown shrimp or seabobs taken during any open season in Louisiana. There is, however, a minimum possession count on white shrimp taken in either inside or outside (offshore) waters of Louisiana of 100 count (whole shrimp per pound). This size

restriction applies to the taking or possession of such shrimp aboard a vessel, EXCEPT during the period from Oct. 15 through the third Monday in December when there shall be no possession count on white shrimp taken or possessed. When more than 50 percent by weight of the shrimp taken or possessed is seabobs or brown shrimp, then the maximum allowable amount of undersized white shrimp taken or possessed shall not exceed 10 percent by weight of the total shrimp taken or possessed.

METHODS OF TAKING

During open seasons, saltwater shrimp may be taken with trawls or cast nets and by no other means. Bait shrimp may be taken at any time, even during the closed season, with cast nets less than 8.5 feet in radius, hand-operated dip nets with a diameter not to exceed 3 feet, and bait seines less than 30 feet with a maximum mesh size of 1/4 inch bar, 1/2 inch stretched mesh that are manually operated on foot only.

Cast Nets, Dip Nets, Bait Seines

A recreational angler may use dip nets, bait seines, and cast nets not to exceed 8.5 feet in radius, but shall not take at anytime more than 50 pounds of shrimp during closed season and 100 pounds of shrimp per day during the open season, in the aggregate, per day per boat or vehicle, regardless of the number of persons thereon, provided the shrimp taken are used for bait or for the fisherman's own consumption and are not sold, traded or otherwise permitted to enter into commerce. Certain WMAs and state or federal refuges may have different rules; consult local LDWF office or Enforcement Agent for specifics.

Trawls

Trawls cannot have a mesh size less than 5/8-inch bar or 1.25 inches stretched. In Zone 2 from the western shore of the Atchafalaya River to the western shore of Vermilion Bay and Southwest Pass at Marsh Island, mesh size must not be less than ¾-inch bar or 1.5 inches stretched during the fall

inshore shrimp season. No net or beam trawl used for taking fish or shrimp from the saltwater areas of the state shall be left unattended, as defined in R.S. 56:8(102) except such legal nets or trawls which are attached to a wharf at a camp and which are tagged with an LDWF tag issued in conjunction with the gear being used. During the open shrimping seasons, trawls 25 feet and less may be used for recreational purposes. Recreational shrimpers using trawls 16 feet in length or less are limited to 100 pounds (heads on) of shrimp per boat per day, and recreational shrimpers using trawls between 16 and 25 feet in length are limited to no more than 250 pounds of (heads-on) shrimp per day per boat, provided the shrimp taken are used for bait or the fisherman's own consumption and are not sold, traded or otherwise permitted to enter commerce. A recreational trawl license is required.

RECREATIONAL CRABBING

A recreational basic fishing and saltwater license, in addition to a recreational crab trap gear license, are required to use crab traps, with a limit of 10 traps per licensed fisherman.

METHODS OF TAKING

- Crabs or stone crabs may be taken with any legal crab trap, crab drop net, trawl, hoop net, trotline, handline, bushline, dip net or cast net. Dredges shall not be used for the intentional taking of crabs.
- The taking of crabs by means of trawls in inside waters is permitted only during the open season for shrimp and with legal mesh sizes. For legal mesh sizes see the section on earlier shrimp trawls.
- No person shall possess adult female crabs in the berry stage (i.e., carrying the eggs or young attached to the abdomen). All crabs in the berry stage taken by any means must be returned immediately to the waters.
- Gear restrictions may exist within certain Wildlife Management Areas (WMAs), refuges or other areas. Consult your local Wildlife and Fisheries Office or Enforcement Agent with any questions.

ABOUT CRAB TRAPS

- A crab trap is a cube-shaped device, constructed of wire, no larger than 30 inches on any side, and with either a bait box or materials providing cover or shelter for peeler crabs. The entrance funnels must extend no further than seven inches into the inside of the trap, with the openings to the entrance funnels on the vertical wall of the trap such that the horizontal diameter of each opening is at least one and one-half times the vertical diameter of the opening.
- The baiting, tending, checking or removing of serviceable crab traps in use, the contents of such crab traps or their lines, buoys or markers is prohibited in public waters from one-half hour after legal sunset until one-half hour before legal sunrise.
- No crab traps shall be set in navigable channels or entrances to streams. Traps must be placed so vessels can safely navigate.
- Crab traps that are no longer serviceable or no longer in use must be removed by the owner and properly disposed of or stored.
- No person other than the licensee or his agent shall intentionally

92

- damage or destroy serviceable crab traps or the floats or lines to which they are attached, nor shall they remove the contents thereof.
- Each crab trap shall be marked with a two-inch stainless steel self-locking tag attached to the center of the trap ceiling. Tags shall be supplied by the fishermen and shall have the recreational crab trap gear license number printed thereon. Crabbers are allowed to use a durable plastic bait box marker as an alternate means of tagging crab taps. Crab traps may be attached to a trotline to which at least one end is attached to a non-floating line and a visible float of at least six inches in diameter or two-gallon volume size. Crab traps located in areas designated as freshwater north of the northern bank of the Intracoastal Waterway and west of Louisiana Highway 70 and those areas located on the eastern side of the Mississippi River and inland from the saltwater line are not required to be marked with a float and float line, unless the trap is placed in a lake. Each crab trap on a trotline shall be registered with the department and shall have attached to it a tag bearing the crab fisherman's

- license number. This is the LDWF number at the top of your license
- All crab traps are required to be marked with a solid float at least six inches in diameter. The float must be attached to the trap with a non-floating line at least 1/4 inch in diameter. West of Highway 70, there is no mark required.
- Each crab trap shall have a minimum of two escape rings. All escape rings shall be placed on the vertical outside walls flush with the trap floor or baffle with at least one ring located in each chamber of the trap. The minimum sizes of the rings shall be two and five sixteenths inches in inside diameter, not including the ring material. Rings shall be rigid and attached to the trap with material of a smaller diameter than the wire strands of the trap.
- Escape ring openings may be obstructed with material that prevents or hampers exit of crabs from April 1 through June 30 and from Sept. 1 through Oct. 31.
- Metal tackle or metal crab traps shall not be used in any of the public waters north of the Intracoastal Waterway in the Calcasieu River or in any body of water comprising the Calcasieu River System north of the Intracoastal Canal or in the waters of Vermilion Bay from Cypremort Point one mile offshore to Blue Point.
- Crab traps are prohibited in the Tchefuncte River.

SIZE/POSSESSION LIMITS

There is no minimum recreational size limit for blue crabs. The daily and possession limit is 12 dozen per person, daily and in possession.

- There is no minimum recreational size limit for stone crabs or stone crab claws. Certain WMAs and state and federal refuges may have different possession limits. Consult local LDWF offices or Enforcement agents for specifics (see page 27 "WMA and Refuge Regulations")
- Any person using crab nets or crab lines for the purpose of taking crabs for recreational purposes shall not be required to purchase or possess a basic recreational fishing license or be required to purchase a gear license. However, persons using crab nets or crab lines on LDWF WMAs or refuges must possess a basic and saltwater recreational fishing license or a Wild Louisiana Stamp.

RECREATIONAL OYSTERING

SFASONS

The Louisiana Wildlife and Fisheries Commission designates the public oyster areas to be opened for fishing by opening and closing the seasons as biological data indicate. The owner of an oyster lease or his designee, with written permission, may fish oysters at any time of year on their lease. NOTE: Areas opened by the Commission may, however, be closed by the Louisiana Department of Health and Hospitals (LDHH) for public health reasons. Information on LDHH closed areas is available at www.dhh.la.gov.

SIZE/POSSESSION LIMITS

- All oysters taken from public oyster areas must be three inches or greater in length from hinge to mouth. A lessee of private oyster areas may be permitted to take undersized oysters from public areas for bedding purposes only.
- Size restrictions do not apply to oysters taken from a private lease.
- Recreational oyster fishermen may harvest oysters from a lease only with the written permission of the leaseholder or in public oyster areas open for the harvesting of oysters. Recreational oyster harvesters are limited to two sacks per person per day for personal consumption, except in the

Calcasieu Lake Public Oyster Area where the limit is set at one sack per person per day.

REQUIRED LICENSES & METHODS OF TAKING

Recreational oyster fishermen are required to possess a basic and a saltwater fishing license, in addition to a gear license for any recreational gear used.

Recreational oyster harvest for home consumption is limited to tonging or gathering by hand. A recreational tonging license is required for each tong in use, in addition to a recreational basic and a saltwater fishing license. Any resident who turned 60 years of age on or after June 1, 2000 shall be required to purchase a senior fishing license to take oysters.

LEASES

Any person who qualifies and who desires to lease a part of the bottom of any state waters shall present to the Secretary of the Louisiana Department of Wildlife and Fisheries a written application and cash deposit of such amount as determined by LDWF. Applications must be submitted to the LDWF Oyster Lease Survey Section located in New Orleans.

RESTRICTIONS

 Culling oysters, the act of discarding undersized oysters or

- dead shell, shall be performed only on the open designated public areas or on private leases on which the fisherman is authorized to take oysters. At no time will the act of culling oysters be permitted in areas closed to oyster harvest.
- The harvest or take of oysters during the period of one-half hour after sunset until one-half hour before sunrise is prohibited.
- Oysters taken from the reefs of Louisiana either for sale or consumption shall be landed in Louisiana, except with an out-ofstate oyster-landing permit and with the fisherman being in compliance with all other rules and regulations.

FISHING REGULATIONS ON WMAs AND REFUGES

A Wild Louisiana Stamp, hunting license or fishing license, depending on activities in which an individual is engaged, is required for use of department-administered lands, including wildlife refuges, wildlife management and habitat conservation areas. Persons under 16 years of age and over 60 years of age or older are exempt from this requirement. Persons attending official functions of private, non-profit and charitable organizations recognized as tax-exempt under the provisions of the U.S. Internal Revenue Code shall also be exempted from this requirement.

The operation of boats with internal combustion engines within designated limited access areas (LAAs), on some coastal wildlife management areas (WMAs) is restricted during waterfowl hunting season from Sept. 1 through Jan. 31. Limited access areas exist within the Atchafalaya Delta, Pass a Loutre, Pointe aux Chenes and Salvador WMAs.

LAAs are posted with signage at access points around the perimeter. Any vessel with a movable outdrive system may enter a LAA as long as the boat's internal combustion engine is trimmed up out of the water in an inoperable position. Vessels with fixed props must adhere to the no operation rule. Trolling motors may be used to access and navigate within a LAA while hunting or fishing.

Additional restrictions may apply at some WMAs. Below are specific restrictions by WMA. For additional information, contact your local Enforcement Agent.

ATCHAFALAYA

Camping and houseboat mooring is allowed only in designated areas.

DEWEY W. WILLS

Crawfish catch is limited to 100 pounds per person per day.

FORT POLK

There are special regulations pertaining to fishing posted at specific lakes at the Fort Polk WMA.

GRASSY LAKE

- Sport fishing is permitted only after 2 p.m., during the waterfowl season in Smith and Red River bays, and in Grassy Lake proper.
- Recreational crawfishing is permitted from March 15 through July 31 and is limited to 100 pounds per boat or group daily.

LAKE BOEUF

All nighttime activities prohibited, including frogging.

MANCHAC

Crab traps are prohibited. Attended lift nets are allowed.

OUACHITA

- 100 pounds per person per day.
- No traps or nets may be left overnight.
- The waterfowl refuge north of LA Hwy. 15 is closed to all fishing during duck season, including early teal season.

PASS-A-LOUTRE

- Oyster harvesting is prohibited.
- Camping and houseboating is allowed only in designated areas.

POINTE-AUX-CHENES

- All nighttime activities prohibited.
- The harvest of all fish, shrimp, crabs and crawfish is for recreational purposes only and any commercial use is prohibited.

Shrimping

- Shrimp may be taken by the use of cast nets only.
- During the inside open shrimp season, 25 pounds per boat per day (heads on) maximum shall be permitted. Size count must conform open season requirements.
- During the inside closed season, 10 pounds per boat per day (heads on) may be taken for bait.

Oysters

· Oyster harvesting is prohibited.

Finfish

 Fish may be taken only by rod and reel or by hand lines for recreational purposes only.

Crabbing

- Crabs may be taken only through the use of hand lines or nets; however, none are to remain set overnight.
- Twelve dozen crabs maximum are allowed per boat or vehicle per day.

Crawfishing

- Crawfish may be harvested in unrestricted portions of the WMA and shall be limited to 100 per boat or group.
- Fishing gear used to catch crawfish shall not remain set overnight.

Vessels and vehicles

· All boats powered by internal combustion engines having horsepower ratings above 25 hp., are not allowed in the Grand Bayou, Montegut and Pointe-aux-Chenes water management units. Public is permitted to travel anytime through the WMA for access purposes only, in the waterways known as Grand Bayou, Humble Canal, Little Bayou Blue and Grand Bayou Blue. All other motorized vehicles, horses and mules are prohibited unless authorized by LDWF.

POMME DE TERRE

- Sport Fishing regulations are the same as outside except that they are only allowed after 2 p.m., during waterfowl season.
- Recreational crawfishing is allowed from March 15 through July 31 and is limited to 100 pounds per boat or group daily.

RED RIVER

Yakey Farms Only:

 Recreational crawfishing is permitted on Yakey Farms wetland restoration projects from March 15 through July 31 and is limited to 100 pounds per vehicle or group per day. A maximum of five wire traps per person is permitted. No traps or nets may be left overnight.

• No motorized watercraft allowed on farms.

RUSSELL SAGE

Crawfishing is permitted, but is limited to 100 pounds per person per day limit.

SALVADOR/TIMKEN

- All nighttime activities prohibited, including frogging.
- The harvest of all fish, shrimp, crabs and crawfish are for recreational purposes only and any commercial use is prohibited.

Shrimping

- Shrimp may be taken by the use of cast nets only.
- During the inside open shrimp season, 25 pounds per boat per day (heads on) maximum shall be permitted.
- Size count shall conform with any open season requirements.
- During the inside closed season, 10 pounds per boat per day (heads on) maximum may be taken for bait.

Finfish

 Fish may be taken only by rod and reel, or by hand lines for recreational purposes.

Crabbing

- Crabs may be taken only through the use of hand lines or nets; however, none are to remain set overnight.
- Twelve dozen crabs maximum are allowed per boat or vehicle per day.

Crawfishing

 Crawfish may be harvested in unrestricted portions of the WMA and shall be limited to 100 pounds per boat or group. Fishing gear used to catch crawfish shall not remain set overnight.

Vessels and vehicles

 Boats powered by internal combustion engines having horsepower ratings above 25 hp., are permitted only in oil company access canals, Louisiana Cypress Canal, the Netherlands Pond including the West Canal, Lakes "Baie

- Des Chactas" and "Baie Du Cabanage" and the Rathborne Access ditch.
- Use of mudboats powered by internal combustion engines with four cylinders or less is permitted in interior ditches from Sept. 4 through Feb. 1.
- Pulling boats over levees, dams or water control structures or any other activities that may cause detriment to the integrity of levees, dams and water control structures is prohibited.

SHERBURNE

- Recreational crawfishing is permitted from March 15 through
 July 31 with a limit of 100
 pounds per vehicle or boat per
 day. No traps or nets left overnight.
- No motorized watercrafts are allowed on the farm complex.

SODA LAKE

Sport Fishing is permitted from April 1 through Aug. 31.

SPRING BAYOU

- Sport fishing is permitted.
 Although it is only allowed after 2 p.m., during waterfowl season.
- Recreational crawfishing is permitted from March 15 through July 31 and is limited to 100 pounds per person or group daily.

ROCKEFELLER WILDLIFE REFUGE, STATE WILDLIFE REFUGE (VERMILION) & MARSH ISLAND WILDLIFE REFUGE

- Trawling is prohibited.
- Trotlines, jug lines, trammel and gill nets, and traps are prohibited.

Shrimping

- Twenty-five pounds of shrimp (heads on) per boat or vehicle per day is allowed during the inside open shrimp season as established by the Louisiana Wildlife and Fisheries Commission.
- Ten pounds of shrimp (heads on) for bait purposes may be caught during the closed season.

 Shrimp may be harvested only by cast net on the refuge and only for sport fishing or home consumption use. When harvesting shrimp with a cast net, contents shall be dumped in a container and not on the ground.

• Crawfishing

- Recreational crawfishing is permitted in the open portion of the refuge with a limit of 100 pounds per boat or vehicle per day.
- Set nets may be used but must be attended and removed from the refuge daily. No commercial harvest is allowed.

Crabbing

- Crabs may be harvested from the open portion of the refuge with a limit of 12 dozen crabs per boat or vehicle per day.
- NOTE: No commercial harvest is allowed on Marsh Island, State Wildlife and Rockefeller refuges.

Oysters

- Oysters may be harvested by tonging (properly licensed) or by hand collection from the natural reefs.
- One gallon per boat or vehicle per day is allowed and oysters must be opened at the reef and the shells returned to the reef.
- Taking of oysters on the reef is dependent upon Department of Health and Hospitals' approval and may be closed at any time by the Louisiana Department of Wildlife and Fisheries.

Vessels and Vehicles

- Speedboat racing and water skiing are prohibited.
- All boat traffic shall honor no wake zones and shall keep wave wash to a minimum.
- Pulling boats over or around levees, dams or water control structures is prohibited.
- Jet skis and airboats are prohibited.

U.S. ARMY CORPS OF ENGINEERS INDIAN BAYOU AREA

Recreational crawfishing is permitted from Feb. 1 through Aug. 31 with an additional permit required. The permit is available Jan. 1.

LOUISIANA REQUIRED BOATING EQUIPMENT CHECKLIST

	PWCS	BOATS LESS THAN 16 FEET	BOATS 16 FEET TO LESS THAN 26 FEET
Registration on Board	✓	✓	✓
Validation Decals Displayed	✓	✓	✓
PFDs: Type I, II or III	√ 1	√ 2,4,6	√ 2,6
PFDs: Type IV			✓
Engine Cut Off Device	✓	5	5
Type B Fire Extinguishers	✓	✓	✓
Navigation Lights	3	✓	✓
Horn, Whistle or Bell			✓
Daytime Visual Distress Signals			√ 8
Nighttime Visual Distress Signals	3	8	8
Backfire Flame Arrestor	√	7	7
Ventilation System	√	✓	✓
Muffler/Underwater Exhaust	✓	✓	✓

- 1. Those on personal watercraft (PWC) must wear a USCG approved Type I, II, III or V personal flotation device (PFD) at all times.
- 2. Children 16 years of age and younger must wear a USCG approved Type I, II or III PFD while underway on a vessel less than 26 feet long.
- 3. Certain items are not applicable to PWCs because PWCs are not allowed to operate between sunset and sunrise.
- 4. All persons onboard a motorboat less than 16 feet which is being propelled by a hand tiller outboard motor are required to wear a USCG approved Type I, II, III or V PFD while the motorboat is underway.
- 5. A motorboat less than 26 feet with a hand tiller outboard motor in excess of 10 horsepower designed to have or having an engine cut-off switch must have the engine cut-off switch link attached to the operator, the operator's clothing, or the operator's PFD, if worn, while the motor is running and the vessel is underway.
- Persons engaged in water sports, which includes but is not limited to water skiing, being towed on a tube, wake boarding, wake surfing, etc. must wear a USCG approved Type I, II, III or V PFD. An inflatable PFD does not meet the requirements.
- 7. Required for inboards and stern drivers only.
- 8. Required on federally controlled waters (offshore, tidal coastal areas).

BOATER EDUCATION

All persons born after Jan. 1, 1984 are required to complete a NASBLA approved boating education course to operate a motorboat over 10 horsepower and must carry proof of such when operating the motorboat. A motorboat may be operated if any person on board or participating in any boating activity from the motorboat is over the age of 18, and if required to have completed a boating course, has completed the required boating safety course.



TO REPORT MISSING/OVERDUE BOATERS, REPORT A BOAT CRASH INCIDENT OR REPORT VIOLATIONS, PLEASE CALL 1-800-442-2511.


LOUISIANA DEPARTMENT OF WILDLIFE & FISHERIES LAW ENFORCEMENT DIVISION



FRESH FISH, FROM OUR WATERS TO YOUR TABLE

Still have questions about the safety of seafood from the Gulf of Mexico? Get all the facts on the Louisiana Seafood Safety Plan by visiting www.GulfSource.org. GulfSource is a single resource online for you and your family to learn about the seafood testing that has been conducted since the start of the 2010 BP Deepwater Horizon Oil Spill. At the time of publication, nearly 2,500 samples of shrimp, crab, finfish, oysters, water and soil had been tested by Louisiana state agencies. Concerned about the seafood you harvested from the Gulf of Mexico? Call 1-800-442-2511 or e-mail us at askus@gulfsource.org.

Knowing what you're eating is important to your safety and that of your family. Get the most up-to-date fish consumption advisories by visiting www.dhh.la.gov or by calling the Department of Health and Hospitals' Office of Public Health toll-free at 1-888-293-7020. Additional mercury and water health advisories are also available from the Department of Environmental Quality by visiting www. deq.la.gov.





LOUISIANA DEPARTMENT OF WILDLIFE & FISHERIES

P.O. Box 98000 Baton Rouge, LA 70898 225-765-2800

Bobby Jindal, Governor Robert J. Barham, Secretary

Lois Azzarello, *Undersecretary* Jimmy Anthony, *Assistant Secretary* Randy Pausina, *Assistant Secretary*

DIVISION ADMINISTRATORS

Kenneth Ribbeck, Wildlife
Bob Love, Coastal & Non-game Resources
Joe Shepard, Fisheries
Col. Winton Vidrine, Enforcement

WILDLIFE AND FISHERIES COMMISSION

Stephen W. Sagrera, Chairman
Stephen J. Oats
Billy Broussard
Ronald Graham
Michael C. Voisin
Ann L. Taylor

For updated information and the latest regulations, visit us online at www.wlf.louisiana.gov.

HELP STOP POACHING

REPORT GAME VIOLATIONS

Operation Game Thief 1-800-442-2511

24 hours a day - 7 days a week

2	Commercial Fishing Licenses

Commercial License Fees
About Commercial Licenses4
Charter Fishing Guide Licenses5
Wholesale/Retail Seafood Dealers and Retail Seafood Dealer
Licenses, Restaurants and Fresh Products License6

9 Definitions

12 General Regulations and Information

Saltwater-Freshwater Line	14
Measuring Fish	15

16 Freshwater Commercial Fishing

20 Saltwater Commercial Fishing

26 Other Commercial Activities

Commercial	Crabbing	26
	Shrimping	
	Oystering	
	Amphibians	

33 WMA and Refuge Regulations

34 Boating Information

Voluntary Gulf of Mexico Communications Protocol......34

DISCLAIMER

This publication is not an official copy of the laws in effect and should not be utilized or relied upon as such. It does represent an attempt by the publisher to present, as a public service, a partial summary of some of the laws in effect at the time of the printing of this publication. Substantive changes to the law may very well occur following the printing of this publication. For these reasons, the accuracy of the information contained within this publication cannot be guaranteed and the reader is cautioned that it is his responsibility to apprise himself of the laws in effect at any given time. These laws include those contained within the Louisiana Revised Statutes, particularly Title 56, the official regulations of the Louisiana Wildlife and Fisheries Commission, federal laws, and any local or parish ordinances. State laws can be viewed on the legislative website: www. legis.state.la.us/.

Fishing regulations on state Wildlife Management Areas and Refuges may differ from those contained in this pamphlet. Consult the Wildlife Management Area Regulations portion of this pamphlet or contact the nearest Department office for WMA regulations.

This public document was published at a total cost of \$?????. 300,000 copies of this public document were published in the first printing at a cost of \$. This document was published by the Louisiana Department of Wildlife and Fisheries, 2000 Quail Drive, Baton Rouge, LA to inform Louisiana residents and non-residents as to the rules and regulations governing the fishing resources of the State of Louisiana. This material was printed in accordance with the standards for printing by state agencies established pursuant to R.S. 43:31. Printing of this material was purchased in accordance with the provisions of Title 43 of the Louisiana Revised Statutes.

Regulations of the U.S. Department of the Interior and U.S. Department of Commerce strictly prohibit unlawful discrimination in departmental federally assisted programs on the basis of race, color, national origin, age, or handicap. Any person who believes he or she has been discriminated against in any program, activity, or facility operated by a recipient of federal assistance should write to: Director, Office for Equal Opportunity, U.S. Department of the Interior, Washington D.C. 20240.

COMMERCIAL FISHING LICENSES

COMMERCIAL LICENSE FEES

All commercial licenses expire on December 31 each year, unless otherwise noted.

	Resident	Non-Resident
Commercial Fisherman's License	\$55	\$460
Apprentice	\$27.50	\$230
Vessel License (required south of saltwater line)	\$15	\$60
Mussel Harvester Permit (captain only)	\$100	\$1,000
Oyster Harvester Permit (captain only)	\$100	\$400
Oyster Tong (per tong)	\$30	\$240
Oyster Dredge (per dredge)	\$25	\$200
Public Oyster Seed Ground Vessel Permit	\$15	\$60
Calcasieu Lake Oyster Harvester Permit	Free	Free
Shrimp Trawl (per trawl)	\$25	\$100
Butterfly Net (per net)	\$25	\$100
Skimmer Net (per net)	\$25	\$100
Shrimp Gear Fee (one-time annually)	\$10	\$40
Senior Commercial License (residents 70 years and older - see page 5 for additional requirements)	\$20	N/A
Hoop Net (any legal number)	\$25	\$100
Freshwater Fish Seine (any legal number)	\$25	\$100
Freshwater Trammel Net (any legal number)	\$25	\$100
Freshwater Gill Net (any legal number)	\$25	\$100
Freshwater Shrimp Net License	\$25	N/A
Dip Net	\$25	\$100
Crab Trap (any legal number)	\$25	\$100
Crab Trap Gear Fee	\$10	\$40
Crab Drop Net	\$25	\$100
Slat Trap (any legal number)	\$25	\$100
Minnow Trap (any legal number)	\$25	\$100
Eel Pot (any legal number)	\$25	\$100
Cans, Buckets, Pipes, Drums (any legal number)	\$25	\$100
Cast Net	\$25	\$100
Set Lines (trot, bush, etc any legal number)	\$25	\$100
Flounder Gig (per gig)	\$25	\$100
Spear Gun (per spear gun)	\$25	\$100
Mullet Permit (captain only)	\$100	\$400
Mullet Strike Net (per net)	\$250	\$1,000
Freshwater Shad Seine	\$25	\$100

	Resident		Non-Resident			
Shad Gill Net	\$25		\$100			
Pompano Permit (captain only)	No Fee		No Fee			
Pompano Strike Net (per net)	\$250		\$1,000			
Saltwater Rod and Reel (any legal number)	\$250		\$1,000			
Shark Permit	No Fee		No Fee			
Spotted Seatrout Permit	\$100		\$400			
Traversing Permit	No Fee		No Fee			
Purse/Menhaden Seine (per seine)	\$505		\$2,020			
Crawfish Traps (any legal number)	\$25		\$100			
Out-of-State Oyster Landing Permit	\$100		\$100			
Special Bait Dealer Permit	\$110		N/A			
Wire Net (any legal number)	\$2	25	\$100			
Bow and Arrow Gear	\$2	25	\$	5100		
Garfish Gig (per gig)	\$2	25	\$	5100		
CHARTER LICENSE	FEES					
Charter Boat Fishing Guide (up to 6 passengers)	\$2	50	\$1	1,000		
Charter Boat Fishing Guide (more than 6 passengers)	\$5	00	\$2	2,000		
Mothership License (carrying up to 6 skiffs)	\$1,000		\$1,000			
Mothership License (carrying more than 6 skiffs)	\$2,	000	\$2	2,000		
Charter Skiff License (per skiff - 2 persons per skiff limit)	\$50		\$50			
DEALER LICENSE	DEALER LICENSE FEES					
	Resident	Non- Resident	4-year Resident	4-year Non- Resident		
Seafood Wholesale/Retail Dealer - Business	Resident \$250			"		
Seafood Wholesale/Retail Dealer - Business Seafood Wholesale/Retail Dealer - Vehicle		Resident	Resident	Resident		
	\$250	Resident \$1,105	Resident \$1,000	Resident \$4,420		
Seafood Wholesale/Retail Dealer - Vehicle	\$250 \$250	\$1,105 \$1,105	\$1,000 \$1,000	\$4,420 \$4,420		
Seafood Wholesale/Retail Dealer - Vehicle Seafood Retail Dealer - Business	\$250 \$250 \$105	\$1,105 \$1,105 \$405	\$1,000 \$1,000 \$420	\$4,420 \$4,420 \$1,620		
Seafood Wholesale/Retail Dealer - Vehicle Seafood Retail Dealer - Business Seafood Retail Dealer - Vehicle	\$250 \$250 \$105 \$105	\$1,105 \$1,105 \$1,105 \$405 \$405	\$1,000 \$1,000 \$420 \$420	\$4,420 \$4,420 \$1,620 \$1,620		
Seafood Wholesale/Retail Dealer - Vehicle Seafood Retail Dealer - Business Seafood Retail Dealer - Vehicle Seafood Transport - Wholesale/Retail Dealer	\$250 \$250 \$105 \$105 \$30 \$30	\$1,105 \$1,105 \$405 \$405 \$30	\$1,000 \$1,000 \$420 \$420 \$120 \$120	\$4,420 \$4,420 \$1,620 \$1,620 \$120		
Seafood Wholesale/Retail Dealer - Vehicle Seafood Retail Dealer - Business Seafood Retail Dealer - Vehicle Seafood Transport - Wholesale/Retail Dealer	\$250 \$250 \$105 \$105 \$30 \$30 Resi	\$1,105 \$1,105 \$405 \$405 \$30 \$30	\$1,000 \$1,000 \$420 \$420 \$120 \$120 Non-	\$4,420 \$4,420 \$1,620 \$1,620 \$120 \$120		
Seafood Wholesale/Retail Dealer - Vehicle Seafood Retail Dealer - Business Seafood Retail Dealer - Vehicle Seafood Transport - Wholesale/Retail Dealer Seafood Transport - Retail Dealer	\$250 \$250 \$105 \$105 \$30 \$30 Resi	\$1,105 \$1,105 \$405 \$405 \$30 \$30 dent	Resident \$1,000 \$1,000 \$420 \$420 \$120 Non-	\$4,420 \$4,420 \$1,620 \$1,620 \$120 \$120 \$120		
Seafood Wholesale/Retail Dealer - Vehicle Seafood Retail Dealer - Business Seafood Retail Dealer - Vehicle Seafood Transport - Wholesale/Retail Dealer Seafood Transport - Retail Dealer Wholesale Out-of-State Crab Shipping	\$250 \$250 \$105 \$105 \$30 \$30 Resi \$1	\$1,105 \$1,105 \$405 \$405 \$30 \$30 dent	Resident \$1,000 \$1,000 \$420 \$420 \$120 \$120 Non-l	\$4,420 \$4,420 \$1,620 \$1,620 \$120 \$120 \$120 Resident		
Seafood Wholesale/Retail Dealer - Vehicle Seafood Retail Dealer - Business Seafood Retail Dealer - Vehicle Seafood Transport - Wholesale/Retail Dealer Seafood Transport - Retail Dealer Wholesale Out-of-State Crab Shipping Retail Out-of-State Crab Shipping	\$250 \$250 \$105 \$105 \$30 \$30 Resi \$1	\$1,105 \$1,105 \$405 \$405 \$30 \$30 dent 00	Resident \$1,000 \$1,000 \$420 \$420 \$120 \$120 \$120 \$120	\$4,420 \$4,420 \$1,620 \$1,620 \$120 \$120 \$120 \$120		
Seafood Wholesale/Retail Dealer - Vehicle Seafood Retail Dealer - Business Seafood Retail Dealer - Vehicle Seafood Transport - Wholesale/Retail Dealer Seafood Transport - Retail Dealer Wholesale Out-of-State Crab Shipping Retail Out-of-State Crab Shipping Seafood Transport - Commercial Fisherman	\$250 \$250 \$105 \$105 \$30 \$30 Resi \$1	\$1,105 \$1,105 \$405 \$405 \$30 \$30 dent 00 00	Resident \$1,000 \$1,000 \$420 \$420 \$120 Non-	\$4,420 \$4,420 \$1,620 \$1,620 \$120 \$120 \$120 \$130 \$130 \$130		
Seafood Wholesale/Retail Dealer - Vehicle Seafood Retail Dealer - Business Seafood Retail Dealer - Vehicle Seafood Transport - Wholesale/Retail Dealer Seafood Transport - Retail Dealer Wholesale Out-of-State Crab Shipping Retail Out-of-State Crab Shipping Seafood Transport - Commercial Fisherman Fresh Products (Commercial Fisherman License required)	\$250 \$250 \$105 \$105 \$30 \$30 Resi \$1 \$1	\$1,105 \$1,105 \$405 \$405 \$30 \$30 dent 00 00	Resident \$1,000 \$1,000 \$420 \$420 \$120 \$120 Non-l	\$4,420 \$4,420 \$1,620 \$1,620 \$120 \$120 \$120 \$120 \$120		
Seafood Wholesale/Retail Dealer - Vehicle Seafood Retail Dealer - Business Seafood Retail Dealer - Vehicle Seafood Transport - Wholesale/Retail Dealer Seafood Transport - Retail Dealer Wholesale Out-of-State Crab Shipping Retail Out-of-State Crab Shipping Seafood Transport - Commercial Fisherman Fresh Products (Commercial Fisherman License required) Fresh Products - Spouse	\$250 \$250 \$105 \$105 \$30 \$30 Resi \$1 \$1 \$3	\$1,105 \$1,105 \$405 \$405 \$30 \$30 dent 00 00 30	Resident \$1,000 \$1,000 \$420 \$420 \$120 Non- \$	\$4,420 \$4,420 \$1,620 \$1,620 \$120 \$120 \$120 \$120 \$120 \$140 \$100 \$100 \$100 \$100 \$100		
Seafood Wholesale/Retail Dealer - Vehicle Seafood Retail Dealer - Business Seafood Retail Dealer - Vehicle Seafood Transport - Wholesale/Retail Dealer Seafood Transport - Retail Dealer Wholesale Out-of-State Crab Shipping Retail Out-of-State Crab Shipping Seafood Transport - Commercial Fisherman Fresh Products (Commercial Fisherman License required) Fresh Products - Spouse Domesticated Aquatic Organism License (fish farming)	\$250 \$250 \$105 \$105 \$30 \$30 Resi \$1 \$1 \$2 \$2 \$2 \$3 \$3 \$3 \$3 \$3 \$3 \$3 \$3 \$3 \$3 \$4 \$4 \$4 \$4 \$4 \$4 \$5 \$4 \$5 \$4 \$5 \$4 \$5 \$4 \$4 \$4 \$4 \$4 \$4 \$4 \$4 \$4 \$4 \$4 \$4 \$4	\$1,105 \$1,105 \$405 \$405 \$30 \$30 dent 00 00 30	Resident \$1,000 \$1,000 \$420 \$420 \$120 \$120 \$120 \$120 \$120	\$4,420 \$4,420 \$1,620 \$1,620 \$120 \$120 \$120 \$120 \$120 \$1400 \$100 \$100		
Seafood Wholesale/Retail Dealer - Vehicle Seafood Retail Dealer - Business Seafood Retail Dealer - Vehicle Seafood Transport - Wholesale/Retail Dealer Seafood Transport - Retail Dealer Wholesale Out-of-State Crab Shipping Retail Out-of-State Crab Shipping Seafood Transport - Commercial Fisherman Fresh Products (Commercial Fisherman License required) Fresh Products - Spouse Domesticated Aquatic Organism License (fish farming) Reptile and Amphibian Collector (under 16)	\$250 \$250 \$105 \$105 \$30 \$30 Resi \$1 \$1 \$2 \$2 \$2 \$3 \$3 \$3 \$3 \$3 \$3 \$3 \$3 \$3 \$3 \$3 \$3 \$3	\$1,105 \$1,105 \$405 \$405 \$30 \$30 dent 00 00 30 20 55	Resident \$1,000 \$1,000 \$420 \$420 \$120 \$120 Non-l	\$4,420 \$4,420 \$1,620 \$1,620 \$120 \$120 \$120 \$120 \$120 \$1400 \$100 \$100 \$100 \$100 \$100 \$1400 \$1400 \$1400 \$1400		
Seafood Wholesale/Retail Dealer - Vehicle Seafood Retail Dealer - Business Seafood Retail Dealer - Vehicle Seafood Transport - Wholesale/Retail Dealer Seafood Transport - Retail Dealer Wholesale Out-of-State Crab Shipping Retail Out-of-State Crab Shipping Seafood Transport - Commercial Fisherman Fresh Products (Commercial Fisherman License required) Fresh Products - Spouse Domesticated Aquatic Organism License (fish farming) Reptile and Amphibian Collector (under 16) Reptile and Amphibian Collector (16 years of age and older)	\$250 \$250 \$105 \$105 \$30 \$30 Resi \$1 \$1 \$2 \$2 \$2 \$3 \$2 \$3 \$3 \$3 \$4 \$4 \$4 \$4 \$4 \$4 \$4 \$4 \$4 \$4 \$4 \$4 \$4	\$1,105 \$1,105 \$405 \$405 \$30 \$30 dent 00 00 30 20 55	Resident \$1,000 \$1,000 \$420 \$420 \$120 \$120 Non- \$ \$ \$ \$ \$ \$ \$ \$ \$ \$ \$ \$ \$ \$ \$ \$ \$ \$ \$	\$4,420 \$4,420 \$1,620 \$1,620 \$120 \$120 \$120 \$120 \$120 \$120 \$120 \$1		
Seafood Wholesale/Retail Dealer - Vehicle Seafood Retail Dealer - Business Seafood Retail Dealer - Vehicle Seafood Transport - Wholesale/Retail Dealer Seafood Transport - Retail Dealer Wholesale Out-of-State Crab Shipping Retail Out-of-State Crab Shipping Seafood Transport - Commercial Fisherman Fresh Products (Commercial Fisherman License required) Fresh Products - Spouse Domesticated Aquatic Organism License (fish farming) Reptile and Amphibian Collector (under 16) Reptile and Amphibian Collector (16 years of age and older) Reptile and Amphibian Wholesale/Retailer Dealer	\$250 \$250 \$105 \$105 \$30 \$30 Resi \$1 \$1 \$2 \$2 \$2 \$2 \$2 \$2 \$2 \$2 \$2 \$2 \$2 \$2 \$2	\$1,105 \$1,105 \$405 \$405 \$30 \$30 dent 00 00 30 20 55 15 10 25	Resident \$1,000 \$1,000 \$420 \$420 \$120 \$120 Non-I	\$4,420 \$4,420 \$1,620 \$1,620 \$120 \$120 \$120 \$120 \$120 \$120 \$120 \$1		
Seafood Wholesale/Retail Dealer - Vehicle Seafood Retail Dealer - Business Seafood Retail Dealer - Vehicle Seafood Transport - Wholesale/Retail Dealer Seafood Transport - Retail Dealer Wholesale Out-of-State Crab Shipping Retail Out-of-State Crab Shipping Seafood Transport - Commercial Fisherman Fresh Products (Commercial Fisherman License required) Fresh Products - Spouse Domesticated Aquatic Organism License (fish farming) Reptile and Amphibian Collector (under 16) Reptile and Amphibian Collector (16 years of age and older) Reptile and Amphibian Wholesale/Retailer Dealer Reptile and Amphibian Transport Non-Resident Reptile and Amphibian Wholesale/Retail Dealer	\$250 \$250 \$105 \$105 \$30 \$30 Resi \$1 \$1 \$2 \$2 \$3 \$4 \$3 \$4 \$4 \$4 \$5 \$4 \$5 \$6 \$1 \$1 \$1 \$1 \$1 \$1 \$1 \$1 \$1 \$1 \$1 \$1 \$1	\$1,105 \$1,105 \$405 \$405 \$30 \$30 dent 00 00 30 20 55 15 10 25 05	Resident \$1,000 \$1,000 \$420 \$420 \$120 \$120 Non- \$ \$ \$ \$ \$ \$ \$ \$ \$ \$ \$ \$ \$	\$4,420 \$4,420 \$1,620 \$1,620 \$120 \$120 \$120 \$120 \$120 \$120 \$120 \$1		

	Resident	Non-Resident	
Alligator Parts Retailer (expires June 30)	\$5	\$5	
Mussel Buyer's Permit	\$150	\$600	
Oyster Cargo Vessel Permit	\$250	\$1105	
OTHER LICENSE FEES			
Non-game Quadruped - Exhibitor	\$10	\$10	
Non-game Quadruped - Breeder	\$25	\$25	
Game Breeder (\$50 inspection fee to raise birds of prey)	\$25	N/A	
Fur Buyer (expires June 30)	\$25	\$100	
Fur Dealer (\$500 deposit is required of residents and \$1,000 for non-residents - expires June 30)	\$150	\$300	
Resident Hunting Preserve (expires June 30)	\$200	N/A	

NOTICE TO FISHERMEN AND BOATERS

With increasing frequency, introduced aquatic plants are creating serious aquatic habitat problems in many areas of the state. Help do your part by taking a few simple steps to stop the spread of harmful aquatic plants:

- Check boats (live wells, ice chests, fishing tackle, etc.) and trailers for the presence of aquatic vegetation before leaving the launch site.
- If present, remove all plant material and dispose of it in a manner that will prevent introduction into other water bodies.

ABOUT COMMERCIAL LICENSES

A COMMERCIAL FISHERMAN'S LICENSE IS NON-TRANSFERABLE.

REQUIREMENTS TO ENGAGE IN COMMERCIAL FISHING

- Persons and vessels engaged in commercial fishing activities for which a license is required shall show an original, valid license upon demand to duly authorized agents of the Louisiana Department of Wildlife and Fisheries (LDWF).
- The person in charge of the operation of each vessel engaged in commercial fishing activities must have, in his possession, and in his name, a valid, original Commercial Fisherman's License.
- This person must also have in his possession a gear license indicating that the applicable gear fee has been paid, and if fishing south of the saltwater line (see page 14), a valid original vessel license.
- If harvesting oysters, mullet with a mullet strike net, mussels, spotted seatrout, shark, or pompano, a commercial fisherman must also have in his possession, and in his name, the applicable Oyster Harvester's License, Mullet Permit, Mussel Harvester Permit, Spotted Seatrout Permit, Shark Permit or Pompano Permit.
- Vessels harvesting oysters on the public oyster seed grounds or reservations, except those in Calcasieu Lake or Sabine Lake, must have a valid Oyster Seed Ground Vessel Permit, which is issued to the vessel owner for the vessel. The person in charge of operation of each vessel engaged in the commercial taking of oysters from Calcasieu Lake (Cameron Parish) must hold a valid Calcasieu Lake Oyster Harvester Permit.

PERSONS TAKING FISH, WHETHER RECREATIONALLY OR COMMERCIALLY, AND PERSONS INVOLVED IN THE FISH INDUSTRY, INCLUDING WHOLESALE/RETAIL DEALERS AND TRANSPORTERS, AND VESSELS INVOLVED IN THE FISH INDUSTRY MUST BE LICENSED.

ABOUT THE COMMERCIAL FISHERMAN'S LICENSE

- A commercial fisherman taking fish, including bait species, from state waters or possessing fish in the state must purchase and possess a commercial fisherman's license.
- All persons on board a vessel with commercial rod and reel in use must possess a valid commercial fisherman's license.
- A licensed commercial fisherman may only sell to a whole-sale/retail dealer. Any commercial fisherman may transport
 his catch to licensed Louisiana wholesale/retail dealers
 located within the state. A commercial fisherman may sell his
 own catch in-state to the consumer with a fresh products
 license issued by LDWF.
- It is unlawful for the owner of a licensed commercial fishing vessel to permit any person not holding a valid, original commercial fisherman's license to operate such licensed vessel while the vessel is engaged in commercial fishing or while in possession of fish for sale in the waters of the state. Violation subjects the vessel owner to revocation of license and seizure of the vessel and all catch and equipment aboard.
- Helpers or persons assisting or engaged in operations while aboard commercial fishing vessels need not have a

Commercial Fisherman's License in their name as long as the captain or owner of the vessel (while aboard the vessel) has in his name a valid and original Commercial Fisherman's License.

ABOUT THE SENIOR COMMERCIAL FISHERMAN AND GEAR LICENSE

- This license is for resident commercial fishermen who are 70 years of age or older.
- It includes gear licenses.
- This license is non-transferable.
- Permits are not included.
- The crab trap gear fee is required if the senior commercial fisherman will use crab traps, and the shrimp gear fee is required if using shrimp trawls, skimmers, or butterfly nets.

ABOUT THE FRESH PRODUCTS LICENSE

- A commercial fisherman with a valid license must also possess a Fresh Products License if selling fish to a consumer within the state.
- A commercial fisherman may purchase a secondary Fresh Products License that will allow the commercial fisherman to continue to fish while the spouse sells the catch.
- Persons with a Fresh Products License may only sell to the consumer, and are required to maintain "trip ticket" records and file monthly reports as required in the "reporting section" on page 8.

GEAR LICENSES ARE NON-TRANSFERABLE WHEN QUALIFICATIONS EXIST.

ABOUT THE COMMERCIAL GEAR LICENSE

- Only a licensed commercial fisherman can purchase a Commercial Gear License, except for a menhaden purse seine. A commercial fisherman must possess a valid and original Commercial Gear License whenever using or possessing such gear on the fishing grounds.
- A Gear License is required for each piece of gear or each type of gear in use or in possession, whichever is applicable.
- Gear licenses are temporarily transferable to a person holding a valid Commercial Fisherman's License and of the same residency status (gear licenses issued to a resident fisherman cannot be transferred to a non-resident). Violation of this rule

- subjects the commercial gear licensee to revocation of the commercial gear license and seizure of gear.
- No Commercial Gear License shall be issued to any nonresident whose domiciliary state prohibits the use of similar commercial fishing gear.

ABOUT THE COMMERCIAL VESSEL LICENSE

- A vessel must be licensed whenever engaged in commercial fishing or whenever possessing fish for sale in the saltwater areas of the state.
- Vessel licenses are issued in the name of the owner (person having legal ownership of the vessel; includes association, corporation, partnership, or other legal entity) of the vessel and shall list the owner's name and address, the vessel name and registration or documentation number, and any other information required by LDWF.

ABOUT COMMERCIAL LICENSE/PERMIT APPLICATION PROCEDURES

- License/permit applicants must complete and sign an application form, available by contacting the LDWF Commercial License Section at 225-765-2898.
- Resident applicants must provide proof of residency as stated on page 9 (definition #5).
- Non-residents must provide proof of residency as stated on page 10 (definition #47).
- To apply by mail:
 - Payment for license fees must be in the form of money order or cashier's check payable to the "Louisiana Department of Wildlife and Fisheries."
 - Applications applied for by mail may take up to two weeks for processing.
- To apply in person:
 - License/permits may be applied for in person at the following location:

LDWF Headquarters 2000 Quail Drive

Baton Rouge, LA 70808

- Office hours are 8:15 a.m. to 4:15 p.m. Monday through Friday.
- NOTE: an original valid license/permit must be in possession in order to engage in the licensed/permitted activity.
 Under no circumstance is a copy of a license/permit or application and/or proof of payment thereof acceptable in lieu of the original license/permit.

ABOUT SALTWATER CHARTER FISHING GUIDE LICENSES

NEW APPLICANTS MUST APPLY IN PERSON IN THE BATON ROUGE OFFICE ONLY. RENEWALS MAY BE MAILED IN OR HANDLED IN PERSON AT THE BATON ROUGE LOCATION ONLY.

- Resident and non-resident guides operating charter fishing vessels in saltwater areas of the state must possess a Charter Boat Fishing Guide License.
- To qualify for purchase of a Charter Boat Fishing Guide License, the captain of a charter vessel must present the following items:

- A valid captain's license issued by the U.S. Coast Guard,
- · A valid driver's license, and
- A Louisiana Recreational Fishing License.
- The Guide License is valid for one year beginning January 1 of each year and ending December 31.
- A saltwater guide may not possess a Spotted Seatrout Permit.

ABOUT MOTHERSHIP LICENSE

 A Mothership License shall be required for charter fishing operation which does not have a charter boat fishing guide present and consists of a large vessel carrying small skiffs that will be used by no more than two people for fishing purposes.

- The main motorized vessel shall carry a Mothership License and the captain must have a valid Captain's License issued by the U.S. Coast Guard on his person.
- In addition, each skiff is required to have a Charter Skiff License, which identifies the charter vessel to which it is attached.
- A licensed skiff shall only be used for fishing purposes while the charter vessel with which it is identified is located in Louisiana territorial waters.
- The Mothership License and the Charter Skiff License are valid for one year, beginning on January 1 of each calendar year and expiring on December 31 of the same calendar year.
- Licensing requirements for individuals fishing under the direction of a mothership operation or a charter guide are listed in the Recreational Fishing Regulations pamphlet or at www.wlf.louisiana.gov.

ABOUT WHOLESALE/RETAIL SEAFOOD DEALERS AND RETAIL SEAFOOD DEALER LICENSES, RESTAURANTS AND FRESH PRODUCTS LICENSE

"Fish" (in quotation marks) in this section means all finfish, shellfish and crustaceans.

LICENSE REQUIREMENTS

Wholesale/Retail Seafood Dealers

Definition

- Any individual person, firm, association, corporation, partnership or any legal entity recognized by law that buys or handles by any means whatsoever any species of "fish"/seafood whether fresh, frozen, processed, or unprocessed in Louisiana for sale or resale, including bait species, whether on a commission basis or otherwise.
- Wholesale/retail seafood dealers include, but are not limited to, any person who makes sales of seafood on a wholesale basis, including any dock, distributor, broker, fish factory, platform, processing plant, or anyone shipping fish out of or into the state for resale.

Permitted Activities

• A wholesale/retail seafood dealer is the only licensee who can legally purchase "fish" from a commercial fisherman and resell such fish.

Additional Information

- Wholesale/retail seafood dealers are required to abide by regulations of any activity in which they engage.
- Wholesale/retail seafood dealers are not required to obtain a Reptile and Amphibian Dealer's License. They are however, required to abide by regulations of those particular activities.
- If a Wholesale/Retail Dealer's License is in the name of an individual, the license is only valid for that individual.

How to Apply

Individuals applying for a new Wholesale/Retail Dealer's
License in a business name must submit a copy of their
occupational license or the registration certificate filed
with the Secretary of State, if Federal Tax ID is not
obtained.

Selling Outside Louisiana

 Any wholesale/retail seafood dealer who exports or attempts to export outside the state of Louisiana any crabs, softshell crabs, boiled crabs, containerized crabmeat, or containerized pasteurized crabmeat shall be required to purchase a Wholesale Out-of-State Crab Shipping License in addition to his Wholesale/Retail Dealer's License. The Wholesale Out-of-State Crab Shipping License shall be issued in the same manner as a Wholesale/Retail Seafood Dealer's License and shall be issued only to a person who is a licensed wholesale/retail seafood dealer.

Retail Seafood Dealers

Definition

Any individual person, firm association, corporation, partnership, or any legal entity recognized by law that only buys, acquires or handles by any means whatsoever any species of "fish"/seafood whether fresh, frozen, processed, or unprocessed in Louisiana for sale.

Purchasing Seafood Product

- Retail seafood dealers shall only purchase "fish"/seafood from a licensed Louisiana wholesale/retail seafood dealer.
- When purchasing "fish"/seafood from out-of-state sellers and bringing the fish into Louisiana, "fish"/seafood shall only be purchased from those persons legally licensed to sell fish in that state. When out of state sellers bring fish into Louisiana they must be legally licensed in Louisiana.

About Sale of Seafood by Dealers

- Retail seafood dealers may only sell "fish"/seafood directly to the consumer for personal or household use. Retail seafood dealers are not authorized to make wholesale transactions (sales intended to be resold).
- Restaurants or grocers that sell raw "fish" such as oysters
 or sushi are required to obtain a Retail Seafood Dealer's
 License if purchasing such "fish" from a licensed wholesale/retail seafood dealer.
- If a Retail Seafood Dealer's License is in the name of an individual, the license is only valid for that individual.
- Retail seafood dealers are not authorized to purchase fish from a commercial fisherman.

Selling Outside of Louisiana

- Any retail seafood dealer who exports or attempts to export outside of the state of Louisiana any crabs, softshell crabs, boiled crabs, containerized crabmeat, or containerized pasteurized crabmeat shall be required to purchase a Retail Out-of-State Crab Shipping License in addition to his Retail Dealer's License.
- The Retail Out-of-State Crab Shipping License shall be issued in the same manner as the Retail Seafood Dealer's License and shall be issued only to a person who is a licensed retail seafood dealer.

Wholesale/retail seafood dealers and retail seafood dealers may purchase a license for a four-year period at four times the cost of the annual license fee.

Restaurants and Retail Grocers

Details

 Restaurants and retail grocers who only purchase "fish"/ seafood whether fresh, frozen, processed, or unprocessed from a licensed Louisiana wholesale/retail seafood dealer and only sell such "fish" fully prepared by cooking for immediate consumption by the consumer are exempt from these license requirements.

Requirements

- Restaurants and retail grocers who pick up "fish"/seafood directly from wholesale/retail seafood dealers themselves and transport such "fish"/seafood are required to purchase a Retail Seafood Dealer's License and applicable transport license(s).
- Persons exempt from license requirements are required to maintain records as provided below in the section detailing record keeping requirements.

PURCHASES/SALES

Wholesale/Retail Seafood Dealers

- Dealers shall only purchase from a validly licensed commercial fisherman or another licensed wholesale/retail seafood dealer.
- When purchasing species of "fish"/seafood from commercial fisherman for which a permit is required, they may only purchase "fish"/seafood from those commercial fisherman who possess the required permit.
 - Permits include but are not limited to: mullet, reef fish, shark, spotted seatrout, tuna, etc., (permits include both state and federal).

Out-of-State Purchases/Sales

- When purchasing "fish"/seafood from out-of-state sellers and bringing the "fish"/seafood into Louisiana, "fish"/seafood shall only be purchased from those persons legally licensed to sell "fish"/seafood in that state.
- When out-of-state sellers bring "fish"/seafood into Louisiana they must be legally licensed in Louisiana.
- Persons out-of-state purchasing "fish"/seafood in Louisiana for resale regardless of the type of transportation used must possess a Louisiana Wholesale/Retail Seafood Dealer's License.
- Out-of-state buyers purchasing "fish"/seafood for resale from a Louisiana licensed wholesale/retail seafood dealer are not required to be licensed when receiving the shipment by that licensed wholesale/retail seafood dealer.
- Purchase of Federally Regulated Species
 - Wholesale/retail seafood dealers may be required to obtain certain federal permits when purchasing federally regulated species from commercial fisherman.
 - For information regarding federal permits, contact 727-570-5326 or 1-888-USA-TUNA.

Commercial Fishermen

- Commercial fishermen who sell their catch to anyone other than a Louisiana licensed wholesale/retail seafood dealer or transport their catch out-of-state are required to purchase and possess a Wholesale/Retail Seafood Dealer's License and are required to comply with all regulations governing wholesale/ retail seafood dealers.
- A validly licensed commercial fisherman may sell his catch to a consumer within the state if he is also the holder of a valid Fresh Products License.

Exemptions

- Persons who produce and harvest catfish or crawfish in private ponds shall not be required to possess any license in order to sell their crawfish or catfish.
- Any person may purchase crawfish or catfish from persons who harvest crawfish or catfish in private ponds.
- A seafood Wholesale/Retail Dealer's License is required to purchase catfish or crawfish to be resold.
- Persons who harvest crawfish or catfish in private ponds shall not be required to possess any license to transport their own crawfish or catfish from the private pond to the first point of sale.

Non-Licensed Restaurants and Retail Grocers

- About the sales/purchases as a non-licensed restaurant or retail grocer:
 - Non-licensed restaurants and retail grocers shall only purchase "fish"/seafood from licensed Louisiana wholesale/retail seafood dealers (see exemptions).
 - If a restaurant or retail grocer purchases "fish"/seafood from out of state they shall possess a Wholesale/Retail Seafood Dealer's License or a Retail Seafood Dealer's License.
 - Restaurants or retail grocers who pick up "fish"/seafood directly from wholesale/retail seafood dealers themselves and transport such "fish"/seafood are required to purchase a Retail Seafood Dealer's License and applicable transport license.

Record Keeping Requirements of Wholesale/ Retail Seafood Dealers, Retail Seafood Dealers, Fresh Products Licensees, Restaurants and Retail Grocers

- Records must be kept and maintained in English and shall include the following:
 - The quantity and species of "fish"/seafood (fresh, frozen, processed or unprocessed) acquired must be kept and maintained.
 - The date the "fish"/seafood was acquired, and the full name and license number of the commercial fisherman, wholesale/retail dealer or the out-of-state seller from whom the "fish"/seafood was acquired, and
 - The quantity and species of "fish"/seafood sold, and the name and license number of the person to whom the "fish"/ seafood was sold.
- When sold to the consumer, the records shall indicate the quantity, species and date, and shall state the "fish"/seafood was sold to the consumer.
- Records shall be maintained for three years, and shall be available and open to inspection by LDWF.
- Purchases made from fishermen, for which a permit is required, shall document the commercial fisherman's permit number on the records.
- When creel limits apply to commercial species, records shall also indicate the number by head count of such species.
- Wholesale/retail seafood dealers purchasing from commercial fishermen and fresh products licensees are required to document such transactions on LDWF-issued trip tickets.

REPORTING

Monthly Returns to LDWF

- Any wholesale/retail seafood dealer buying "fish" or seafood from anyone other than a licensed wholesale/retail seafood dealer or fresh products licensee must complete trip tickets documenting each transaction.
- On or before the 10th of each month, the dealer shall submit all the previous month's trip tickets and a submission sheet.
- Computerized trip tickets are available to wholesale/retail dealers.
- For more information on monthly dealer reports or computerized trip tickets call 225-765-2371.
- All "fish"/seafood purchased by a wholesale/retail seafood dealer from persons other than licensed wholesale/retail seafood dealers, which are not reported as required are deemed to have been illegally possessed or purchased by the purchasing wholesale/retail seafood dealer.

Oyster Severance Tax

- Wholesale/retail seafood dealers purchasing oysters from persons harvesting oysters in Louisiana are responsible for and shall pay an Oyster Severance Tax on or before the 10th day of the following month.
- Contact LDWF at 225-765-2655.

Shrimp Excise Tax

About the Tax

 La. R.S. 56:506 enacted in the 2002 Regular Session of the Louisiana Legislature requires an excise tax on all saltwater shrimp taken from state waters and on all shrimp imported into the state.

How the Tax is Assessed

- Domestic Shrimp
 - The tax is assessed at the rate of 15 cents per barrel of 210 pounds or 210 pounds equivalence.
 - If the heads have been removed the shrimp will be computed at 125 pounds per barrel or its equivalence.
- · Imported Shrimp
 - Imported peeled shrimp will be computed at 75 pounds per barrel. Payment of the excise tax is by the first wholesale/retail dealer to whom the shrimp is first delivered.
 - On imported shrimp brought to cold storage, the tax is to be paid by the dealer storing, brokering, or distributing the shrimp.

Paying Shrimp Excise Tax

- Shrimp excise taxes shall be payable to LDWF on or before the 10th day of the month following the date of sale.
- Upon failure to pay excise taxes when due, a penalty of 10 percent per month, not exceeding 30 percent in the aggregate, calculated upon the excise tax due, shall be levied and collected by LDWF in addition to the tax due.
- If there is a delinquency in the filing of reports and in the payment of taxes due as required above, demand for payment shall be made by LDWF as soon thereafter as possible, coupled with the warning that the license of the delinquent shall be revoked unless report is made and taxes paid.
- After demand for payment and warning, LDWF may seize any shrimp or parts of products thereof in the possession of a person liable for taxes and penalties due and sell them for payment of the tax and penalties.

- Any surplus from the proceeds of sale, after deducting all
 costs and charges, taxes, and penalties due, shall be paid to
 the owner of the shrimp or parts or products thereof seized.
- At any time after demand for payment and warning the licenses of any person who fails to make monthly reports and to pay excise taxes due shall be revoked by LDWF and shall remain until all reports are made and all taxes due are paid with accrued penalties.
- Any person who refuses or fails to pay the excise taxes due or to make monthly reports as aforesaid, and whose license has been revoked, is hereby prohibited from buying and selling or otherwise engaging in the disposition of shrimp or parts or products thereof and other seafood under the jurisdiction of LDWF.

Shipping Requirements

- All vehicles used for the commercial transportation of "fish"/ seafood must be marked with the name and address of the company.
- Shipments containing "fish" shall be plainly marked; records, tags or certificates to show the names of the consignor and the consignee, with an itemized statement of the number of pounds of "fish" or seafood and the names of each kind or species contained therein, must accompany all shipments of "fish"/seafood.
- All operators and drivers of any form of commercial transport who are in the act of loading, unloading, or transporting "fish"/seafood shall have in their possession one of the following licenses:

• Commercial Fisherman's License

 This is only applicable for a commercial fisherman transporting his own catch to a wholesale/retail seafood dealer.

• Transport License

- Seafood Transport Licenses can only be purchased by and in the name of a person holding a valid Louisiana Commercial Fisherman's License, Seafood Wholesale/ Retail Dealer's License, or Seafood Retail Dealer's License.
- May be used if purchased in connection with a Wholesale/ Retail Seafood Dealer's License authorizes to deliver "fish"/seafood to and for a wholesale dealer.
- May be used if purchased in connection with a Retail Seafood Dealer's License only valid to pick up "fish"/ seafood from a licensed wholesale/retail seafood dealer and transport product to the place of business of the retail seafood dealer.
- May be used if purchased in connection with a Commercial Fisherman's License, only valid to transport that commercial fisherman's catch to a wholesale/retail seafood dealer to be sold for that commercial fisherman. Dealers are responsible for all activities that take place under authority of a transport license issued in the name of that dealer.

• Wholesale/Retail Seafood Dealers Vehicle License

- This is applicable for all activities of wholesale/retail seafood dealers.
- Vehicles commercially shipping seafood out of state must have a Wholesale/Retail Seafood Dealer's License or a Transport License purchased in connection with a Wholesale/ Retail Seafood Dealer's License.

DEFINITIONS

- 1. Angle: to fish with rod, fishing pole, or hook and line, with or without a reel.
- 2. Bait Seine: a net measuring no more than 30 feet in length with a mesh size not exceeding 1/4-inch mesh bar, 1/2-inch mesh stretched, and operated solely by foot without any mechanical device, pulley or mechanical assistance whatsoever.
- 3. Bait Species: all species of fish and other aquatic life utilized for bait.
- 4. Bandit Gear: vertical hook-and-line gear with rods attached to a vessel and with line retrieved by manual, electric or hydraulic reels.
- 5. **Bona Fide Resident:** any person who has resided in Louisiana continuously during the 12 months immediately prior to the date on which he applies for any license and who has manifested his intent to remain in this state by establishing Louisiana as his legal domicile, as demonstrated by compliance with all of the following, as applicable:
 - · If registered to vote in Louisiana.
 - If licensed to drive a motor vehicle, he is in possession of a valid Louisiana drivers license.
 - If owning a motor vehicle located within Louisiana, he is in possession of a valid Louisiana registration for that vehicle.
 - If earning an income, he has filed a Louisiana state income tax return and has complied with state income tax laws and regulations.
 - As to a corporation or other legal entity, a resident shall be any which is incorporated or otherwise organized under, and subject
 to, the laws of Louisiana, and is domiciled in Louisiana and has a permanent physical location of business in Louisiana where
 records are held.
 - Any person, corporation, or other legal entity which possesses a resident license from any other state or country shall not qualify for a resident license in Louisiana.
- **6. Butterfly Net:** a fixed, frame-mounted net, used to fish near surface waters, which is suspended from the side or sides of a boat, pilings, floats, rafts, or shore installation.
- 7. Can: a metal container of not more than 55-gallon capacity which is set for the purpose of taking fish.
- 8. Cast Net: a light circular net of vegetable or synthetic materials and weighted around its perimeter that is thrown by hand over the water.
- 9. Charter Boat Fishing Guide: any person who operates a vessel for hire and derives income from the bringing of recreational fishermen upon waters in saltwater areas within the state for the purpose of taking fish.
- 10. Circle Hook: a fishing hook designed and manufactured so that the point is turned perpendicularly back to the shank to form a generally circular or oval shape.
- 11. Commercial Fish: all designated freshwater commercial fish and designated saltwater commercial fish found in the waters of the state.
- **12. Commercial Fisherman:** any person who derives income from harvesting fish. "Income" as used herein shall not include a prize or award offered as a prize in a fishing tournament. (See also "Non-resident Commercial Fisherman")
- 13. Common Carrier: any agency or person transporting passengers or property of any description for hire.
- 14. Crab Dropnet: any device constructed with vegetable, synthetic, or metal fibers and without flues or throat, attached to a wire frame that forms a net basket and is used for the purpose of taking crabs. This device shall be operated solely by hand and fished in a stationary, passive manner.
- **15. Crab Trap:** a cube-shaped device, constructed of wire, no larger than 30 inches on any side, and with either a bait box or materials providing cover or shelter for peeler crabs. The entrance funnels must extend no further than 7 inches into the inside of the trap, with the openings to the entrance funnels on the vertical wall of the trap such that the horizontal diameter of each opening is at least one and one-half times the vertical diameter of the opening.
- **16.** Crawfish Net: any device constructed with vegetable or synthetic material without flues or throats attached to a wire frame that forms a net basket and is used for taking crawfish.
- 17. Crawfish Trap: any device constructed of coated wire with the opening of the throats or flues not exceeding 2 inches and which is used for the sole purpose of taking crawfish. Crawfish traps are typically of the pillow style or cone style with minimum mesh size no smaller than 3/4 inch by 11/16 inch.
- **18.** Crawfish Farmer: a person who farms or cultivates crawfish commercially in private ponds.
- 19. Crawfish Harvester: a person who harvests wild crawfish commercially without participating in the growing of the crawfish.
- 20. De-hooking Device: a device intended to remove a hook embedded in a fish to release the fish with minimum damage.
- 21. Dip Net: a net, usually a deep mesh bag of vegetable or synthetic materials, on a fixed frame not to exceed 3 feet in diameter attached to a handle and worked exclusively by hand without any mechanical assistance and by no more than one individual.
- 22. Eel Pot: any device not to exceed 48 inches in length and with an outside mesh size not smaller than 1/2 inch, constructed with throats or flues not larger than 3 inches in diameter at their narrowest point and not larger than 5 inches in diameter at their widest point, and which is used solely for the purpose of taking eel. No lead or wing shall be connected to or used in conjunction with any eel pot. Any fish other than eel taken in this gear must be immediately returned unharmed to the water.
- 23. Federal Exclusive Economic Zone (EEZ): zone which falls within a line conterminous with the seaward boundary of each of the coastal states and a line drawn in such a manner that each point on it is 200 nautical miles from the baseline from which the territorial sea is measured.
- 24. Finfish (noun): any of numerous cold-blooded aquatic vertebrates that characteristically swim with fins, breathe with gills, and are covered with skin or scales.
- 25. Fish (noun): all finfish, shellfish, and crustaceans, and all other species of aquatic life.
- **26. Fish Dealer Retail:** persons, excluding restaurants, purchasing fish or seafood whether whole, dressed, or fresh frozen for sale within the state to the consumer only.

9

27. Fish Dealer - Wholesale: persons purchasing fresh or frozen fish for resale to dealers or to ship out of state.

- **28. Fishing Gear:** any vessel and any equipment, whether or not attached to a vessel, which is used in the commercial handling or harvesting of living marine resources.
- 29. Fork Length: distance from tip of snout to midline of caudal fin. Used to measure some fish with deeply forked tails, such as amberiack.
- **30. Freshwater Recreational Fish:** any species of freshwater fish taken for recreational purposes.
- 31. Freshwater Commercial Fish: any species of freshwater fish taken by a commercial fisherman. Freshwater commercial fish do not include any species of game fish.
- **32. Fyke Net:** any cone-shaped net of vegetable or synthetic fibers having throats or flues that are stretched over a series of rings or hoops to support the webbing, with vertical panels of net wings set obliquely on one or both sides of the mouth of the cone-shaped net
- **33. Game Fish:** all of the following species of freshwater and saltwater fish:
 - Freshwater game fish:
 - Largemouth bass (Micropterus salmoides)
 - Spotted bass (Micropterus punctulatus)
 - Shadow bass (*Ambloplites ariommus*)
 - Black or white crappie (*Pomoxis nigromaculatus*, *P. annularis*)
 - White bass (Morone chrysops)
 - Yellow bass (Morone mississippiensis)
 - Striped bass (Morone saxatilis)
 - Hybrid striped bass (striped bass-white bass cross or striped bass-yellow bass cross)
 - Any species of bream (*Lepomis spp.*)
 - Saltwater game fish:
 - Any sailfish (IstiopharusIstiophorus platypterus)
 - Blue marlin (Makaira indica)
 - Black marlin (Makaira nigricans)
 - Striped marlin (*Tetrapturus audax*)
 - Hatchet marlin (*Tetrapturus spp.*)
 - White marlin (Tetrapturus albidus)
 - Red drum (Sciaenops ocellatus)
- **34. Gill Net**: any net of one or more layers not customarily used for shrimp or menhaden fishing, with a mesh of such size and design as to be used primarily to catch or entangle fish by the gills or other bony projections.
- **35. Hook:** any curved or bent device attached to a line for the purpose of taking fish or alligator and consisting of not more than one eye and one shank with no more than three barbs.
- **36.** Hoop Net: a cone-shaped net of vegetable or synthetic materials having throats or flues and which are stretched over a series of rings or hoops to support the webbing.
- **37.** Lead or Wing Net: a panel of netting of any mesh size or length, with or without weights and floats, attached to one or both sides of the mouth of a cone-shaped net having flues or throats, and set so as to deflect or guide fish toward the mouth of the net.
- 38. Length (of seines, trawls, or other netting): the full measure of the extended net as in use or in possession on the fishing grounds, when measured along the cork line between the points where the webbing is attached to the rope at either end, and does not include the additional rope used for pulling the net or attaching it to the arm-poles or trawl boards.
- 39. Licensee: any resident or non-resident lawful holder of an effective license duly issued under the authority of LDWF.
- **40. Longline Gear:** a line which is over 440 yards long to which gangions and hooks are attached that is deployed horizontally and which may be retrieved by an electric or hydraulic hauler. Longline gear shall not mean a trotline as defined in R.S. 56:8(101).
- 41. Lower Jaw Fork Length (LJFL): longest distance from tip of lower jaw to midline of caudal fin. Used to measure billfish such as marlin and swordfish.
- **42. Menhaden Seine:** a purse seine used to take menhaden and herring-like species.
- **43. Mesh Size:** the full measure of the mesh as found in use when measured as follows:
 - Bar measure is the length of the full bar stretched from the near side of one knot to the far side of the other after being tarred, treated, or otherwise processed.
 - Stretched measure is the full-stretched distance from the near side of one knot to the far side of the opposite knot diagonally across the mesh. This measurement shall not be applicable to weaved or woven nets commonly used for menhaden fishing. In woven nets, stretched measure is the full-stretched distance of the opening of the mesh; bar measure is one half of stretched measure.
- **44. Minnow Trap:** any device with throats or flues not to exceed 1 inch in width which is used for the sole purpose of taking minnows for bait.
- **45. Monofilament:** a single untwisted synthetic filament.
- **46. Mullet Strike Net:** a gill net that is not more than 1,200-feet long and with a mesh size of not less than 3 1/2 inches stretched that is not anchored or secured to the water bottom or shore and which is actively worked while being used. A mullet strike net shall not be an unattended net as defined in R.S. 56:8 (102).
- **47. Non-resident Commercial Fisherman:** means any person who is not a bona fide resident as that term is defined by R.S. 56:8 (69). (See "Bona Fide Resident")
- **48. Non-resident Commercial Fishing Boat:** any boat or vessel registered in any state other than Louisiana, or which has not continually been registered in this state for a period of more than 12 months, or which is not owned by any person who is a bona fide resident, and which is used for the purpose of taking or assisting in taking or catching fish from the waters of this state for pay or for the purpose of sale, barter, or exchange.

- **49. Pompano Strike Net:** a gill net that is not more than 2,400-feet long and with a mesh size of not less than 5 inches stretched that is not anchored or secured to the water bottom or shore and which is actively worked while being used. A pompano strike net shall not be an unattended net as defined in R.S. 56.8(102).
- **50. Possess:** in its different tenses, the act of having in possession or control, keeping, detaining, restraining, or holding as owner, or as agent, bailee, or custodian for another. When possession of fish or other wildlife is prohibited, reference is made equally to such fish or other wildlife coming from without the state as to those taken within the state.
- **51. Processing:** any method of preparing fish or fish products for market including drying to a point of dehydration, canning, salting, packing or packaging of alligators or parts, breading, freezing, and cooking for immediate consumption, but not simple packing of fresh fish in a sack, bag, package, crate, box, lug, or vat.
- **52. Purse Seine:** any net or device commonly known as a purse seine and/or ring net that can be pursed or closed by means of a drawstring or other device that can be drawn to close the bottom of the net or the top of the net or both. Such nets are constructed of mesh of such size and design as not to be used primarily to entangle fish by the gills or other bony projection.
- **53. Recreational Purpose:** a purpose other than deriving or attempting to derive an income of any kind from the harvest of fish. "Income" as used herein shall not include a prize or award offered as a prize in a fishing tournament.
- **54. Reptiles and Amphibians:** native turtles, snakes, lizards, frogs, toads, and salamanders.
- 55. Saltwater Commercial Fish: any species of saltwater fish taken for commercial purposes. Saltwater commercial fish do not include any species of game fish.
- 56. Saltwater Recreational Fish: any species of saltwater fish taken for recreational purposes.
- **57. Saltwater Fish:** all species of finfish which normally inhabit the saline waters of the marine and estuarine environment for most of their life cycle.
- **58. Seine:** any net used to enclose or entrap fish either in a bag or where its ends are pulled together on a vessel or a shore and constructed with a mesh of such size and design as not to be used primarily to entangle fish by the gills or other bony projections (see "Purse Seine").
- **59. Shad Gill Net:** a net having a mesh size no less than 2 inches stretch and no more than 4 inches stretched. May not exceed 1,200 feet in length and must have attached to each end a one-gallon jug painted international orange and with the words "Shad Gill Net" in black, and must have waterproof tags with the name and license number of the fisherman in accordance with R. S. 56:320(F).
- **60. Shad Seine:** seine with a mesh size not less than 1-inch bar and 2 inches stretched and not more than 2-inch bar and 4 inches stretched. A shad seine may not be constructed of monofilament.
- **61. Shellfish:** an aquatic, invertebrate species having a shell. These species include, but are not limited to, oysters, clams, crawfish, shrimp, crabs, and other mollusks and crustaceans.
- **62. Skimmer Net:** a net attached on two sides to a triangular frame and suspended from or attached to the sides of a boat, with one corner attached to the side of the boat and one corner resting on the water bottom. A ski and one end of the lead line are attached to the corner of the frame that rests on the water bottom and the other end of the lead line is attached to a weight, which is suspended from the bow of the boat.
- **63. Slat Trap:** any device, used solely for the capture of catfish, which is cylindrical, rectangular or square in cross section configuration, constructed of slats forming the length of the trap, with at least one pair of slats spaced at least 1 inch apart from each other on at least three sides of the trap and which is no more than 6 feet in length, 2 feet in diameter or width and which has one or more cone-shaped throats, flues, or entrances.
- **64. Slot Limit:** protective size limits denoting that fish within the range, inclusive of stated measurements, must be returned to the water immediately.
- **65. Strike Net:** any gill net, trammel net, or seine not anchored or secured to the water bottom or shore, and which is actively worked while being used.
- **66. Take:** in its different tenses, the attempt or act of hooking, pursuing, netting, capturing, snaring, trapping, shooting, hunting, wounding, or killing by any means or device.
- 67. Test Trawl: a trawl which is not more than 16-feet along the corkline or 20-feet along the leadline.
- **68. Total Length:** the longest measurable distance from the outermost portion of the snout lengthwise to the outermost portion of the caudal fin.
- **69. Trammel Net:** any device composed of layers of netting material attached to one or more float lines or one or more weighted bottom lines, with the layers being constructed of fine mesh and of larger mesh so that a fish attempting to pass through the device pushes the smaller mesh through the larger mesh creating a pocket or compartment in which the fish is entrapped, entangled, or restricted.
- **70. Transport:** in its different tenses, the act of shipping, attempting to ship, receiving, or delivering for shipment, transporting, conveying, carrying, or exporting by air, land or water, or by any means whatsoever.
- 71. Trawl: any net, generally funnel-shaped, pulled through the water or along the bottom with otter boards to spread the mouth open while being fished. The term "trawl" also means and includes plumb staff beam trawls that do not exceed 16 feet, and that do not use otter boards but are held open laterally by a horizontal beam and vertically by two vertical beams (plumb staffs), and that are used while the vessel is under way.
- 72. Trigger: any tension-loaded rubber band or spring device that contains several feet of line and a hook or hooks, which is baited and set, and which automatically hooks and plays a fish.
- 73. Trotline: any set line which is 440 yards or less to which hoop drops are tied at various intervals or gangions and hoods are attached and which may be retrieved manually or by electric or hydraulic haulers.
- **74.** Unattended Net: any net in the water to which the licensee thereof cannot be immediately located for identification within 200 feet thereof.
- 75. Venting Device: a device intended to deflate the abdominal cavity of a fish to release the fish with minimum damage.
- 76. Wing Net: See "Lead Net."
- 77. Wire Net: a cone-shaped net of vegetable or synthetic materials, with a mesh no less than 1 inch square or 2 inches stretched, having throats or flues and that is stretched over wire of 5-inch mesh or greater to support the webbing.

GENERAL REGULATIONS & INFORMATION

INTRODUCTION

The following digest includes a summary of certain relevant statutes contained in Title 56 of the Louisiana Revised Statutes and relevant rules and regulations adopted by the Louisiana Wildlife and Fisheries Commission and the Secretary of LDWF. The Secretary of LDWF is authorized to implement additional restrictions in emergency situations in order to protect fish and wildlife resources.

Have a specific question that you don't see answered here? Call an enforcement office to speak with someone directly.

- Baton Rouge 225-765-2999
- Minden 318-371-3049
- Monroe 318-362-3102
- Pineville 318-487-5634
- Lake Charles 337-491-2580
- Opelousas 337-948-0257
- Thibodaux 985-447-0821
- New Orleans 504-284-2023

FISHING OFFSHORE

Ensuring you are fishing in the right places and for the right species in offshore waters is essential. Not sure where you can and can't fish or what you can fish for off the Louisiana coast in the Gulf of Mexico? Get the info directly from the federal agencies

that regulate these offshore waters listed below. A federal recreational permit is also required for certain species; information on obtaining permits is available with the Highly Migratory Species Division listed below.

- Gulf of Mexico Fishery Management Council
 - www.GulfCouncil.org
 - 1-888-833-1844
- National Marine Fisheries Service, Southeast Regional Office
 - 727-824-5305
- National Marine Fisheries Service Highly Migratory Species Division (for tunas, billfishes, swordfish, and sharks)
 - www.nmfspermits.com
 - 1-888-872-8862

SPECIALLY REGULATED AREAS

In addition to the general statewide fishing regulations, state wildlife refuges and wildlife management areas, national refuges, federal waters of the Gulf of Mexico, and certain local areas may have special regulations or restrictions on fishing. For more complete information, see your local wildlife enforcement agent or the current Hunting Regulations pamphlet.

RESTRICTIONS AND METHODS OF TAKING FRESHWATER AND SALTWATER FISH

LEGAL METHODS FOR TAKING COMMERCIAL FINFISH

- Any pole
- Line
- The device known as yo-yo
- The device known as a trigger device
- Handline
- Any trotline wherein hooks are not less than 24 inches apart
- Legal slat traps
- Legal cans
- Legal minnow traps
- Legal seines
- Legal nets
- · Bows and arrows
- By any skin diver in saltwater or fresh water, when submerged in the water and using standard spearing equipment
- Commercial saltwater rod and reel, in saltwater areas as defined in R.S. 56:322 (see License prerequisites for requirements)
- Eel pots and other legal gear may be used for taking eel for commercial purposes only in areas of the state south of the saltwater line and in designated saltwater lakes, excluding Lake Maurepas.

- LDWF may issue permits to fish eel pots in these otherwise prohibited areas under provisions in the underutilized species act. For more information, contact an enforcement officer.
- * Certain species of finfish have specific regulations regarding gear and have permits required for harvest.

ILLEGAL METHODS FOR TAKING FISH

- Spears (except for taking flounder in saltwater areas and garfish)
- Poisons
- Stupefying substances or devices
- Explosives
- Guns
- Tree-topping devices
- Lead nets (except lead nets are permitted on hoop nets when set in overflowed regions when the water is out of the actual bed of the natural stream or lake and the hoop net is set 500 feet from the actual stream bed)
- Electricity or any instrument or device capable of producing an electrical current used in shocking said fish
- Snagging devices (not including bow and arrow)
 - Exceptions:
 - · Catfish may be taken by means of snagging devices.

 Garfish may be taken by means of spears, and bows and arrows.

It shall be unlawful to possess any of the prohibited instruments, weapons, substances, or devices set out herein above with the intent to take fish in violation of the provisions of this section.

ADDITIONAL INSTRUCTIONS AND MANDATES FOR USAGE OF CERTAIN GEAR

- No nets or beam trawls used for taking fish or shrimp from saltwater areas of the state shall be left unattended, except legal nets or trawls which are attached to a wharf at a bona fide inhabitable camp, which shall be tagged with an LDWF issued tag.
- Hoop nets, without leads, may be left unattended in the saltwater areas of the state for the sole purpose of taking legal commercial catfish species.
- No person shall possess or have on board any vessel a gill net, trammel net, strike net, or seine in the saltwater areas of the state, except as provided in R.S. 56:333 for the commercial taking of mullet, R.S. 56:320.3 for traversing, or R.S. 56:406 for the commercial taking of pompano.
- No person shall use or deploy within the state territorial waters bandit gear or longline gear. A person may possess bandit gear or longline gear aboard a vessel within state territorial waters so long as such gear is not in use or deployed to take fish. No person shall possess fish taken within the state territorial waters using bandit gear or longline gear.
- No person shall take or attempt to take fish by means of an elevated trotline, except in exempt areas. Contact a local wildlife enforcement agent for information on exempt areas.

MORE ABOUT PERMITTED FISHING PRACTICES

- All fishing operations shall be conducted in such a way that the nests of fish or the natural hiding places of young fish are not destroyed.
- Nets shall not be hauled out upon the shore in such a way that any fish which may happen to be taken therein cannot be returned to the waters without injury.

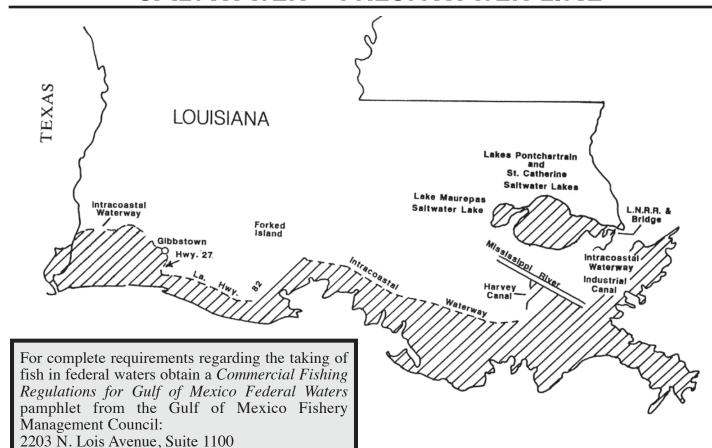
KEEPING FREE PASSAGE WHILE FISHING

- No person shall obstruct the free passage of fish in any of the streams, lakes, bayous, or in any body of water including crevasses, coulees, and canals in marsh and swamp areas of the state by any means whatsoever, provided that the provisions of this section shall not apply to water control structures or dams for the retention of water for conservation purposes.
- No obstructions including trawls, butterfly nets, fyke nets, wings or leads, seines, gill nets, or trammel nets, which interfere with the free passageway of fish as defined herein, shall be set within 500 feet of the mouth of any inlet or pass, or within 500 feet of any water control structures, dams, or weirs.
- Wings and leads are permitted on hoop nets in overflowed regions where the water is out of the actual bed of the natural stream or lake but not within the restricted 500-foot area. The possession of fish caught in leads or wings is prohibited.

Wings and leads on hoop nets south of the saltwater line, as defined in R.S. 56:322(A), are permitted. However, the use of monofilament leads or wings shall be prohibited south of the saltwater line. No pair of wings or leads shall be within 100 feet of each other and no single lead shall exceed 25 feet in length. Free passageway for fish means a minimum passageway opening of 5 feet in width extending from the surface to the bottom of the water in the deepest portion of the water.

The Louisiana Marine Resources Conservation Act of 1995, Act 1316 of the 1995 Regular Legislative Session, changed many aspects of commercially harvesting saltwater finfish. Persons involved in these activities should contact LDWF's Enforcement Division for accurate information.

SALTWATER - FRESHWATER LINE



Tampa, FL 33607

Phone: 813-348-1630.

E-mail: gulfcouncil.org.

Web: www.gulfcouncil.org

THE SALTWATER-FRESHWATER LINE

The saltwater-freshwater line in Louisiana extends from the Texas state line all the way east to the Mississippi state line. The areas north of this saltwater-freshwater line are deemed freshwater. Those areas south of the described line, including a number of saltwater lakes and waterway, are legally considered saltwater. Although the actual levels of salt in the water may differ from day to day due to tides and shifts in wind and currents, in most cases, the flora and fauna found on either side of the line differ dramatically. A detailed description of determining where the saltwater-freshwater line follows so that you may abide by fishing regulations for each area. As with any regulation issue, please contact your local enforcement officer with any questions you may have.

LOUISIANA SALTWATER LINE DEFINITION

The Intracoastal Waterway from the Texas-Louisiana boundary to its junction with Louisiana Highway 27 at Gibbstown, and then south to Louisiana Highway 82, and then east to its junction with the Intracoastal Waterway at Forked Island, the Intracoastal Waterway from Forked Island to Bayou Barataria to the Harvey Canal, the Harvey Canal to the Mississippi River, the Mississippi River to the Industrial Canal, the Industrial Canal to the Intracoastal Waterway, the Intracoastal Waterway to the Rigolets in Orleans Parish to the Louisville & Nashville Railroad bridge,

the Louisville & Nashville Railroad right-of-way from the Orleans Parish line to the Mississippi state line.

The areas south of the above described line, plus the saltwater lakes known as Lake Maurepas, Lake Pontchartrain, Lake St. Catherine, Chef Menteur Pass (except that seven-tenths of a mile section from Bayou Sauvage south to the Intracoastal Waterway), the Rigolets, Unknown Pass, Pass Manchac, Intracoastal, and that portion of the Calcasieu Ship Channel from the Intracoastal Waterway south to the Gulf of Mexico, shall be designated as saltwater areas.

Persons fishing and/or possessing saltwater fish in these areas are required to have a saltwater fishing license in addition to the basic fishing license (Source Title 56, Section 302.1). Persons fishing for and/or possessing freshwater fish in saltwater areas are not required to hold a saltwater license.

FEDERAL WATERS (EEZ)

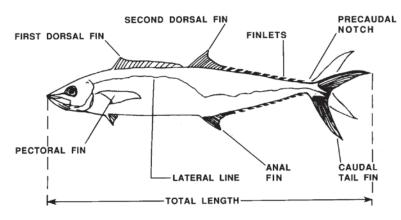
Louisiana state waters generally extend out about three miles from the nearest land, but in some cases extend further. Federal Exclusive Economic Zone (EEZ) waters extend from that point out to 200 miles from the coast. A very easy way to tell if you are in state or federal waters is to pull up to the nearest platform. If the platform is in state waters it will have a placard with a State Lease Number. If the platform is in federal waters it will be designated with an OCS number. By utilizing a block map you can also estimate your position. The platform will be designated with an area and block number. For instance if you see ST-128 X, OCS 00498 you will be in federal waters at South Timbalier 128 platform X.

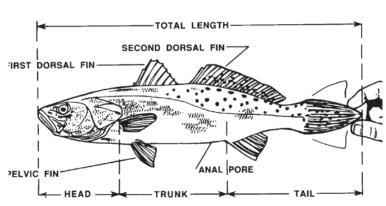
HOW TO MEASURE A FISH

Use these guidelines to measure a fish correctly (refer to illustrations):

- 1. Place the fish on its side on a flat board with the jaw closed.
- **2. Total Length** Measure in a straight line from the tip of the snout to the extreme tip of the tail fin. Adjust the tail by rotating (*Example 1*) or by squeezing (*Example 2*) to obtain the maximum length of the fish (*Illustration 1*).
- 3. Fork Length Measure in a straight line from the tip of the snout to the fork of the tail (*Illustration* 2).
- **4. Lower Jaw Fork Length** Measure in a straight line the length from the tip of the lower jaw to the fork of the tail (*Illustration 3*).
- **5. Curved Fork Length** Measure from the tip of the upper jaw to fork of tail measured along the contour of the middle of the body (*Illustration 4*).
- 6. Carcass Length Measure the curve from posterior edge of gill opening to anterior portion of caudal keel (*Illustration 4*).

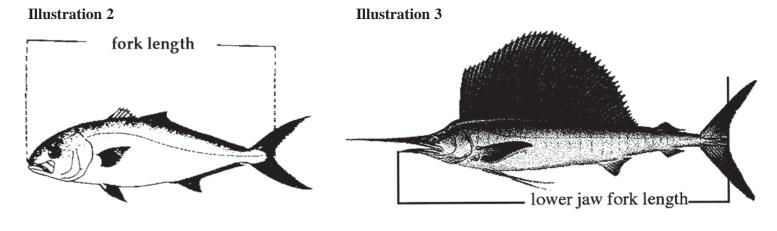
Illustration 1

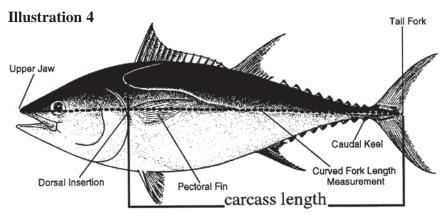




Example 1. Total length measurement.

Example 2. Total length measurement.





FRESHWATER COMMERCIAL FISHING

SIZE AND TAKE LIMITS

Commercial fishermen must return all undersized fish to waters without injury. Any commercial species for which there is no specified size limit may be taken in any size and quantity.

Five percent of each species of commercial fish by number may be smaller than the legal limit, EXCEPT channel catfish of which 10 percent by number may be smaller than the legal limit.

Commercial fishermen, wholesale/retail seafood dealers, retail seafood dealers, restaurants, or retail grocers shall not sell, purchase, barter, trade or exchange or attempt to sell, purchase, barter, trade, or exchange undersized fish.

The following are size and take limits by freshwater species along with additional take restrictions:

- BLUE CATFISH (Ictalurus furcatus)
 - 12 inches minimum total length
- BUFFALO (*Ictiobus spp.*)
 - 16 inches minimum total length.
- CHANNEL CATFISH (Ictalurus punctatus)
 - 11 inches minimum total length, 8 inches collar boned
- FLATHEAD CATFISH (Pylodictis olivaris)
 - 14 inches minimum total length
- FRESHWATER DRUM (Aplodinotus grunniens)
 - 12 inches minimum total length
- BOWFIN (Amia calva)
 - 22 inches minimum total length

- Fishermen are prohibited, while on the water, from possessing bowfin eggs (roe) that are not naturally connected to a whole fish.
- The taking of bowfin with nets or bowfin body parts, including eggs (roe), is prohibited during the months of December, January, and February, EXCEPT in Assumption, Avoyelles, Iberville, Pointe Coupee, Terrebonne, Tangipahoa, and West Baton Rouge parishes, and in the areas know as Bayou Courtableau, Bayou Teche, Lake Dauterive, Lake Fausse Point, Vermilion River, Carencro Bayou, Queue de Tortue Bayou, Bayou Nez Pique, Mermentau River, Bayou Lacassine, Sabine River, and the Atchafalaya Basin Floodway that is bounded by the east and west levees of the Atchafalaya Basin and is south of U.S. Highway 190.

MULLET

- May be taken in hoop nets in the freshwater areas of the state
- Mullet taken in freshwater may not be possessed in saltwater, at night, or taken with a hoop net with leads on it.
- PADDLEFISH (Polyodon spathula)
 - Commonly called spoonbill catfish. Taking or possession of whole or any body parts, including roe (eggs) is prohibited.
- PALLID, ATLANTIC, AND SHOVELNOSE STURGEON
 - Taking or possession of whole or any body parts, including roe is prohibited.
- FROGS
 - See "Reptiles and Amphibians" section.

METHODS OF TAKE

FRESHWATER COMMERCIAL FISHING GEAR

All commercial fishing by means of gill nets, seines, strike nets and trammel nets is prohibited in Lake Charles, Moss Lake and Prien Lake. These areas remain open for the use of hoop nets and trot or set lines.

Permitted Gear for Commercial Freshwater Fishing

Cast Net: any cast net used for commercial purposes.

Crawfish Trap: any device constructed of coated wire with the opening of its throats or flues not exceeding 2 inches used for the sole purpose of taking crawfish. Crawfish traps are typically of the pillow style or cone style with minimum mesh size no smaller than 3/4 inch by 11/16 inch.

Gill Net: minimum mesh of not less than 3 inches square or 6 inches stretched after treating with tar or copper. No gill net in use shall exceed 1,200 feet in length.

Hoop Net: mesh of not less than 1-inch square or 2 inches stretched after treating with tar or copper.

Seine: minimum mesh of not less than 2 inches square or 4 inches stretched after treating with tar or copper. No seine in use shall exceed 1,200 feet in length.

Shad Gill Net: only shad and skipjack herring may be taken with special shad gill net licenses in Lake Palourde, Lake Verret, Lac Des Allemands, all of the waterways in Iberville Parish, and those portions of the parishes of Iberia, St. Martin, and St. Mary located between the guide levees of the Atchafalaya Basin, but is specifically not authorized to do so in the streams, bayous, canals, and other water bodies connected with the specified lakes. However, a commercial fisherman may keep other commercial fish species up to a maximum of 25 fish. All fish on board the vessel shall have the head and caudal fin intact. A single shad gill net having a mesh size no less than 1-inch bar or 2 inches stretched and no more than 2-inch bar or 4 inches stretched may be used per licensee per vessel. The net may not exceed 1,200 feet in length and must have attached to each end a one-gallon jug painted international orange and with the words "Shad Gill Net" in black, and must have waterproof tags with the name and license number of the fisherman in accordance with R. S. 56:320(F). Each shad gill net shall be placed at least 50 feet from the tree line. The net cannot be left unattended. The season will be closed from July through October each year. Shad and skipjack may be taken after sunset and before sunrise during open season. However, there shall be no commercial taking of shad or skipjack on any Saturday or Sunday. During the open season, there shall be no daily take or possession limit for the commercial harvest of shad and skipjack by properly licensed shad gill net commercial fishermen. Only strike fishing is authorized. Once deployed, the shad gill net shall remain stationary until fish are being removed from the net or the net is retrieved from the water.

Shad Seine: shad, skipjack herring and any other legal-sized freshwater commercial fish may be taken with a shad seine. All fish on board the vessel shall have the head and caudal (tail) fin intact. A single shad seine having a mesh size no less than 1-inch bar and 2 inches stretched and not more than 2-inch bar and 4 inches stretched, not constructed of monofilament, may be used per licensee, per vessel and cannot be left unattended. The net may not exceed 1,200 feet in length and must have attached to each end a one-gallon jug painted international orange and with the words "Shad Seine" in black lettering and must have waterproof tags with the name and license number of the fisherman in accordance with R.S. 56:320(F). A shad seine may only be fished in the freshwater areas of the state, but it shall not be used in the bodies of water where seine use is prohibited, nor the Pearl River or the Pearl River navigational canal. There shall be no daily take or possession limit for the commercial harvest of shad and skipjack taken by properly licensed shad seine commercial fishermen.

Slat Trap: any device, used solely for the capture of catfish, which is cylindrical, rectangular or square in cross section configuration, constructed of slats forming the length of the trap, with at least one pair of slats spaced at least 1 inch apart from each other on at least three sides of the trap and which is no more than 6 feet in length, 2 feet in diameter or width and which has one or more cone-shaped throats, flues, or entrances.

Trammel Net: minimum mesh of not less than 3 inches square or 6 inches stretched after treating with tar or copper. No trammel net in use shall exceed 1,200 feet in length.

Trotline: hooks must be a minimum of 24 inches apart. Use of elevated trotlines is prohibited in certain areas.

Wire Net: mesh size must not be less than 1-inch square or 2 inches stretched. All gill nets and trammel nets must be tagged with a waterproof tag attached to the corkline at each end of the net, no more than 3 feet from the edge of the webbing. The tags must contain the fisherman's full name (no initials) and commercial fisherman's license number. The tags are to be supplied by the commercial fisherman.

FRESHWATER AREAS CLOSED TO NETTING

Use of gill nets, trammel nets and fish seines are prohibited in the following waterbodies:

- Caddo Lake
- False River Lake
- Lake Concordia
- D'Arbonne Lake
- Lake Bartholomew
- Lake Claiborne

Use of gill nets, trammel nets, fish seines, and hoop nets are prohibited in the following waterbodies:

- Anacoco Bayou (that portion between Anacoco Lake and Lake Vernon)
- John K. Kelly-Grand Bayou Reservoir (wire nets prohibited also)

- Caney Creek Reservoir
- Anacoco Lake
- Bundick Lake
- Chicot Lake
- Cross Lake
- Lake Bistineau
- Lake Vernon

Toledo Bend Reservoir (Louisiana portion): Hoop nets are prohibited from March 1 through May 15 each year only in that portion of Toledo Bend Reservoir from a point north of Logansport where the lake enters Texas, and south to a point on the lake where the Texas Duck Refuge Canal intersects the Old Channel of the Sabine River.

NOTICE CONCERNING FISHING IN LOUISIANA/MISSISSIPPI BORDER WATERS

When commercial fishing in Mississippi border waters, as defined in "Reciprocal License Agreement - Mississippi & Louisiana, November 2000," trot lines, snag lines, hoop nets, gill nets, and trammel nets may be tagged with a waterproof tag containing the fisherman's full name (no initials) and commercial fisherman's license number, in lieu of tags required by Mississippi regulations. The tag shall be placed within 5 feet of one end on trot and snag lines, on the first hoop on hoop nets, and on the float line within 5 feet of one end on gill and trammel nets. Fishermen shall supply their own tags. Louisiana fishermen using slat traps or slat baskets in Mississippi border waters are required to obtain tags from the Mississippi Department of Wildlife, Fisheries and Parks.

FRESHWATER FISH SPECIES PROHIBITED

Possession and sale of the following species is prohibited:

- All species of piranha
- All species of tilapia
- All species of carp, except koi or common carp (Cyprinus carpio) and goldfish (Carassius auratus)
- Rio Grand Cichlid
- Freshwater Electric Eel (Electrophorus sp.)
- Rudd (Scardinius erythrophthalmus)
- All members of the families *Synbranchidae* (Asian swamp eels)
- Channidae (snakeheads)
- *Clariidae* (walking catfishes)
- Trichomycteridae (pencil catfishes)

Some aquatic species are off-limits for fishing, or commercial or recreational take. These federally listed threatened and endangered, or prohibited species are listed below. Some civil and criminal penalties may apply for taking the following aquatic species:

- Mussels
 - · Louisiana pearlshell mussel
 - Inflated heelsplitter mussel
 - Fat pocketbook mussel
 - · Pink mucket mussel

FRESHWATER SPECIES WITH ADDITIONAL POSSESSION RESTRICTIONS

The following species may be taken in state waters, possessed and sold by properly permitted commercial fishermen provided the fish is dead:

- Asian carp (grass carp) (Ctenopharyngodon idella)
- Silver carp (*Hypophthalmichthys molitrix*)
- Bighead carp (*Hypophthalmichthys nobilis*)
- Black carp (Mylopharyngodon piceus)

FRESHWATER MUSSEL HARVEST

Areas Closed to Freshwater Mussel Harvest

The following areas are closed to the harvest of freshwater mussels:

- Areas officially recognized as saltwater areas;
- Amite River from the junction with Bayou Manchac to the Mississippi State Line;
- All of Rapides and Grant parishes, except the main channel of the Red River;
- Bayou Bartholomew in Morehouse Parish from the Arkansas state line to its confluence with the Ouachita River; and

 Additional areas may be closed at any time by notice from the Secretary.

License Requirements

- A freshwater mussel harvester is required to purchase a Commercial Fishing License and a Mussel Harvester Permit to commercially harvest mussels.
- The Mussel Buyer's Permit can only be purchased by and in the name of a person holding a valid Louisiana Seafood Wholesale/ Retail Dealer's License.

ADDITIONAL GEAR RESTRICTIONS BY WATER BODY

Black Lake/Clear Lake/Prairie Lake

- No yo-yo or trigger device with a hook in the water may be left unattended between two hours after official sunrise and one-half hour after official sunset. The device will be considered unattended if the user cannot be located and identified within the immediate vicinity of the device.
- Hoop nets and wire nets must be marked with a waterproof tag with the name and address of the fisherman and his fishing license number.

Bogue Chitto River

- The use of seines, nets, and webbing for the taking of fish in Bogue Chitto River from where it enters the state in the northern part of Washington Parish to where it enters into the Pearl River in St. Tammany Parish is prohibited.
- The taking of fish from logs, buckets, barrels, drums, or natural or artificial nesting areas by hand grabbing is also prohibited in this area.

Lake Bruin

- The use of fish nets in Lake Bruin is prohibited EXCEPT that a special recurring commercial fishing season allowing the use of gill and trammel nets greater than or having at least a minimum of 3-1/2-inch bar and 7 inches stretched, and allowing the use of slat traps is permitted.
- The season commences each year at sunrise on November 1 and closes at sunset on the last day of February the following year.
- Commercial fishermen must obtain a Lake Bruin Commercial
 Fishing Permit in order to participate in this special season.
 The permit is issued at no cost on a seasonal basis and must
 be renewed for each season. Please contact the Baton Rouge
 Office for more information.
- The permit holder must also file a report to LDWF of his catch no later than 15 days following the closure of the season. Commercial fishing will be allowed only during daylight hours except that gear can remain set overnight, but fish captured shall be removed during daylight hours only.

Caddo Lake

- No resident shall have set in the water for the taking of commercial fish in Caddo Lake more than 24 yo-yos or other trigger devices.
- Each yo-yo or other trigger device shall be clearly marked with the name and address of the user.
- No resident shall leave a yo-yo or trigger device unattended in Caddo Lake while it is set in the water for taking fish, except from one-half hour after official sunset to one-half hour before official sunrise.

- A yo-yo or trigger device shall be deemed unattended when the user cannot be immediately located for identification therewith without leaving the location of the yo-yo or trigger device.
- No person who is a non-resident shall set in the water, use or leave a yo-yo or trigger device at any time in Caddo Lake.

Lake Charles

• Fish seines, trammel nets, gill nets, butterfly nets, and shrimp trawls longer than 16 feet are prohibited.

Chicot Lake

- Fishing with the use of yo-yos or trigger devices shall be permitted on Chicot Lake only from November 1 through March 1 of each year.
- Not more than 24 yo-yos or trigger devices shall be allowed per boat.
- Each yo-yo must be tagged with the name of the responsible party, the registration number of the boat, and the date and time the yo-yo was set. All yo-yos must be attended and retagged at least every 48 hours.

Cypress Lake and Black Bayou Reservoir, Bossier Parish

- The use of gill nets, trammel nets, and fish seines are prohibited
- Hoop nets, wire nets, and slat traps are prohibited from March 1 through October 31 of each year.
- All hoop nets, wire nets, and slat traps shall be removed from the lakes prior to March 1 of each year.

Lake D'Arbonne

- No more than 50 yo-yos or trigger devices shall be allowed per person.
- Each yo-yo or trigger device shall be clearly tagged with the name, address, and telephone number of the owner or user.
- When used, each yo-yo or trigger device shall be checked at least once every 24 hours, and all fish and any other animal caught or hooked, shall be immediately removed from the device.
- Each yo-yo or trigger device must be re-baited at least once every 24 hours.
- When not being used, in accordance to the above regulations, each yo-yo or trigger device shall be removed immediately from Lake D'Arbonne.
- No yo-yo or trigger device shall be attached to any metallic object.
- All trotlines must be marked, tagged, and dated with the owner or user's name, address, phone number, and the date of placement.

- The trotline must be marked on each end with a floating object that is readily visible.
- No person shall set more than three trotlines with a maximum of 50 hooks per trotline.
- All trotlines must be removed from Lake D'Arbonne when not in use.
- All trotlines must have an 8-foot cotton leader on each end
 of the trotline to insure that if the trotline is left unattended,
 the cotton leader will deteriorate and the line will sink.
- All trotlines must be attended daily while in service.

Fool River, Franklin Parish

Fish seines are prohibited.

Lacassine Bayou (Applicable in that portion of the bayou that flows through the Lacassine National Refuge.)

• Gill nets, trammel nets, and hoop nets are prohibited March 1 through November 30 each year.

Lake Lafourche, Caldwell Parish

- No more than 50 yo-yos or trigger devices shall be allowed per person.
- Each yo-yo or trigger device shall be clearly tagged with the name, address, and telephone number of the owner or user.
- When used, each yo-yo or trigger device shall be checked at least once every 24 hours, and all fish and any other animal caught or hooked, shall be immediately removed from the device.
- Each yo-yo or trigger device must be re-baited at least once every 24 hours.
- When not being used, in accordance to the above regulations, each yo-yo or trigger device shall be removed immediately from Lake Lafourche.
- No yo-yo or trigger device shall be attached to any metallic object
- All trotlines must be marked, tagged, and dated with the owner or user's name, address, phone number, and the date of placement. The trotline must be marked on each end with a floating object that is readily visible.
- No person shall set more than three trotlines with a maximum of 50 hooks per trotline.
- All trotlines must be removed from Lake Lafourche when not in use
- All trotlines must have an 8-foot cotton leader on each end of the trotline to insure that if the trotline is left unattended, the cotton leader will deteriorate and the line will sink.
- All trotlines must be attended daily while in service.

Lake Providence

- Gill nets and trammel nets prohibited, EXCEPT during a special recurring commercial fishing season allowing the use of gill and trammel nets greater than, or having at least a minimum of 3-1/2-inch bar and 7 inches stretched.
- The special season commences each year at sunrise on November 1 and closes at sunset on the last day of February the following year.

Moss Lake

• Fish seines, trammel nets, gill nets, butterfly nets, and shrimp trawls over 16 feet are prohibited.

Nantachie Lake

• Netting prohibited.

Old River Lakes (Vidalia and Deer Park, Concordia Parish, and Lake Louis, Catahoula Parish)

- Fish seining on the Louisiana sides of Old River Lake, Vidalia and Deer Park, Concordia Parish, is prohibited EXCEPT that fish seining is legal under a special permit issued by LDWF.
- Please contact the Baton Rouge office for more information.

Poverty Point Lake

- All freshwater commercial fish netting is prohibited.
- No person shall possess, set, or use any yo-yos, trot lines, or slat traps.

Prien Lake

• Fish seines, trammel nets, gill nets, butterfly nets, and shrimp trawls longer than 16 feet are prohibited.

Lake Saint Joseph, Tensas Parish

- Fishing with the use of yo-yos or trigger devices shall be permitted on Lake Saint Joseph from December 1 through March 15 of each year under the following conditions:
 - Not more than 24 yo-yos or trigger devices shall be allowed per boat.
 - Each yo-yo or trigger device shall be clearly tagged with the name of the owner and the owner's telephone number.
 - Yo-yos or trigger devices shall be attached only to a tree or pier.
 - No materials shall be nailed to a tree, and no line shall be attached from tree to tree for the purpose of attaching a yo-yo or trigger device.

Tchefuncte River

• Seines, nets, webbing, or traps of any kind, including slat traps, for the taking of fish in the Tchefuncte River, and its tributaries, from its origin in Washington Parish to where it empties into Lake Pontchartrain in St. Tammany Parish, are prohibited.

NOTE: Sanctuaries exist within WMAs, refuges and other areas that may be closed to certain gear types or methods of fishing. Consult your local LDWF office or enforcement agent or the current hunting regulations pamphlet.

GENERAL PROHIBITION OF NETTING IN IMPOUNDMENTS DURING DRAWDOWN PERIODS

- All fresh water impoundments shall be closed to use of commercial fish netting during water drawdown periods, unless otherwise specified by LDWF based upon biological and technical data.
- The closure to begin on the date the drawdown control structure is opened and continued until the lake returns to full pool following closure of the structure.

FRESHWATER BAIT SEINES, CAST NETS, DIP NETS, AND MINNOW TRAPS

A person may have in possession or in use for the sole and only purpose of taking minnows, shrimp, and other baits permitted by law, seines of 1/4-inch mesh or less, and measuring 30 feet or less in length, cast nets with a radius of less than 8-1/2 feet, dip nets, and minnow traps (see "Recreational and Commercial Licensing Requirements").

SALTWATER COMMERCIAL FISHING

SIZE AND TAKE LIMITS

COBIA (Ling or Lemon Fish)

- 33 inches minimum fork length.
- Two fish per person.
- Licensed commercial fishermen may only possess and sell two fish per trip.

DRUM

Black

- 16 inches minimum total length.
- There is an annual harvest quota of 3.25 million pounds for black drum measuring 16-27 inches total length, and an annual harvest of 300,000 fish measuring longer than 27 inches total length.
- Fishing year begins September 1.

Red

Commercial take of red drum is prohibited.

FLOUNDER, SOUTHERN

 10 fish for each licensed fisherman for each consecutive day on the water EXCEPT any commercial shrimping vessels may retain and any commercial fisherman may sell all Southern flounder caught as by-catch on any shrimping trip.

MACKEREL

King

- 24 inches minimum fork length.
- There is a 3,000-pound trip limit in effect.
- Fishing year begins July 1.
- Federal permit is required when fishing in federal waters.

Spanish

- 12 inches minimum fork length.
- Federal permit is required when fishing in federal waters.

SHEEPSHEAD

• 10 inches minimum total length.

MENHADEN

 Anyone legally harvesting menhaden cannot possess more than 5 percent, by weight, of any species other than menhaden and herring-like species.

Legal Gear - Purse Seine

- Cannot be used to take finfish other than menhaden or herring like species.
- Use is otherwise prohibited in inside or outside waters as delineated in LA. R.S. 56:495.

Regular Menhaden Season

- The season for the taking of menhaden as well as processing of menhaden shall be from the third Monday in April through November 1.
- The menhaden season applies to all waters seaward of the inside-outside line described in R.S. 56:495 including waters in the Federal Exclusive Economic Zone (EEZ), and in Chandeleur and Breton sounds LAC 76:VII.307.D.
- All other inside waters and passes are permanently closed to menhaden fishing.

Menhaden Bait Season

- Runs from after the close of the regular menhaden season until December 1.
- If the quota has not been reached by December 1, then, beginning on April 1 of the following year, bait gulf menhaden may be taken until LDWF determines that the quota (3,000 metric tons) has been met.
- Any menhaden taken pursuant to this special season shall be sold only for use as bait.
- The Secretary shall grant special permits for the taking of menhaden during the special bait season.

MULLET, STRIPED

Mullet Permit

- The commercial fisherman (captain) is required to qualify and purchase a Mullet Permit to commercially harvest mullet.
- Mullet Permit required in addition to other licenses, qualifications exist.
- Qualifying criteria for Mullet Permit are:
 - Applicant must have possessed a valid Saltwater Gill Net License during two of the years 1993, 1994, or 1995.
 - Applicant must provide positive proof, in the form of state and federal income tax returns, including Schedule C of the federal 1040 form, submitted in accordance with procedures established by the commission, that the applicant has derived more than 50 percent of his income earned from the capture and sale of seafood species in at least two of the three years, 1993, 1994, or 1995.

Legal Gear - Mullet Strike Net

- Mullet may be taken commercially with a mullet strike net.
- 1-3/4-inches square or 3-1/2 inches stretched mesh (minimum).
- No mullet strike net in use can exceed 1,200 feet in length or be unattended by the licensee thereof.
- Mullet strike nets may only be used in state waters for the legal taking of striped mullet with a special mullet permit during the commercial season.

Legal Gear - Cast Net

- Mullet may be taken for live bait purposes with a commercial cast net of no more than 12 feet in radius, operated manually, during any season.
- Any person commercially taking mullet for live bait purposes with a cast net must have a valid cast net gear license issued by LDWF for each cast net within their possession while taking live mullet.

Commercial Season

- The season for the commercial taking of mullet with a mullet strike net shall be from the third Monday in October until the third Monday in the following January. No commercial harvest of mullet with a mullet strike net is allowed outside this season.
- Live mullet for bait purposes may be taken commercially with a cast net during any season.
- Mullet may only be taken commercially with a mullet strike net, or a cast net Monday through Friday from sunrise to sunset.
- Only one mullet strike net may be in use from any vessel at any time.
- A commercial fisherman using a mullet strike net must have in possession a valid LDWF Mullet Permit in his or her name for legal harvest and sale. Mullet strike nets must be tagged with an LDWF-issued tag.
- No other fish may be possessed when mullet fishing with a mullet strike net or cast net.

Strike net gear licenses are non-transferable.

POMPANO, FLORIDA Pompano Permit

 A commercial fisherman is required to obtain a Pompano Permit to commercially harvest and sell pompano using a pompano strike net in Breton and Chandeleur sounds during the pompano season.

Legal Gear - Pompano Strike Net

- In addition to other legal gears, Florida pompano can be harvested with pompano strike nets in seasons and areas described below.
- 2-1/2-inches square or 5 inches stretched mesh (minimum).
- No pompano strike net in use shall exceed 2,400 feet in length or be unattended by the licensee thereof.
- Pompano strike nets may only be used for the legal taking of pompano in the waters in excess of 7 feet in depth and beyond 2,500 feet from land within the Chandeleur and Breton Sound areas described in R.S. 56:406(A)(2).
- Pompano strike nets may be used from August 1 through October 31 of each year.

REEF FISH

NOTE: There are proposed rules that could significantly modify rules for the harvest of reef fish. Harvesters and wholesale/retail dealers interested in harvesting reef fish should remain aware of the current regulations.

- To commercially harvest or sell certain reef fish species listed below whether taken within or without the territorial waters of Louisiana, fishermen must possess a permit issued by the National Marine Fisheries Service for the Gulf of Mexico Reef Fish Resources.
- Species for which a permit is required include:
 - Triggerfishes
 - · Amberjacks
 - Wrasses
 - Snappers
 - Groupers
 - · Tilefishes
- To purchase a permit, contact:

National Marine Fisheries Service, Southeast Regional Office

263 13th Avenue South

St. Petersburg, FL 33701

727-824-5305

- For permit-related inquiries please call 727-824-5326.
- For a person on board a vessel to fish for or possess Gulf reef fish in the Gulf EEZ, the vessel must possess on board and such person must use the gear as specified below:
 - Non-stainless steel circle hooks required when fishing with natural baits for reef fish.
 - **De-hooking device** at least one device is required and must be used to remove hooks embedded in Gulf reef fish with minimum damage.
 - The hook removal device must be constructed to allow the hook to be secured and the barb shielded without reengaging during the removal process.
 - The de-hooking end must be blunt and all edges rounded.
 - The device must be of a size appropriate to secure the range of hook sizes and styles used in the Gulf reef fish fishery.
 - **Venting tool** at least one venting tool is required and must be used to deflate the swim bladders of Gulf reef fish to release the fish with minimum damage.
 - This tool must be a sharpened, hollow instrument, such as a hypodermic syringe with the plunger removed, or a 16-gauge needle fixed to a hollow wooden dowel. A tool such as a knife or an ice pick may not be used.
 - The venting tool must be inserted into the fish at a 45-degree angle approximately 1-2 inches (2.54-5.08 cm) from the base of the pectoral fin.
 - The tool must be inserted just deep enough to release the gases, so that the fish may be released with minimum damage.

Amberjack, Greater

- 36-inch minimum fork length.
- Closed season March 1 May 31 each year.

Amberjack, Lesser

• 14-inch minimum fork length and 22-inch maximum fork length.

Rudderfish, Banded

14-inch minimum fork length and 22-inch maximum fork length.

Seabass, Black

• 8-inch minimum total length.

Triggerfish, Grey

• 14-inch minimum fork length.

Grouper*

Commercial harvest of grouper species is limited to those persons possessing a federal commercial vessel permit issued by the National Marine Fisheries Service under the Federal Fishery Management Plan for the Gulf of Mexico Reef Fish Resources, and the applicable federal Individual Fishing Quota (IFQ) vessel account.

Goliath (formerly called Jewfish)

 Take or possession of Goliath grouper within or without the waters of Louisiana is prohibited.

Nassau Grouper

 Take or possession of Nassau grouper within or without the waters of Louisiana is prohibited.

Shallow-Water Grouper

- **Black**: 24-inch minimum total length.
- Gag: 24-inch minimum total length.
- **Red**: 18-inch minimum total length.
- Scamp: 16-inch minimum total length.
- **Yellowfin**: 20-inch minimum total length.

Deep-Water Grouper

 Misty, Snowy, Yellowedge, Warsaw Groupers and Speckled Hind have no minimum lengths.

Snapper

- Lane: 8-inch minimum total length.
- **Mutton:** 16-inch minimum total length.
- Vermilion (beeliner): 10-inch minimum total length.
- **Yellowtail:** 12-inch minimum total length.
- **Schoolmaster:** 12-inch minimum total length.
- **Cubera:** 12-inch minimum total length.
- **Mahogany:** 12-inch minimum total length.
- **Dog:** 12-inch minimum total length.
- **Gray (mangrove):** 12-inch minimum total length.
- **Hogfish:** 12-inch minimum fork length.
- **Red*:** 13-inch minimum total length.
- Queen Snapper, Blackfin Snapper, Silk Snapper, Wenchman, Almaco Jack, Goldface Tilefish, Tilefish, Blackline Tilefish, Anchor Tilefish, Blueline Tilefish, Dwarf Sandperch and Sandperch have no minimum limits.

*Commercial regulations for harvest of reef fish include additional regulations required under the NMFS Reef Fish Permit System. Persons involved in the commercial harvest of these species should contact their local and federal enforcement agents for details on these regulations.

Commercial red snapper, grouper, and tilefish harvest regulations include several changes to reflect requirements for Individual

Fishing Quota (IFQ) regulations. In addition to a requirement for a federal commercial vessel permit for Gulf reef fish, in order to fish for, possess or land Gulf red snapper, any species of grouper or any tilefish species, the appropriate federal IFQ vessel account must have been issued to the vessel. Appropriate IFQ allocation must be assigned that is at least equal to the pounds of red snapper, grouper, and tilefish landed/docked at a shore side location or off loaded. On the last fishing trip of the year a vessel may exceed by 10 percent the remaining IFQ allocation. No person shall purchase, sell, exchange, barter, or attempt to purchase, sell, exchange, or barter any red snapper, grouper, or tilefish species in excess of any possession limit for which federal commercial license, permit and appropriate allocation were issued.

In addition to the requirement for a federal dealer permit for Gulf reef fish, for a dealer to receive Gulf red snapper, any species of grouper or any tilefish species from a commercial fishing vessel he must have a federal Gulf IFQ dealer endorsement. For a person aboard a vessel with a federal Gulf red snapper IFQ vessel account to sell to anyone other than a permitted dealer, such person must also have a federal Gulf IFO dealer endorsement. The owner or operator of a vessel landing red snapper, groupers, or tilefish species is responsible for calling National Marine Fisheries Service (NMFS) Office of Law Enforcement at least three hours, but no more than 12 hours, in advance of landing to report the time and location of landing and the name of the IFQ dealer where the red snapper, groupers, or tilefish species are to be received, and the estimated gutted weight of red snapper, grouper, and tilefish for each federal IFQ share category (red snapper, gag, red grouper, deep-water grouper, other shallow-water grouper, and tilefish species). At-sea or dockside transfer of commercial red snapper, groupers, or tilefish species from one vessel to another vessel is prohibited.

SEATROUT, SPOTTED (SPECKLED TROUT) Spotted Seatrout Permit

- In addition to other commercial fishing licenses, a qualified commercial fisherman must have in his possession a valid Spotted Seatrout Permit to commercially harvest and sell spotted seatrout. (See "License" section for qualifying criteria)
- The commercial fisherman (captain) is required to qualify and purchase a Spotted Seatrout Permit to commercially harvest and sell spotted seatrout.
- A saltwater guide may not possess a Spotted Seatrout Permit.
- Qualifying criteria for Spotted Seatrout Permit are:
 - Applicant must have possessed a valid Saltwater Gill Net License during two of the years 1993, 1994, or 1995.
 - Applicant must provide positive proof, in the form of state and federal income tax returns, including Schedule C of the federal 1040 form, submitted in accordance with procedures established by the commission, that the applicant has derived more than 50 percent of his income earned from the capture and sale of seafood species in at least two of the three years, 1993, 1994, or 1995.

Legal Gear

 Spotted seatrout may be taken only by properly licensed and permitted commercial rod-and-reel fishermen.

- No commercial gear other than commercial rod-and-reel may be used or in possession to take spotted seatrout.
- All persons on board a vessel commercially fishing for spotted seatrout shall be validly licensed commercial fishermen.
- Only the Spotted Trout Permit holder may sell spotted seatrout.

Size

• 14-inch total minimum total length, with an annual harvest quota of 1 million pounds.

Seasons/Times

- The commercial taking or harvesting of spotted seatrout is prohibited within Louisiana waters west of the Mermentau River. Commercial fishing begins on the second day of January until the last day of December or until the quota is reached, whichever comes first.
- Spotted seatrout may not be taken commercially during the period from official sunset on Friday through official sunrise on Monday, and there shall be no possession of spotted seatrout in excess of the recreational limit during the period between 10:00 p.m. and 5:00 a.m.
- However, a person holding a permit for the commercial taking or possession of spotted seatrout may take or possess an amount not to exceed the legal recreational limit of spotted seatrout between the hours of 10:00 p.m. and 5:00 a.m. during the open season and at any time during the closed season if that person also possesses a Basic Recreational Fishing License and a Saltwater Fishing License.
- It is illegal to possess spotted seatrout on a vessel where there
 is a gill net, strike net, hoop net, trammel net, or seine, or
 other commercial gear. No person shall qualify for a Charter
 Boat Fishing Guide License and a Spotted Seatrout Permit
 during the same licensure period.

HIGHLY MIGRATORY SPECIES

Tuna, swordfish, and sharks possessed by a commercial fisherman shall not be skinned or scaled until set or put on shore or when sold.

Shark

NOTE: There are proposed rules that could significantly modify rules for the harvest of sharks. Harvesters and wholesale/retail dealers interested in harvesting shark should remain aware of the current regulations.

Shark Permit

- Persons commercially fishing for shark are required to obtain a Shark Permit from LDWF. In addition to other commercial licenses and state shark permits, persons commercially fishing for sharks in federal waters are required to have a federal shark permit.
- **Note:** There is a trip limit of 33 fish per trip and per day for large coastal sharks, including the following species:
 - · Blacktip Shark
 - · Bull Shark
 - · Great Hammerhead
 - · Lemon Shark
 - · Nurse Shark

- · Sandbar Shark
- · Scalloped Hammerhead
- · Silky Shark
- · Smooth Hammerhead
- · Spinner Sshark
- · Tiger Shark
- Persons possessing a Commercial State Shark Permit shall not possess any sandbar sharks unless they also have in their name and in possession a valid Federal Shark Research permit under 50CFR635.32(1).
- The act of "finning" is prohibited. All sharks aboard a vessel shall have fins naturally attached to the original shark carcass by at least some portion of uncut skin.
- No person aboard any vessel shall transfer or cause the transfer of sharks between vessels on state or federal waters.
- All Louisiana state waters out to the seaward boundary of the Louisiana Territorial Sea shall be closed to the commercial harvest of all sharks between April 1 and June 30 of each year.
- The fishing year for shark shall begin on January 1. The opening date for the commercial shark season may be set at some date other than January 1, and the closure of the fishery may be done on short notice as quotas are achieved, so participants in this fishery must remain aware of seasons as well as the potential for other rule changes.

Prohibited Shark Species

- No person shall take, possess, purchase, sell, barter, exchange, or attempt to possess, purchase, sell, barter, or exchange any of the following species or parts thereof:
 - · Atlantic Angel Shark
 - · Basking Shark
 - · Bigeye Sand Tiger Shark
 - · Bigeye Sixgill Shark
 - · Bigeye Thresher Shark
 - · Bignose Shark
 - · Caribbean Reef Shark
 - · Caribbean Sharpnose Shark
 - · Dusky Shark
 - Galapagos Shark
 - · Largetooth Sawfish
 - Longfin Mako Shark
 - · Narrowtooth Shark
 - Night Shark
 - · Sand Tiger Shark
 - · Sevengill Shark
 - · Sixgill Shark
 - · Smalltail Shark
 - · Smalltooth Sawfish
 - · Whale Shark
 - · White Shark

Swordfish

- 29-inch carcass length or 33-pound dressed weight.
- To commercially harvest, possess or sell swordfish, whether within or outside Louisiana state territorial waters, fishers must possess a valid Federal Commercial Swordfish Permit aboard the vessel.

 No person aboard any vessel shall transfer or cause the transfer of swordfish between vessels on state or federal waters.

Tuna

- Those species of tuna which have minimum size restrictions may have the head removed as long as the carcass length without the head exceeds the minimum size requirement.
- In addition to state-required commercial fishing licenses, to commercially harvest, possess, or sell Atlantic bluefin tuna, yellowfin tuna, bigeye tuna, skipjack tuna, and albacore, whether within or outside Louisiana state territorial waters, fishers must possess a valid Federal Commercial Tuna Permit (1-888-USA-TUNA).
- Persons subject to the jurisdiction of the state, fishing for tunas within or without Louisiana state waters, are subject to both state and federal laws, rules, and regulations. Federal regulations on harvest of tunas change often, especially for bluefin tuna.

- Prior to harvest of tuna, be aware of the most current federal regulations on harvest, including sizes, bag limits, and closed seasons.
- The "Atlantic Tunas Regulations Brochure" is available at: http://www.nmfspermits.com/library.asp.
- Announcements of changes may be accessed at http://www.nmfspermits.com/newes.asp.
- The following are permanent Louisiana regulations on tuna harvest, which may be superseded by seasonal changes within the federal regulatory system (see websites referenced above for current federal regulations):

Yellowfin: 27-inch curved fork length
Bigeye: 27-inch curved fork length
Bluefin: 73-inch curved fork length

METHODS OF TAKE

GENERAL

- Commercial fishermen must be properly licensed to commercially harvest and sell fish. Specific state and federal permits are required for certain fisheries.
- Commercial gear must be properly licensed when used in state waters. Use or possession of certain commercial gear requires qualification. See "Commercial Gear License" section of this pamphlet for more information.
- **Commercial vessels** must be properly licensed whenever taking or possessing fish for sale in Louisiana saltwater areas.
- Any commercial species for which there is no specified size or take limit may be taken in any size or quantity.
- Commercial fishermen must return all undersized fish to waters without injury.
- Five percent of each species of commercial fish by number may be smaller than the legal limit, EXCEPT channel catfish, of which 10 percent by number may be smaller than the legal limit.
- Commercial fishermen, wholesale/retail seafood dealers, retail seafood dealers, restaurants, or retail grocers shall not sell, purchase, barter, trade, or exchange or attempt to sell, purchase, barter, trade, or exchange any undersized fish.
- Possession of red drum or spotted seatrout on board any vessel on which there is a gill net, strike net, hoop net, trammel net, or seine is prohibited.
- All finfish in or from saltwater areas, except tuna, swordfish, and sharks, possessed by a commercial fisherman shall have the head and caudal fin intact until set or put on shore or when sold. Shark fins shall not be possessed aboard a fishing vessel unless naturally attached to the original shark carcass by at least some portion of uncut skin. All garfish possessed by a commercial fisherman in the saltwater areas of the state may have the head and caudal fin removed, but shall retain a strip of skin sufficient to clearly identify the fish until set or put on shore or when sold. All finfish shall be measured in accordance with applicable law.
- For the purpose of consumption at sea onboard the harvesting vessel, a person shall have no more than two pounds of finfish

- parts per person on board the vessel, provided that the vessel is equipped to cook such finfish.
- When on a commercial finfish fishing trip all finfish in possession are deemed to be used for commercial purposes. This means finfish possessed must comply with commercial sizes, limits, seasons, and other commercial requirements.
- It shall be unlawful for any person to use or employ any aircraft including fixed-wing aircraft, dirigibles, balloons, helicopters, or any other form of aerial surveillance in the airspace of this state to assist in the taking of finfish EXCEPT in fishing for menhaden and herring-like fish.

NOTE: Sanctuaries exist within WMAs, refuges and other areas which may be closed to certain gear types or methods of fishing. Consult your local LDWF Office or Enforcement Agent or the WMA section of this pamphlet.

SALTWATER COMMERCIAL FISHING GEAR AND RESTRICTIONS

Some commercial gears are restricted to specific fisheries, and are described under each of those fisheries.

Legal Gears in State Waters

- Cast Net: any cast net used for commercial purposes or cast nets exceeding 8 1/2 feet in radius.
- Commercial Rod and Reel: any rod and reel used for commercial purposes.
 - Qualifying criteria for Rod and Reel Gear Licenses are:
 - Applicant must provide positive proof that they held a valid Commercial Gear License for saltwater gill nets during any two years of the years 1993, 1994, and 1995.
 - Applicant must provide positive proof, in the form of state and federal income tax returns, including Schedule C of the federal 1040 form, submitted in accordance with procedures established by the commission, that the applicant has derived more than 50 percent of his income earned from the capture and sale of seafood species in at least two of the three years, 1993, 1994, or 1995.

- **Hoop Net:** 1-inch square or 2 inches stretched mesh (minimum) after treating with tar or copper. Hoop nets without leads may be left unattended in saltwater areas for the sole purpose of taking catfish.
- Trawl: any net generally funnel-shaped, pulled through the
 water or along the bottom with otter boards to spread the
 mouth open while being fished. This gear is only allowed to
 be used in waters where and when the shrimp season is open.
- **Trotline:** any set line which is 440 yards or less to which hoop drops are tied at various intervals or gangions and hoods are attached and which may be retrieved manually or by electric or hydraulic haulers.

Prohibited in Saltwater State Waters

- Saltwater gill nets
- Seines
- Trammel nets
- Bandit gears
- Longline gears

Gears Limited to Federal Waters

- Bandit Gear: vertical hook-and-line gear with rods attached to a vessel, and with line retrieved by manual, electric or hydraulic reels (cannot be used in state waters).
- Longline Gear: a line which is over 440-yards long to which gangions and hooks are attached that is deployed horizontally and which may be retrieved by an electric or hydraulic hauler. Longline gear shall not mean a trotline as defined in R.S. 56:8(101) (cannot be used in state waters).
- Saltwater Gill Net for EEZ: a traversing permit is required from LDWF for transport of gill nets, trammel nets, seines, and strike nets across state waters for use in federal waters. Permit holders must notify LDWF four hours before leaving port to traverse or fish under the conditions of the Traversing Permit and immediately upon returning from the permitted trip. LDWF must be notified by calling 1-800-442-2511 or 225-765-2441 (24 hours).

OTHER SPECIES PROHIBITED COMMERCIALLY

Some aquatic species are off-limits for fishing, or commercial or recreational take. These federally listed threatened and endangered, or prohibited species are listed below. Some civil and criminal penalties may apply for taking the following aquatic species:

- All Whales
- Dolphin (mammal)
- West Indian Manatee
- Sea Turtles (refer to "Reptiles and Amphibians" section)

In addition to species prohibited as part of the Federal Endangered Species Act, the following species of gamefish may not be commercially sold or purchased unless imported and tagged with metal self-locking tags placed in one operculum of each fish:

- Sailfish
- Blue marlin
- Black marlin
- Striped marlin
- Hatchet marlin
- White marlinRed drum

Tags must be issued by the official conservation agency of the state from which the fish were taken, and must show the originating water body and identity of the issuing agency, EXCEPT that red drum need only be accompanied by a bill of lading in accordance with L.R.S. 56:327 and 327.1, or unless certified by LDWF as having been raised and taken in accordance with a certified aquaculture program or a valid mariculture permit pursuant to L.R.S. 56:579.1.

LDWF must be notified at 1-800-442-2511 or 225-765-2441 prior to importation of these fish.

OTHER COMMERCIAL ACTIVITIES

COMMERCIAL CRABBING

GENERAL

- Commercial fishermen shall tag, mark, or otherwise identify
 any crabs that are sold, in a manner which will ensure that
 such commercial fisherman can be identified as the person
 who harvested the crabs. The identification required herein
 shall include the commercial fisherman's name, license number and date on which the crabs were harvested.
- Any commercial fisherman identified as having sold undersized crabs to a wholesale/retail dealer shall be subject to penalties for the taking and possession of undersized crabs.

SEASONS

The Wildlife and Fisheries Commission has authority to prohibit the use of crab traps in state waters during a 16 consecutive-day period between February 1 and March 31 of each year and during a 14 consecutive-day period, which includes the opening day of the spring inshore shrimp season.

SIZE/POSSESSION LIMITS

Hard Shell Crabs

- Five inches in width as measured from point to point of the upper shell, EXCEPT when held for processing as soft crabs or sold to a processor for the making of soft shell crabs.
- Crabs under the minimum size limit shall be returned immediately to the waters from which taken without avoidable injury.
- Maximum possession of whole stone crab is one stone crab per each crate of blue crabs or group of blue crabs equivalent to one crate.

Pre-molt Crabs

- Pre-molt crabs less than 5 inches in width held by a fisher-man for processing as softshell crabs or sold by him to a processor for the making of softshell crabs must be identifiable as pre-molt crabs and must be held in a separate container marked "peelers" or "busters" while in the possession of the fisherman. Crabs in the pre-molt stage are no further from molting than having a white line on the back paddle fin.
- Minimum commercial size limits do not apply to crabs held in a work box. Each fisherman may have one work box if not using a grader, or two work boxes if using a grader.

Stone Crabs

- Stone crabs (Menippe adina) may be taken by the same method as blue crabs, however only the claws may be landed.
- Minimum claw length is 2-3/4-inch forearm (propodus) measured from the immovable anterior-most tip of the claw to the base of the joint.
- Whole stone crabs may be possessed on the vessel until the claws are removed after which time the crab shall be returned to the waters from which taken.

By-catch

- A licensed commercial fisherman may retain for personal consumption finfish caught as by-catch in crab traps up to an aggregate of 25 finfish per vessel per day. No freshwater game fish, no red drum, and no spotted seatrout may be kept as a part of this aggregate.
- Any fish retained are subject to recreational size and possession limits.
- In addition, any licensed commercial fisherman holding a
 Gear License which allows him to take finfish for commercial purposes, may possess any finfish caught under that
 Gear License up to the commercial possession limit allowable for such finfish and such fish shall not be required to be separated from the by-catch allowed above.

METHODS OF TAKING

- Crabs may be taken with any legal crab trap, crab drop net, trawl, skimmer net, butterfly net, trotline, handline, bushline, dip net, or cast net. Dredges shall not be used for the intentional taking of crabs.
- The taking of crabs by means of trawls in inside waters is permitted only during the open season for shrimp and with a legal mesh size (see "Commercial Shrimping - Trawls").
- No person shall possess or sell adult female crabs in the berry stage (i.e., carrying the eggs or young attached to the abdomen).
- All crabs in the berry stage taken by any means shall be returned immediately to the waters. However, a legally licensed commercial crab fisherman may have in his work box an incidental take of crabs in the berry stage equal to not more than 2 percent of the total number of crabs in his possession.

Crab Traps

- The baiting, tending, checking, or removing of crab traps, the
 contents of crab traps or their lines, buoys, or markers is
 prohibited in public waters from one-half hour after legal
 sunset until one-half hour before legal sunrise.
- It is the responsibility of the crabber to place traps so vessels can safely navigate and to properly dispose of his unserviceable traps on shore. No crab traps shall be set in navigable channels or entrances to streams. A crabber who retrieves his trap with a commission approved common float shall return the common float to any shrimper for reuse.
- No person other than the licensee or his agent shall intentionally damage or destroy crab traps or the floats or lines attached thereto, or remove the contents thereof.
- Crab fishers may utilize a plastic bait box cover to mark trap ownership or a 2-inch stainless steel, self-locking tag attached to the center of the trap ceiling. Either must be legibly engraved or embossed with the commercial fisherman's license number. Crab traps may be attached to a trotline to which at least one end is attached to a non-floating line and a visible float of at least 6 inches in diameter or half-gallon

volume size. Crab traps located in areas designated as freshwater north of the northern bank of the Intracoastal/Waterway and west of LA Highway 70 and those areas located on the eastern side of the Mississippi River and inland from the saltwater line are not required to be marked with a float and float line unless the trap is placed in a lake. Each crab trap on a trotline shall be registered with LDWF and shall have attached thereto a tag bearing the crab fisherman's license number.

• All crab traps must be marked with a solid float, 6 inches in diameter or greater, attached with a non-floating line 1/4-inch minimum diameter or larger. Each crab trap must have a minimum of two escape rings 2-5/16 inches in inside diameter, excluding the ring material. Rings must be placed on the vertical outside walls flush with the trap floor or baffle with at least one ring located in each chamber of the trap. Except from April 1 - June 30 and from September 1 - October 31, escape rings shall not be obstructed with any material that

- hampers or prevents exit of crabs. Escape ring mandates shall not apply to crab traps placed in Lake Pontchartrain.
- Metal tackle or metal crab traps shall not be used in any of the public waters north of the Intracoastal Waterway in the Calcasieu River or in any body of water comprising the Calcasieu River System north of the Intracoastal Canal or in the waters of Vermilion Bay from Cypremort Point one mile offshore to Blue Point.
- Crab traps are prohibited in the Tchefuncte River.

SOFT SHELL CRAB SHEDDERS LICENSE

- The owner or operator of any soft shell crab shedding facility must purchase a Wholesale/Retail Seafood Dealer License.
- Wholesale/retail seafood dealers who shed soft shell crabs or operate soft shell crab shedding facilities shall on or before the tenth of each month submit to LDWF on forms specified by LDWF, information relative to the amount of soft shell crabs produced.

COMMERCIAL SHRIMPING

AREAS

- Shrimping areas in Louisiana are divided into inside waters, the outside territorial seas, and the federal Exclusive Economic Zone (EEZ). The line (shrimp line) as described in LA R.S. 56:495(A) that separates inside waters from outside territorial waters generally follows the coastline, although there are some exceptions. For specific boundary locations check with your local LDWF enforcement agent or visit the LDWF website at http://www.wlf.louisiana.gov/fishing/ insideoutside-shrimp-line for a description of the inside/outside shrimp line. Maps of the shrimp line are available at a charge of \$10 per map by writing the Department of Wildlife and Fisheries, Oyster Lease Survey Section, UNO Advanced Technology Center, 2021 Lakeshore Drive, New Orleans, La. 70122 or by calling 504 284-5272. Please specify which area of the coast you are interested in. The line that separates state territorial waters from the EEZ generally runs along the Louisiana coast three miles seaward from shore. For specific boundary locations, particularly in the Grand Isle and Marsh Island area, you should contact your local LDWF enforcement agent.
- For management purposes, both state inside and state outside territorial waters are divided into three shrimp management zones:
 - **Zone 1** extends from the Louisiana/Mississippi state line to the eastern shore of South Pass of the Mississippi River.
 - Zone 2 extends from the eastern shore of South Pass of the Mississippi River to the western shore of Vermilion Bay and Southwest Pass at Marsh Island.
 - Zone 3 extends from the western shore of Vermilion Bay and Southwest Pass at Marsh Island to the Louisiana/Texas state line.

NOTE: Restricted areas exist within certain WMA, state, and federal refuges and other areas. These areas may be closed to certain gear types or methods of fishing and different possession limits may apply. Consult your local Wildlife and Fisheries office or enforcement agent or the WMA section of this pamphlet.

SEASONS

- Shrimp seasons are flexible and are fixed by the Louisiana Wildlife and Fisheries Commission based upon biological and technical data relative to shrimp populations in Louisiana waters
- Generally, the spring inshore season will begin in early to mid-May and may extend into July. The fall inshore season usually begins in early to mid-August and extends into December.
- The shrimp season in Louisiana's territorial waters is generally open year-round EXCEPT for a closed season in portions of state outside waters which may be set during late fall to early winter, usually beginning in mid to late December and extending into April or May.
- The shrimp season in the federal waters of the Gulf seaward (south) of Louisiana's territorial waters is usually open all year; these waters are controlled by the federal government.
- A federal shrimp vessel moratorium permit is required for all vessels fishing for shrimp in federal waters of the Gulf of Mexico. Information concerning federal shrimp vessel permits, Turtle Excluder Device (TED) and Bycatch Reduction Devices (BRD) requirements and exemptions can be obtained by contacting the NOAA Fisheries Service at 727-824-5312 for TEDs or 727-824-5305 for BRDs or at www.nmfs.noaa. gov.
- Detailed information on TEDs may be found at the following link to the NOAA Fisheries website http://www.sefsc.noaa.gov/labs/mississippi/ted/regulations.htm.

SIZE/POSSESSION LIMITS

- There is no size limit on any saltwater shrimp taken during
 the spring open season nor is there any size limit on brown
 shrimp or seabobs taken during any open season in Louisiana.
 There is, however, a possession count on saltwater white
 shrimp taken in either inside or outside (offshore) waters of
 Louisiana of 100 count (whole shrimp per pound).
- This size restriction applies to the taking or possession of such shrimp aboard a vessel, EXCEPT during the period

- from October 15 through the third Monday in December when there shall be no possession count on saltwater white shrimp taken or possessed.
- When more than 50 percent by weight of the saltwater shrimp taken or possessed is seabobs or brown shrimp, then the maximum allowable amount of undersized white shrimp taken or possessed shall not exceed 10 percent by weight of the total saltwater shrimp taken or possessed.

METHODS OF TAKING

- During open seasons, saltwater shrimp may be taken with trawls, butterfly nets, skimmer nets or cast nets, and by no other means.
- **Bait shrimp** may be taken at any time, even during the closed season, with cast nets less than 8-1/2 feet in radius, hand operated dip nets with a diameter not to exceed 3 feet, bait traps, and bait seines less than 30 feet with a maximum mesh size of 1/4-inch bar mesh that are manually operated on foot only.
 - Qualified permit holders in possession of a "Special Bait Dealers Permit" may take live bait shrimp and live croaker during the closed season beginning May 1 of each year and between the spring and fall inshore shrimp seasons. The permit may be purchased any time between January 1 and April 30 of each year. For more information concerning this permit, contact the Office of Fisheries Permits Section by calling 225-765-2373.
- Trawls, butterfly nets, or skimmer nets *cannot* be used for any purpose in state waters during closed season.

NOTE: Federal law requires that all shrimp trawlers with a power retrieval system must have approved Turtle Excluder Devices (TEDs) installed in each trawl except test nets with headrope lengths of 12 feet or less. Test nets with headrope lengths of 12 feet or less are limited by tow-time restrictions. Also, in federal waters, federal law requires shrimp trawlers to install approved Bycatch Reduction Devices (BRDs) in each trawl.

Trawls

- Trawls cannot have a mesh size less than 5/8-inch bar or 1-1/4 inches stretched. Trawls cannot have a mesh size less then 3/4-inch bar or 1-1/2 inches stretched during the fall inshore shrimp season for the area of Zone 2 from the western shore of Vermilion Bay and Southwest Pass at Marsh Island to the Atchafalaya River.
- In inshore waters, vessels may use one trawl measuring 50 feet or less in length along the corkline and 66 feet or less along the lead line; or two trawls which shall not exceed 25 feet each along the corkline, 33 feet or less along the lead line and have trawl doors no larger than 8 feet in length and 43 inches in height; or two trawls which shall not exceed 25 feet each along the corkline, 33 feet along the lead line and have no more than two outer trawl doors no larger than 8 feet in length and 43 inches in height and no more than two inner sled doors, EXCEPT that each vessel may, in addition, pull a test trawl. In state outside territorial waters (from the beach to three miles offshore in most areas), each shrimping vessel may only use nets that do not exceed a total maximum per vessel of 130 feet of cork line and 165 feet of lead line, in addition to one test trawl.

- In Breton and Chandeleur sounds as described by the "double rig" line in LA R.S. 56:495.1(A)(2), two trawls may be used, each measuring 65 feet or less in length along the corkline and 82 feet or less in length along the lead line, plus one test trawl.
- "Test trawl," as used in this section, means a trawl which is not more than 16 feet along the corkline or 20 feet along the lead line or head rope. The length of trawls is the full measure of the extended net as in use or in possession on the fishing grounds, when measured along the cork line between the points where the webbing is attached to the rope at either end, and does not include the additional rope used for pulling the net or attaching it to the arm-poles or trawl boards.
- In federal offshore waters (EEZ), up to four trawls may be used of any size, plus one test trawl.
- Trawling, skimming, and butterflying is prohibited in Lake Maurepas and that portion of Lake Pontchartrain from the shoreline to 1-1/4 miles out from the Jefferson/Orleans Parish line east to South Point, from South Point to North Shore along the railroad bridge west from North Shore to Goose Point.
- Trawling, skimming, and butterflying are prohibited between the railroad bridge and Interstate 10 in Lake Pontchartrain.
- No person shall trawl, seine, or use a skimmer net over any privately leased bedding grounds or oyster propagating place which is staked off, marked, or posted as required by law or regulation.
- Trawling at night is prohibited in the Cameron Parish sections of Calcasieu Lake, the Black Bayou system, Grand Bayou, and Little Burtons Ditch (all in the Calcasieu Lake area), and in Grand Lake and White Lake.
- Use of skimmer nets is prohibited at night in Calcasieu Lake; however, skimmer nets may be used during day and night in all areas of Cameron Parish west of the western shore of Calcasieu Lake.
- Trawling, skimming, and butterflying at night are prohibited in Grand Lake and White Lake.
- All commercial fishing with butterfly nets and trawls longer than 16 feet is prohibited in Lake Charles, Moss Lake, and Prien Lake.
- Night shrimping, between the hours of one-half hour after sunset to one-half hour before sunrise, is prohibited in Vermilion Bay, East and West Cote Blanche bays, and Atchafalaya Bay to the western shore of the Atchafalaya River and the Atchafalaya River Ship Channel out to Eugene Island as described by the inside-outside line in R.S. 56:495; EXCEPT in the following area: In the waters of Southwest Pass at Marsh Island south of a line drawn from the following points: the most southeastward point of Southwest Pass at 29 degrees 36 minutes 47 seconds north latitude, 92 degrees 00 minutes 32 seconds west longitude east southeast to the Green Light Channel Marker Number 21 at 29 degrees 36 minutes 44 seconds north latitude, 92 degrees 00 minutes 21 seconds west longitude; thence northeast to a point located at 29 degrees 37 minutes 34 seconds north latitude, 91 degrees 59 minutes 36 seconds west longitude; thence southeast to the western shore of Big Charles Bayou at 29 degrees 36 minutes 43 seconds north latitude, 91 degrees 59 minutes 17 seconds west longitude.
- Trawls and butterfly nets are prohibited in the waters of Bayou Judge Perez (Bayou Hermitage) from its entrance into

- Lake Judge Perez (Lake Hermitage) to Devils Bayou, a distance of approximately one mile, located in Plaquemines Parish.
- Trawling, skimming, or butterflying north of the LA Highway 631 bridge at Des Allemands and in Lake Des Allemands, its streams and tributaries, is prohibited.
- Taking shrimp with saltwater trawls from May 1 through September 15 each year is prohibited in state waters on the south side of Grand Isle from Caminada Pass to Barataria Pass in Jefferson Parish, from the southeast side of the Caminada bridge to the northwest side of Barataria Pass at Fort Livingston, extending from the beach side of Grand Isle to a distance of 500 feet beyond the shoreline into the Gulf of Mexico.
- Trawling is prohibited in the cove immediately adjacent to Cypremont Point State Park landward of a line from Blue Point to Cypremort Point to the shoreline.

Butterfly and Skimmer Nets

- Butterfly and skimmer nets with a mesh size less than 5/8-inch bar or 1-1/4 inches stretched are prohibited. Butterfly and skimmer nets cannot have a mesh size less than 3/4-inch bar or 1-1/2 inches stretched during the fall inshore shrimp season for the area of Zone 2 from the western shore of Vermilion Bay and Southwest Pass at Marsh Island to the Atchafalaya River.
- A single stationary butterfly net measuring more than 22 feet vertically or horizontally, or double butterfly nets having individual nets measuring more than 12 feet vertically or horizontally are prohibited, unless double butterfly nets are used on a vessel, in which case each individual net can measure no more than 12 feet vertically by 16 feet horizontally. No person on a vessel shall use a double skimmer net having an individual net frame more than 16 feet measured horizontally or 12 feet measured vertically, or 20 feet measured diagonally, or with a lead line measuring more than 28 feet for each net. Reinforcement framing attached to the net frame shall not be considered in determining the dimensions of a double skimmer. A skimmer or butterfly net may be mounted no more than 24 inches from the side of the vessel. Individual nets cannot be tied together. Operation of butterfly and skimmer nets shall in no way impede normal navigation.
- No person shall use sweeper devices, leads, extensions, wings or other attachments in conjunction with or attached to butterfly nets or skimmer nets.
- No net or beam trawl used for taking fish or shrimp from the saltwater areas of the state shall be left unattended as defined in R.S. 56:8(102) except such legal nets or trawls which are attached to a wharf at a camp and which are tagged with an LDWF tag issued in conjunction with the gear being used.
- Fishing with a butterfly net shall be prohibited in inside waters during the closed season.
- No butterfly net or bottom net may be suspended from a piling, float, barge, raft, bridge, or shore installation in the Rigolets or Chef Menteur Pass or in those portions of Lake Pontchartrain or Lake Borgne which are within two miles of the Rigolets or the Chef Menteur Pass. However, in the Chef Menteur Pass a properly licensed single butterfly net measuring not more than 22 feet by 22 feet may be suspended from a wharf which has been approved by the U.S. Corps of Engineers and which is attached to privately owned or leased

- immovable property, or to a structure that is not attached to privately owned or leased property if the owner has possessed a permit for such structure from the U.S. Corps of Engineers prior to 1988, provided that the owner or leaseholder is present on the immovable property or permitted structure at all times that the net is in the water.
- Butterfly nets may be used for the taking of shrimp in Calcasieu Lake, Calcasieu River, Grand Bayou, and Calcasieu Ship Channel, all within Cameron Parish only, in the daytime and in the nighttime, during open seasons.
- All butterfly nets located in East and West Passes of the Calcasieu River, in Grand Bayou and in Oyster Bayou, all within Cameron Parish only, shall be tagged with a tag listing the fisherman's name, address and butterfly net license number. This tag shall be attached to the net, frame or any other structure or part directly attached to the net or frame in such a manner that it is above the water at all times. This tag shall be of readable size, easily visible and with letters at least 3 inches high and of appropriate width.
- No person may operate a stationary shrimp net within 1,000 feet upstream from another stationary shrimp net that is attached to or moored to a wharf or platform permitted by the U.S. Army Corps of Engineers. However, if two permitted wharves or platforms are located within 1,000 feet of each other, the owner of the upstream wharf or platform may attach a stationary shrimp net if any one of the following applies:
 - His permit from the U.S. Army Corps of Engineers was issued prior to August 15, 2004.
 - His permit from the U.S. Army Corps of Engineers was issued prior to the permit for the downstream wharf or platform.
 - The owner of the downstream wharf or platform does not operate a stationary shrimp net.
- A stationary shrimp net is any net for taking shrimp including butterfly or skimmer net that is attached to the water bottom, bank, or fixed structure.
- When a butterfly net located in West or East Pass of the Calcasieu River, in Oyster Bayou or in Grand Bayou, all within Cameron Parish, is not being fished, all of the following shall apply:
 - Any object to which the net is attached or mounted solely for purposes of fishing, including but not limited to any unmanned boat or vessel, floating platform, pontoon, or barge, shall be moved from the waterway and relocated adjacent to the shoreline in a manner which shall not present an obstruction or hazard to navigation.
 - Any anchor or weight used to secure in the waterway the net or any object to which it is attached or mounted solely for purposes of fishing, including but not limited to any unmanned boat or vessel, floating platform, pontoon, or barge, shall be removed from the water bottom.
 - Any rope, line, chain, or other device used to connect to the shoreline the net and any object to which it is attached or mounted solely for purposes of fishing, including but not limited to any unmanned boat or vessel, floating platform, pontoon, or barge, shall be prohibited. However, the prohibition expressed herein shall not apply when such rope, line, chain, or other device is being used to secure, when not in use, such net and any object to which it is attached or mounted adjacent to the shoreline in a manner which shall not present an obstruction or hazard to navigation.

• Any butterfly net, whether or not it is being fished, that is not marked for identification so that the person owning or responsible for such net can be identified shall be considered contraband. Any agent finding the contraband butterfly net shall immediately seize and take it into custody and may obtain from a judge of any court in the parish where the butterfly net was found an ex parte order forfeiting the contraband and ordering its destruction. An agent of the department or an authorized employee who seizes items as provided in this paragraph is immune from liability and from suit for seizure and destruction of a butterfly net.

SHRIMPER/CRAB TRAP INTERACTION

 A shrimper who catches an unserviceable crab trap shall keep it on the vessel and properly dispose of it on shore. A shrimper that catches an otherwise serviceable trap without a float shall return it to the water with a common float. A common float is defined as an all-white plastic, one-gallon or larger bleach bottle.

COMMERCIAL OYSTERING

SEASONS

- The Louisiana Wildlife and Fisheries Commission designates which public oyster beds are open for fishing by opening or closing the season as biological data indicate a need. The oyster harvest season for state public oyster beds (seed grounds and reservations).
- The season generally runs from the first Wednesday following Labor Day in September through April 30 of the following year; however, there are often exceptions to this for certain seed grounds.
- No public ground or reservation shall be fished for market sacks until the second Monday in October. Consult www.wlf. la.gov for the most recent information regarding oyster seasons.
- The owner of an oyster lease or his designee with written permission, may fish oysters at any time of year on their lease, unless the lease is under a Department of Health and Hospitals (DHH) closure order.
- The Commission shall fix the open season for commercial taking of oysters from Calcasieu Lake and Sabine Lake, which for Calcasieu Lake shall begin on any date between October 15 and November 1 and shall end on April 30 or on a date set by the Commission.

NOTE: Areas opened by the Commission may, however, be closed by DHH for health reasons. Information on closed areas is available from LDWF or from DHH at 1-800-256-2775.

SIZE/POSSESSION LIMITS

- All oysters taken from public grounds for market sales must be 3 inches or greater in length from hinge to mouth. A lessee of private oyster grounds may be permitted to take undersized oysters from public grounds for bedding purposes only.
- Size restrictions do not apply to commercially harvested oysters taken from a private lease.
- Not more than 25 sacks per boat per day may be taken from Sabine Lake.
- Harvest limits in Calcasieu Lake shall be set by the Wildlife and Fisheries Commission not to exceed 25 sacks of oysters per day per licensed vessel.
- Harvest from private leases for commercial purposes is unlimited.
- Recreational oyster fishermen may harvest oysters:
 - In leased areas only with the written permission of the lease holder:

- · In personally leased areas; and
- In areas open to the public for the harvesting of oysters, but shall be limited to two sacks per person (R.S. 56:424c) per day for personal consumption.

METHODS OF TAKING

- Oysters may be taken from public grounds by dredges, scrapers and tongs. Dredges and scrapers shall be no longer than 6 feet in width measured along the tooth bar. The dredge teeth shall be no longer than 5 inches and there shall be no more than seven dredges in use on any one vessel. Dredges shall not be used in such a manner as to remove excessive non-living reef material with seed oyster loads or as to cause physical destruction to the natural reefs.
- The use of dredges in Calcasieu and Sabine lakes is limited to a single hand dredge or a single scraper with mechanical assist that has a tooth or flat bar of no more than 36 inches in length.
- Any oysters taken from the public natural reefs or the oyster seed grounds or reservations, except those in Calcasieu Lake or Sabine Lake, shall be placed only on a vessel which has an Oyster Seed Ground Vessel permit issued. Such permit shall be issued in the name of the vessel owner and shall identify the vessel permitted by including the state registration number or the U.S. Coast Guard documentation number.
- For more information, contact LDWF Marine Fisheries Division at 225-765-2370.
- Oysters from Calcasieu Lake may only be taken by a person holding a valid Calcasieu Lake Oyster Harvester Permit. For more information, contact LDWF at 225-763-5577.
- Each person in charge of an oyster cargo vessel shall purchase an Oyster Cargo Vessel Permit. The permit shall be issued at a cost of \$250 per year for residents and \$1105 per year for non-residents.

LEASES

- Any person who qualifies and who desires to lease a part of the bottom of any state waters shall present to the Secretary of the Louisiana Department of Wildlife and Fisheries a written application and cash deposit of such amount as determined by LDWF.
- Lessees, under the supervision of LDWF, shall stake off and mark the lease water bottoms in order to locate accurately and fix the limits of the water bottoms embraced by each

- lease. Areas shall also be prominently marked with signs that state the lease number and name or initials of the lessee.
- Oysters shall not be harvested from any unmarked lease.

RESTRICTIONS

- Culling oysters, which is the act of discarding undersized oysters and/or non-living reef material (e.g., dead shell, cultch material, etc.), shall be performed only on the open designated public grounds or on private leases on which the fisherman is authorized to take oysters. At no time will the act of culling oysters be permitted in areas closed to harvesting oysters.
- The taking of oysters one-half hour after sunset until one-half hour before sunrise is prohibited.
- Oysters taken from the reefs of this state either for sale or consumption shall be landed in Louisiana, except persons in

- possession of an out-of-state oyster landings permit may land oysters taken from private leases only in any state.
- Sacks or any other types of containers used to hold oysters harvested in Louisiana and placed in commerce must be tagged with a tag issued by LDWF.

OYSTER HARVESTER LICENSE

- Commercial fishermen harvesting or possessing oysters in state waters must purchase an oyster harvester license, in addition to any and all licenses otherwise required.
- Commercial fisherman harvesting oysters from the public oyster seed grounds or reservations, except those grounds of Calcasieu and Sabine Lakes, are required to possess a valid Public Oyster Seed Ground Vessel Permit. Commercial fishermen harvesting oysters from Calcasieu Lake are required to possess a valid Calcasieu Lake Oyster Harvester Permit.

REPTILES AND AMPHIBIANS

GENERAL

- Reptile and amphibian regulations apply to lizards, snakes, turtles, frogs, salamanders, and related species. They do not include alligators.
- Any person engaged in the sale, barter, or trade of native reptiles and amphibians collected in Louisiana must possess either:
 - Reptile and Amphibian Collector's License, or
 - Reptile and Amphibian Wholesale/Retail Dealer's License.
- Any person engaged in acquiring or handling, by any means, native reptiles or amphibians for resale, or engaged in the shipping or transporting of such reptiles or amphibians into or out of Louisiana must possess a Reptile and Amphibian Wholesale/Retail Dealer's License. Act 376 of the 1997 Louisiana Legislature exempts wholesale/retail seafood dealers from this license.

METHODS OF TAKING

- Removal of nesting or nest tending animals is prohibited.
- Traps must be checked daily.
- Turtle traps must be placed in a manner that leaves enough area above the waterline to allow trapped turtles to breath; be marked as "turtle trap," and be constructed as a horizontal, single-throated device.
- A commercial gear license is required to operate a singlethroated hoop net or turtle trap.
- Possession of finfish while turtle trapping is prohibited.
- Use of gasoline to flush animals from hiding places is prohibited.
- Natural cover such as stumps and logs may not be destroyed while searching for animals.
- Frogs may be taken using any visible light and mechanical devices known as frog catchers or with devices that puncture the skin such as gigs and spears.

SIZE/POSSESSION LIMITS

Bullfrogs (*Rana catesbeiana*) and Pig Frogs (*Rana grylio*)

- May be taken year round except during the months of April and May where the season is closed throughout the state.
- No person shall take or possess bullfrogs that are less than 5 inches in length, nor take or possess pig frogs or grunters that are less than 3 inches in length. Length is measured from the tip of the muzzle to the posterior end of the body between the hind legs.
- Exception: Frogs under the legal length may be taken from privately owned ponds or waters by the owner thereof or his authorized representative and may be sold for the purpose of stocking ponds or waters.

Alligator Snapping Turtles (*Macroclemys temminckii*)

- Commercial Take: may not be sold nor caught for purposes of commerce.
- Recreational take: Limit of one per day per boat or vehicle.

Diamondback Terrapins (*Malaclemys terrapin*)

 May not be taken by trap of any kind and may not be taken between April 15 - June 15. All terrapins taken must measure at least 6 inches in length on the plastron (bottom shell plate).

Box Turtles (genus Terrapene)

 May not be sold commercially, and recreational take and possession shall not exceed four.

Green Anoles (Anolis carolinensis)

• Less than 1-3/4 inches snout-vent length or less than 5 inches overall length may not be sold or purchased.

Turtle Eggs

• No turtle eggs may be taken except for those of the red-eared slider (*Trachemys scripta*), wherever found.

REPTILE AND AMPHIBIAN COLLECTOR'S LICENSE

- Anyone gathering reptiles and amphibians for sale must possess a Commercial Reptile and Amphibian Collector's License.
- Alligators are excluded from this provision.
- All non-protected native reptile and amphibian species (frogs, turtles, lizards, salamanders, snakes, etc.), except alligators, can be legally taken by residents possessing a valid recreational fishing license. See "Reptiles and Amphibians" section. Non-residents may purchase a "Threeday Reptile and Amphibian Wholesale/Retail Dealer's License" that is valid for three consecutive days.

REPTILE AND AMPHIBIAN WHOLESALE/RETAIL DEALER'S LICENSE

- Commercial dealers engaged in the buying, selling, acquiring, or handling by any means any species of native reptile or amphibian in Louisiana for resale, or shipping or transporting any native reptile or amphibian into or out of Louisiana must possess a Reptile and Amphibian Wholesale/Retail Dealer's License, Reptile and Amphibian Transport License or Seafood Wholesale/Retail Dealer's License and Seafood Transport Wholesale/Retail Dealer's License if applicable.
- Wholesale/retail seafood dealers are exempt from this license.

PROHIBITED REPTILES AND AMPHIBIANS

The following species may not be taken or collected from the wild in Louisiana:

- Tiger Salamander (*Ambystoma tigrinum*)
- Southern Red Backed Salamander (*Plethodon serratus*)
- Webster's Salamander (Plethodon websteri)
- Mud Salamander (Pseudotriton montanus)
- Red Salamander (*Pseudotriton ruber*)
- Green Sea Turtle (*Chelonia mydas*)
- Hawksbill Sea Turtle (*Eretmochelys imbricata*)
- Kemp's Ridley Sea Turtle (Lepidochelys kempii)
- Leatherback Sea Turtle (*Dermochelys coriacea*)
- Loggerhead Sea Turtle (Caretta caretta)
- Gopher Tortoise (Gopherus polyphemus)
- Ringed Sawback Turtle (Graptemys oculifera)
- Dusky Gopher Frog (Rana sevosa)

WMA AND REFUGE REGULATIONS

COMMERCIAL FISHING

- Permits are required of all commercial fishermen using Grassy Lake, Pomme de Terre, and Spring Bayou WMAs. Drag seines (except minnow and bait seines) are prohibited EXCEPT experimental bait seines allowed on Dewey Wills WMA north of LA 28 in diversion canal. Commercial fishing is prohibited during regular waterfowl seasons on Grand Bay, Silver Lake, and Lower Sunk Lake on Three Rivers WMA.
- Commercial fishing is prohibited on Salvador/Timken, Ouachita, and Pointe-aux-Chenes WMAs EXCEPT commercial fishing on Pointe-aux-Chenes is allowed in Cutoff Canal and Wonder Lake.
- No commercial fishing activity shall impede navigation and no unattended vessels or barges will be allowed. Non-compliance with permit regulations will result in revocation of commercial fishing privileges for the period the license is issued and one year thereafter.
- Commercial fishing is allowed on Pass-a-Loutre and Atchafalava Delta WMAs.
- See Pass-a-Loutre for additional commercial fishing regulations on mullet.
- Commercial fishing is prohibited in the Limited Access Areas on Pass-a-Loutre and Atchafalaya Delta WMAs from September to January each year.

COMMERCIAL ACTIVITIES

- Except for licensed activities otherwise allowed by law, commercial activities are prohibited without a permit issued by the Secretary of LDWF.
- Mudboats or air-cooled propulsion vessels powered by more than 36 total horsepower are prohibited on Atchafalaya Delta, Biloxi, and Pass-a-Loutre WMAs.

Camping and houseboat mooring allowed only in designated areas.

ELMER'S ISLAND WILDLIFE REFUGE

- Commercial fishing, including guide service, is CLOSED.
- Access and use of Elmer's Island is only permitted 30 minutes before official sunrise to 30 minutes after official sunset seven days a week. However, the Secretary of LDWF may restrict any portion of Elmer's Island whenever circumstances exist such that restrictions are necessary to protect the Refuge or to protect the public from harm.
- Camping or overnight activities are not permitted.
- No glass containers are permitted on Elmer's Island Wildlife Refuge.
- The discharge of firearms, including muzzleloaders, bows and arrows, or crossbows are not permitted.
- Maximum speed limit on the Island is 5 MPH.

FORT POLK

Special regulations pertaining to fishing are posted at specific lakes.

GRASSY LAKE

Commercial fishing permitted EXCEPT on Smith Bay, Red River Bay, and Grassy Lake proper on Saturday and Sunday and during waterfowl season. Permits available from area supervisor Spring Bayou Headquarters or Opelousas Field Office.

ISLE DERNIERES BARRIER ISLANDS REFUGE

Isle Dernieres Barrier Islands Refuge (Wine, East, Trinity, Whiskey, and Raccoon Islands) is restricted to all public ac-

- cess except for a 3,000-linear feet by 500-linear feet recreational public use area on Trinity Island (borders western end of California Canal).
- Only recreational fishing is permitted in the public use
- Fishing from boats or wade fishing in the surf areas of the islands is allowed adjacent to restricted islands.

OUACHITA

Commercial fishing CLOSED.

PASS-A-LOUTRE

- Commercial fishing same as outside. Commercial mullet fishing open only in:
 - South Pass
 - Pass-a-Loutre
 - North Pass
 - · Southeast Pass
 - · Northeast Pass
 - · Dennis Pass
 - · Johnson Pass
 - Loomis Pass
 - Cadro Pass
 - Wright Pass
 - Viveats Pass
 - · Cognevich Pass
 - · Blind Bay
 - · Redfish Bay
 - Garden Island Bay
 - · Northshore Bay
 - East Bay (west of barrier islands) and oil and gas canals as described on LDWF Pass-a-Loutre WMA Map

POINTE-AUX-CHENES

- Nighttime activities are prohibited.
- Commercial fishing is allowed in the Cut Off Canal and Wonder Lake.

POMME DE TERRE

- Commercial fishing permitted Monday through Friday EXCEPT closed during duck season.
- Commercial Fishing Permits available from area supervisor, Opelousas Field Office, or Spring Bayou Headquarters.

ROCKEFELLER REFUGE, STATE WILDLIFE REFUGE AND MARSH ISLAND REFUGE

- All commercial fishing and use of any commercial fishing gear on the refuge is prohibited.
- Commercial fishing gear or trawls shall not be permitted in possession while participating in sport fishing on the refuge.
- Commercial fishing gear may be in possession for non-stop access directly across the refuge or safe harbor only. Nighttime activities are prohibited.

SALVADOR

Commercial fishing and nighttime activities are prohibited.

SPRING BAYOU

- Commercial fishing permitted Monday through Friday EXCEPT slat traps and hoop nets permitted any day, and EXCEPT gill or trammel nets or the take or possession of grass carp prohibited.
- Permits available from area supervisor or Opelousas Field
- Commercial fishing CLOSED until after 2 p.m. during **33** waterfowl season.

BOATING INFORMATION

VOLUNTARY GULF OF MEXICO MARINE COMMUNICATIONS PROTOCOL

The voluntary Gulf of Mexico (GOM) communications protocol is an agreed communications format that identifies methods of notification, recommended frequencies, and generally accepted two-way marine VHF radio protocols. It is for use in GOM Outer Continental Shelf areas and State Territorial Waters adjacent to Texas, Louisiana, Mississippi, and Alabama.

The objective is to provide a common voluntary marine communications protocol for GOM resource users to use in alerting parties that will be interacting in the same general area. This protocol will provide a common communication format for notification and feedback between offshore platform and rig operators, and others in responding to the safety needs of all GOM resources users.

Any vessel operator (commercial, for hire (charter/head-boat), recreational fishermen, sport divers, and oil and gas contractors and operators) proposing to approach either fixed or floating drilling, production and support facilities or oil and gas transportation infrastructure should utilize the GOM communications protocol.

PROTOCOL

Any vessel approaching either a fixed or floating offshore facility with the intent of tying to or remaining around (within 1,500 feet of) that facility for any purpose, should contact as far in advance as practical that specific facility using a marine VHF radio on Channel No. 16. All offshore facilities are identified by signage that identifies the area, block, platform, and operator.

This protocol helps GOM offshore facility operators identify vessels approaching or mooring and gives shared resource users a common communication tool. If vessels fail to establish communications, a facility operator is faced with the task of evaluating the vessel's intent. Communications will help operators make a judgment on the activity and help access if the vessel poises a threat to the people or facility.

POTENTIAL HAZARDS TO FISHERMEN WHEN FISHING AROUND OFFSHORE OIL AND GAS PRODUCTION PLATFORMS

Most offshore fishermen target oil and gas production platforms as their fishing location of choice. Petroleum platforms, commonly referred to as "rigs," provide recreation for fishermen and scuba divers because they act as artificial reefs, attracting and establishing aquatic communities, including highly sought food and sport fishes. Also, offshore facilities serve as navigation points for small marine craft. Manned facilities can also provide a haven for small craft operators forced to abandon their vessels during storms or following accidents.

Generally this interaction between fishermen and offshore platform personnel takes place without incident. However, periodically, a fisherman or scuba diver may be asked by platform personnel to move to another location. This request is generally made when certain potentially dangerous activities are taking place onboard the platform and is made for the safety of both platform personnel and the fisherman.

Some of these potential hazards to fishermen occur when construction or maintenance activities are underway. These activities frequently require use of marine support vessels that limit access to the facility and require frequent movement and the possibility for entanglement in anchor lines or mooring hardware exists. Platform cranes making lifts can expose vessels and personnel to dropped objects, and overhead work, such as blasting, welding and burning, or painting, can also potentially expose people and equipment to falling debris and equipment. These activity types are easy to see and the request to move is easily understood.

Some activities taking place on offshore platforms that may also be dangerous are not as easily seen, and therefore, a request to move may be misunderstood. Activities such as well perforating, poisonous gas releases (red flashing light) or emergency shut downs that may require significant venting or flaring may not be visible from the sea surface. Perforating activities require elimination of radio transmissions to help prevent an inadvertent triggering of the explosive charges. Gas releases, some of which may be poisonous (red flashing light), have the potential to drift to the water surface and envelop a vessel, where an open flame or spark could set off the gas.

Therefore, if asked by platform personnel to move to another structure, please understand the request is made for your safety, the safety of the personnel on board the platform, and the safety of the facilities. Please observe common courtesy and move to another location.

EXAMPLE

Contact Request: "Eugene Island 313 "A" Platform, this is M/V Duck, M/V Duck, on Channel 16"

Response: "Eugene Island 313 "A" back to M/V Duck. Switch to Channel No. ."

Follow Up on New Channel: "M/V Duck back; we are 5 miles out and in route to your location for _____ (offloading, fishing, diving, bird watching, etc.) and request assistance in determining your current facility status."

Recognition: "Eugene Island 313 "A" back; we have no current marine traffic or hazardous operations but expect a supply boat later today." If the facility was planning operations that might preclude safe positioning of marine craft or if potentially hazardous lifting or well work is scheduled, the operator would so inform the vessel.

Notification: "M/V Duck back; we are a 25-foot sport fisherman out of Cocodrie with a total of five people on board and will approach your location at 0900 hours and estimate our stay at three hours."

The approaching vessel has established contact, identified its intent to approach or moor, its purpose, and estimated its time of arrival and time at location. The operator is now alerted to the fact that the vessel is approaching with the intent of being in the area and can validate actual activities by visually observing the vessel and its crew.



FRESH FISH, FROM OUR WATERS TO YOUR TABLE

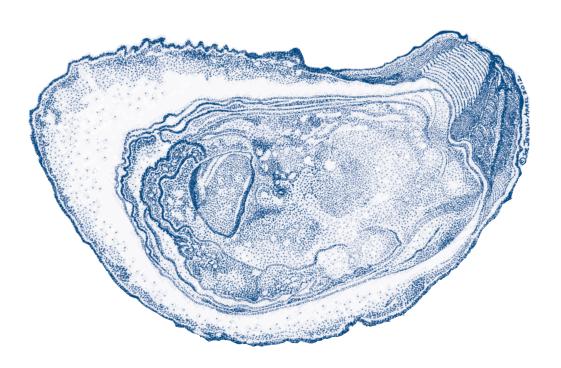
Still have questions about the safety of seafood from the Gulf of Mexico? Get all the facts on the Louisiana Seafood Safety Plan by visiting www.GulfSource.org. GulfSource is a single resource online for you and your family to learn about the seafood testing that has been conducted since the start of the 2010 BP Deepwater Horizon Oil Spill. At the time of publication, nearly 2,500 samples of shrimp, crab, finfish, oysters, water and soil had been tested by Louisiana state agencies. Concerned about the seafood you harvested from the Gulf of Mexico? Call 1-800-442-2511 or e-mail us at askus@gulfsource.org.

Knowing what you're eating is important to your safety and that of your family. Get the most up-to-date fish consumption advisories by visiting www.dhh.la.gov or by calling the Department of Health and Hospitals' Office of Public Health toll-free at 1-888-293-7020. Additional mercury and water health advisories are also available from the Department of Environmental Quality by visiting www. deq.la.gov.



Guide to Mississippi Saltwater Fishing

Rules and Regulations





2012-2013

Mississippi Department of Marine Resources



Mississippi Department of Marine Resources



State of Mississippi

The Honorable Phil Bryant, Governor

Mississippi Commission on Marine Resources

Vernon Asper, Ph.D., Chairman Nonprofit Environmental

Hancock County Organization

Jimmy Taylor, Vice Chairman Charter Boat Operator

Harrison County

Richard Gollott Commercial Seafood Processor

Harrison County

Steve Bosarge Commercial Fisherman

Jackson County

Shelby Drummond Recreational Fisherman

Jackson County

Mississippi Department of Marine Resources

William W. Walker, Ph.D., Executive Director

Printed June 2012

For more information, contact the Mississippi Department of Marine Resources, 1141 Bayview Ave., Biloxi, MS 39530, 228-374-5000.

Visit our website: dmr.ms.gov.

The information provided in this guide is an overview of regulations in effect as of July 1, 2012, concerning saltwater fishing in Mississippi's marine waters prepared in accordance with Mississippi Code Annotated §49-15-18. However, this guide is not, nor is it intended to be, a definitive publication of all regulations appertaining to saltwater fishing in Mississippi. Complete texts of all regulations and statutes are available at the office of the Mississippi Department of Marine Resources and on the MDMR website. While every effort has been made to ensure the accuracy of the information contained in this guide, readers are reminded that in the event of a conflict between state statute and CMR regulations, state statute will take precedence. If you are fishing in another state or federal waters, please consult fishing regulations that would be applicable. Readers are further reminded that the regulations are subject to change.

Federal regulations may differ from state regulations. For federal regulations, contact the Gulf of Mexico Fishery Management Council at 888-833-1844 or gulfcouncil.org.

The Gulf of Mexico Fishery Management Council offers a free fishing regulations App for the Android and the iPhone. The Apps provide immediate access to the most up-to-date commercial and recreational federal fishing regulations for species managed by the Gulf of Mexico Fishery Management Council. Visit the App Store or Android Market to download the App or simply scan the appropriate QR code below with your iPhone or Droid.





Table of Contents

FISHING AND BOAT LICENSES	2
LICENSE FEES	3
RECREATIONAL FISHING LIMITS	4
COMMERCIAL FISHING LIMITS	6
CATCH AND RELEASE	7
SHARKS	8
Recreational & Commercial Shark Limits	•
Common Sharks in Mississippi Waters	
SALTWATER FINFISH	. 12
Methods of Taking	
Special Provisions	
Venting Regulations	
Catch Restrictions	
Common Finfish in Mississippi Waters	
RECREATIONAL FISHING	. 18
Special Provisions	
Charter and Head Boats	
MISSISSIPPI SPORTFISHING RECORDS	
SHRIMP	. 21
Commercial & Recreational Methods of Taking	
Restricted Areas	
Season Legal Size	
Special Provisions	
Live-Bait Shrimping	
OYSTERS	2/1
Methods of Taking	-4
Definitions to Know	
Oyster Reefs	
Special Provisions	
Seasons	
Legal Size & Catch Limits	
CRABS	. 28
Methods of Taking	
Special Provisions	
Commercial & Recreational	
Diamondback Terrapins	
MENHADEN	. 30
DATA REPORTING REQUIREMENTS	.30
PROTECTED SPECIES	.31
MARINE LITTER	. 32
Marine Litter Regulation & Exceptions	
Penalties	
Mississippi Coastal Cleanup	
Mississippi Monofilament Recycling Program	
INVASIVE SPECIES	
GENERAL PENALTIES/LICENSE SALES	36

Fishing and Boat Licenses

FISHING LICENSES

A Mississippi saltwater fishing license is required for anyone to harvest fish in coastal and marine waters (defined as those south of Interstate 10) of this state except:

- Any person under the age of 16.
- <u>Residents</u> who are deemed 100% service-connected disabled by the Veterans Administration or 100% disabled through the Social Security Administration.

Residents 65 years of age or older are required to purchase a lifetime recreational saltwater fishing license for a one-time fee.

A saltwater fishing license is required to fish south of Highway 90. Above Highway 90 and below I-10, either a saltwater or freshwater license will suffice, and above I-10, a freshwater license is required.

OTHER RECREATIONAL LICENSES

The above exemptions apply for recreational crab, shrimp and oyster licenses, but only to vessels registered in the exempt resident's name.

Anyone exempt from these license requirements must have a valid driver's license and proof of service-connected or Social Security disability, if applicable, in his possession while fishing.

Temporary residents stationed at a Mississippi military base can use a military I.D. to purchase a resident fishing license.

Free fishing days – Anyone may fish without a recreational saltwater fishing license in state marine waters, which are waters south of Interstate 10, on July 4 and the first weekend of National Fishing and Boating Week in June.

Saltwater sportfishing, recreational shrimping and recreational crabbing licenses expire 1 year after date of sale.

All commercial boats, whether resident or nonresident, fishing for shrimp, oysters, crabs or finfish (with gill net, trammel net or similar approved nets) within the territorial waters of the State of Mississippi are required to be licensed as described herein.

All commercial seafood licenses expire April 30 of each year.

BOAT LICENSES

Proof of residence must be shown, along with valid boat registration/documentation before any license can be purchased. Proof can be a valid driver's license, homestead exemption, voter's registration card or a Mississippi state tax return.

License Fees

TYPE OF LICENSE	RESIDENT LICENSE FEES
SHRIMP Recreational Shrimp/Captain Under 30' Boat Shrimp/Captain 30' to 45' Boat Shrimp/Captain Over 45' Boat Mississippi Captain's License	\$15 \$60 \$85 \$110 \$10
CRAB Commercial Crab Trawl Commercial Crab Trap Recreational Crab Trap	\$75 \$75 \$5
FISH Recreational Saltwater Fishing License* Fishing Boat License/Gill & Trammel Net Charter Boat Commercial Hook and Line/Gig per Vessel Commercial Hook and Line/Gig per Fisherm Menhaden Boat/Net Lifetime License (for 65 and older)***	\$12.29** \$100 \$200 \$100 \$100 \$150 \$7.29
OYSTER Recreational Tonging Dredging	\$10 \$60 \$110
LIVE BAIT Live-bait Shrimp Dealer Live-bait Shrimp Boat Live-bait Minnow****	\$50 \$100 \$50
BUSINESS LICENSE Interstate Commerce Seafood Dealer/Processor Menhaden Processor Seafood Transport License Fresh Product Permit	\$20 \$100 \$500 \$100 No Charge

^{*}Valid for recreational methods of taking finfish south of U.S. Interstate 10.

**License fee of \$10 plus \$2.29 processing and agent fees.

****In order to catch or transport saltwater minnows, fishermen must obtain a saltwater live-bait minnow license (see p. 13).

Each seafood dealer/processor is required to complete Mississippi trip tickets provided by the MDMR. Commercial fishermen who land and sell their catch to anyone except a licensed Mississippi dealer/processor are required to complete trip tickets and be in possession of a fresh product permit.

License fees for nonresidents may vary. Call the Department of Marine Resources at 228-374-5000 for current license fees if you are a nonresident.

^{***}Residents 65 years of age or older are required to purchase a lifetime recreational saltwater fishing license for a small one-time fee of \$5 plus \$2.29 processing and agent fees.

****In order to catch or transport saltwater minnows, fishermen must obtain a

Recreational Fishing Limits*

	Minimum Length in Inches	Number of Fish Bag/Possession
COBIA	33 FL	2
FLOUNDER	12 TL	15
RED DRUM [♦]	18 TL to 30 TL**	3
SPOTTED SEATROUT	13 TL	15
KING MACKEREL ◆ ◆ ◆	24 FL	2
SPANISH MACKEREL ◆◆◆	No Limit	15
TRIPLETAIL	18 TL	3
VERMILLION SNAPPER ***	10 TL	
LANE SNAPPER * * *	8 TL	
GRAY TRIGGERFISH * * *	14 FL	
ALMACO JACK * * *	No Limit	20
GOLDFACE TILEFISH * * *	No Limit	(in aggregate)
ANCHOR TILEFISH * * *	No Limit	
TILEFISH	No Limit	
BLACKLINE TILEFISH * * *	No Limit	
BLUELINE TILEFISH * * *	No Limit	
GOLIATH GROUPER	No Take	No Take
NASSAU GROUPER * * *	No Take	No Take
WARSAW GROUPER * * *	No Limit	1 per vessel***
RED & YELLOWFIN GROUPERS * * *	20 TL	
BLACK GROUPER * * *	22 TL	4
GAG GROUPER ◆ ◆ ◆	22 TL****	(in aggregate)
SCAMP***	16 TL	
SPECKLED HIND • • •	No Limit	1 per vessel***
RED SNAPPER * * *	16 TL	2
GRAY, SCHOOLMASTER, CUBERA, DOG, MAHOGANY	12 TL	
& YELLOWTAIL SNAPPERS * * *		10
MUTTON SNAPPER * * *	16 TL	
QUEEN, BLACKFIN,	No Limit	(in aggregate)
SILK & WENCHMAN	INO LIIIIIL	
SNAPPERS * *		

^{*}It is illegal to sell any seafood taken with a recreational license.

TL = TOTAL LENGTH - Straight line distance from tip of snout to tip of tail.

FL = FORK LENGTH - Straight line distance from tip of snout to fork of tail.

CFL = CURVED FORK LENGTH - Tip of the upper jaw to the fork of tail measured along the contour of the middle of the body.

Note: Fishing seasons for some species may be closed by order of the Commission on Marine Resources. Advance notice of such closures shall be given.

^{**}Range represents minimum and maximum lengths.

^{***}Recreational fishermen may possess 1 per vessel within four-fish aggregate.

^{****}Recreational fishermen may possess 2 within four-fish aggregate.

^{*}Recreational fishermen may retain only one red drum over 30 inches. ***For openings and closings of federally regulated fish go to www.gulfcouncil.org.

Recreational Fishing Limits*

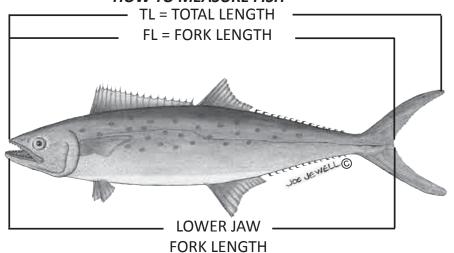
	Minimum Length in Inches	Number of Fish Bag/Possession
GREATER AMBERJACK ◆ ◆ ◆	30 FL	1
LESSER AMBERJACK	14 FL to 22 FL**	5
& BANDED RUDDERFISH ◆ ◆ ◆		(in aggregate)
HOGFISH * * *	12 FL	5
BIGEYE TUNA◆◆◆	27 CFL	No Limit
YELLOWFIN TUNA ◆ ◆ ◆	27 CFL	3
BLUE MARLIN ◆◆◆	99 lower jaw FL	No Limit
WHITE MARLIN ◆ ◆ ◆	66 lower jaw FL	No Limit
SAILFISH * * *	63 lower jaw FL	No Limit
LONGBILL SPEARFISH * * *	No Take	No Take
SHARKS (LARGE COASTALS	37 TL	1 per person/
& PELAGICS)◆◆/◆◆◆		up to 3 per vessel
SHARKS (SMALL COASTALS) ••/	◆◆ 25 TL	4
CRABS - HARD SHELLS	5 ***	No Limit
CRABS - SOFT SHELL	No Limit	No Limit

^{*}It is illegal to sell any seafood taken with a recreational license.

◆◆◆For openings and closings of federally regulated fish go to www.gulfcouncil.org.

Bluefin tuna limits are variable throughout the season and depend on the size category. Refer to www.nmfspermits.com or call 888-872-8862 for updated information. All bluefin catches must be reported to the MDMR Office of Marine Fisheries, 1141 Bayview Ave., Biloxi, MS 39530, or call 228-374-5000.

HOW TO MEASURE FISH



Federal regulations may differ from state regulations. For federal regulations, contact the Gulf of Mexico Fishery Management Council at 888-833-1844 or www.gulfcouncil.org.

^{**}Range represents minimum and maximum lengths.

^{***}As measured from the tip of one lateral spine across the back of the shell to the tip of the opposite lateral spine.

^{****}Recreational fishermen may possess 2 within four-fish aggregate.

^{*}Recreational fishermen may retain only one red drum over 30 inches.

[◆] Possession of certain coastal sharks is prohibited. See p. 8 and federal regulations for more information.

Commercial Fishing Limits

	Minimum Length in Inches	Number of Fish Bag/Possession
COBIA*	33 FL	2
MULLET	10 TL	No Limit
FLOUNDER	12 TL	Quota***
RED DRUM [♦] ◆	18 TL to 30 TL*	Quota***
SPOTTED SEATROUT	14 TL	Quota***
KING MACKEREL	24 FL	3,000 lbs
SPANISH MACKEREL	14 FL	No Limit
GOLIATH GROUPER	No Take	No Take
NASSAU GROUPER	No Take	No Take
RED GROUPER	18 TL	
YELLOWFIN GROUPER	20 TL	No Limit
GAG GROUPER	22 TL	
BLACK GROUPER	24 TL	No Limit
SCAMP	16 TL	No Limit
TRIPLETAIL	18 TL	3
RED SNAPPER	13 TL**	IFQ**
VERMILLION SNAPPER	10 TL	No Limit
LANE SNAPPER	8 TL	No Limit
GRAY TRIGGERFISH	14 FL	No Limit
GRAY, SCHOOLMASTER,	12 TL	No Limit
CUBERA, DOG, MAHOGANY		
& YELLOWTAIL SNAPPERS		
MUTTON SNAPPER	16 TL	No Limit
GREATER AMBERJACK	36 FL	No Limit
LESSER AMBERJACK	14 FL to 22 FL*	No Limit
& BANDED RUDDERFISH		
HOGFISH	12 FL	No Limit
BIGEYE TUNA	27 CFL	No Limit
BLUEFIN TUNA	No Take	No Take
YELLOWFIN TUNA	27 CFL	No Limit
BLUE MARLIN	No Take	No Take
WHITE MARLIN	No Take	No Take
SAILFISH	No Take	No Take
LONGBILL SPEARFISH	No Take	No Take
CRABS - HARD SHELLS	5 ****	No Limit
CRABS - SOFT SHELL	No Limit	No Limit

[◆]It is illegal to sell cobia caught in Mississippi territorial waters or cobia landed in Mississippi.

Federal regulations may differ from state regulations. For federal regulations, contact the Gulf of Mexico Fishery Management Council at 888-833-1844 or gulfcouncil.org.

^{◆◆}Commercial fishermen may retain only one red drum over 30 inches.

^{*}Range represents minimum and maximum lengths.

^{**}It is illegal to sell, barter or trade any species of reef fish without possessing the proper federal permits and/or licenses required by the NOAA Gulf of Mexico Reef Fish Fishery Management Plan and complying with any other conditions set forth by federal or state regulations for the management of the identified reef fish. IFQ = Individual Fishing Quota.

^{***}The season will run from Jan.1 through Dec. 31 each year. Total allowable catch limits (TAC) are 74,000 pounds for flounder, 35,000 pounds for red drum and 40,000 pounds for spotted seat-rout. When landing reports, as required by law, show the TAC has been reached for a given species, MDMR will, with adequate notice, issue a news release and public notice closing state waters to commercial fishing for that species for the remainder of that fishing year.

^{****}As measured from tip of one lateral spine across the back of the shell to tip of opposite lateral spine.

Note: Fishing seasons for some species may be closed by order of the Commission on Marine Resources. Advance notice of such closures shall be given.

Catch and Release

WHY RELEASE FISH?

- 1. A fish is too valuable a resource to be caught only once.
- 2. A personal commitment to conservation adds fun to fishing.
- 3. Size, season and bag regulations make release of some fish mandatory.

HOW TO BEGIN

- 1. Use barbless or circle hooks that are made from metals that rust quickly.
- 2. Set your hook immediately. Try to prevent a fish from swallowing the bait.
- 3. Work a fish out of deep water slowly, so it can adjust to the pressure change.
- 4. Otherwise, land your quarry quickly; don't play it to exhaustion.

HANDLING YOUR CATCH

- 1. Leave the fish in the water (if possible) and don't handle it.
- 2. Net your catch only if you cannot control it any other way.
- 3. When you must handle a fish: Use a wet glove or rag to hold it; turn a fish on its back or cover its eyes with a wet towel to calm it; don't put your fingers in the eyes or gills of your catch. Larger fish may be kept in the water by holding the leader with a glove or by slipping a release gaff through the lower jaw. Avoid removing mucus or scales.

REMOVING THE HOOK

- 1. If possible, back the hook out the opposite way it went in.
- 2. Cut the leader close to the mouth if a fish has been hooked deeply or if the hook can't be removed quickly.
- 3. Use needle-nose pliers, a hemostat or a hookout to remove the hook and protect your hands.
- 4. For a larger fish in the water, slip a gaff around the leader and slide it down to the hook. Lift the gaff upward while pulling downward on the leader.
- 5. Do not jerk or pop a leader to break it. This could kill the fish.

THE RELEASE

- 1. Gently place the fish in the water, supporting its midsection and tail.
- 2. Resuscitate an exhausted fish by moving it back and forth or tow it alongside the boat to force water through its gills.
- 3. For fish pulled up from deepwater, air bladder deflation is achieved by inserting an approved venting tool through the side of the fish immediately behind the upper part of the pectoral fin base (see diagram p. 14). The deflation position varies among species. However, penetration at a point below the 4th or 5th dorsal fin spine is generally appropriate.
- 4. Watch the fish to make sure it swims away.
- 5. If it doesn't, recover the fish and try again.

Sharks

The numerous shark species are divided into three management groups:

I. LARGE COASTAL SHARKS

sandbar** Carcharhinus plumbeus blacktip Carcharhinus limbatus dusky* Carcharhinus obscurus spinner Carcharhinus brevipinna silky* Carcharhinus falciformis bull Carcharhinus leucas bignose* Carcharhinus altimus narrowtooth* Carcharhinus brachyurus Galapagos* Carcharhinus galapagensis night* Carcharhinus signatus Caribbean reef* Carcharhinus perezi tiger Galeocerdo cuvier lemon Negaprion brevirostris sand tiger* Odontaspis taurus bigeye sand tiger* Odontaspis noronhai Ginglymostoma cirratum nurse

scalloped hammerhead Sphyrna lewini
great hammerhead Sphyrna mokarran
smooth hammerhead Sphyrna zygaena
whale* Rhincodon typus
basking* Cetorhinus maximus
white* Carcharodon carcharias

II. SMALL COASTAL SHARKS

Atlantic sharpnose Rhizoprionodon terraenovae
Caribbean sharpnose* Rhizoprionodon porosus
finetooth Carcharhinus isodon
blacknose Carcharhinus acronotus
smalltail* Carcharhinus porosus

bonnethead Sphyrna tiburo
Atlantic angel* Squatina dumeril

^{*}Possession of these species is prohibited by state regulation and federal law.

^{**}Sandbar sharks may only be possessed by fishermen possessing a research fishery permit issued by the National Marine Fisheries Service.

III. PELAGIC SHARKS

shortfin mako

longfin mako*

porbeagle

thresher

bigeye thresher*

Shortfin mako

Isurus oxyrinchus

Isurus paucus

Lamna nasus

Alopias vulpinus

Alopias superciliosus

Prionace glauca

oceanic whitetip Carcharhinus longimanus

sevengill* Heptranchias perlo sixgill* Hexanchus griseus bigeye sixgill* Hexanchus vitulus

RECREATIONAL SHARK LIMITS

Recreational fishermen may possess no more than 1 of the large coastal and pelagic shark species per person and no more than 3 of the large coastal and pelagic shark species per vessel.

The minimum size limit for large coastal sharks is 37 inches total length.

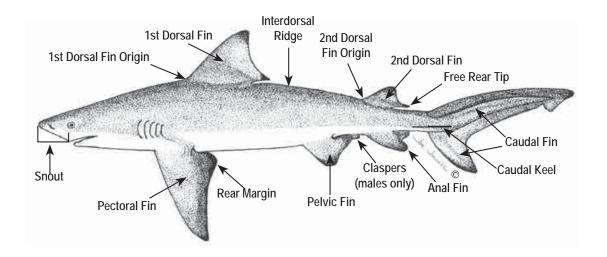
Of the small coastal shark species group, recreational fishermen may possess 4 sharks per person per day.

The minimum size limit for small coastal sharks is 25 inches total length.

COMMERCIAL SHARK LIMITS


All shark species are under federal quotas.

The practice of finning, which is removing only the fins and returning the remainder of the shark to the sea, <u>is illegal</u>.




^{*}Possession of these species is prohibited.

Common Sharks in Mississippi Waters




One of the largest sharks commonly found in inshore waters, it can reach lengths of greater than 10 feet. One of the few sharks that regularly move into fresh water. The most distinguishing characteristic of this shark is its large robust body. This shark is also characterized by a short snout that is blunt and rounded.



As the name indicates, this shark's fins are tipped in black *except* for the anal fin. It is a medium-size shark, but can reach lengths of 9 feet. This shark is very active when hooked and will jump out of the water.

Common Sharks in Mississippi Waters



The spinner shark gets its name from a behavior where it leaps out of the water and spins in midair. It is very similar to the blacktip shark, but all its fins are blacktipped, including the anal fin. It can reach lengths up to 9 feet and is extremely active when hooked.



The most common shark in Mississippi coastal waters, this shark rarely exceeds 4 feet in length. It is characterized by a slender build and white blotches on the body. The origin of the second dorsal fin is about mid-base of the anal fin. These sharks are also called "wormies" by coastal fishermen.

Saltwater Finfish

METHODS OF TAKING

A Recreational Fishing license is required for all methods of finfish harvest.

Saltwater finfish may be taken from Mississippi waters by any of the following methods:

- Hook and line: cane pole, handline or rod and reel.
- Trotline: Anyone trotline fishing south of Interstate 10 must be registered with MDMR and be issued a unique number that is to be attached, along with fisherman's name, to both ends of trotline on metal tags, written in indelible ink so that it is readable by MDMR personnel.
- Spear or gig.
- Cast nets and brail (brill) nets: Not to exceed 12 feet in radius, may be used in marine waters only. No freshwater species may be in a fisherman's possession while he is using a cast net or brail net.
- Small-mesh beach seines under 100 feet in length and with a maximum 1/4-inch-square mesh size.
- Trammel or gill nets, seines or any similar contrivance must be under 1,200 feet in total length. Gill and trammel nets must have a minimum 1-1/2-inch-square mesh size. From Oct. 15 through Dec. 15 of each year, gill and trammel nets must have a minimum square-inch mesh size of 1-3/4 inches. Gill and trammel nets must be made of DMR-approved degradable materials.
- Permitted eel traps must have a minimum of 1/2- by 1-inch-square mesh size.

SPECIAL PROVISIONS

Commercial fishing is prohibited north of the CSX Railroad bridge in the 3 coastal counties of Mississippi.

In addition, the National Park Service prohibits commercial fishing within the Gulf Islands National Seashore boundary, which is a 1-mile perimeter around Ship, Horn and Petit Bois islands.

Any person or company selling or transporting for sale any species of fish that does not meet Mississippi state size limits or for which the season is closed must possess valid documentation from the state or country of origin evidencing that the fish were legally harvested.

Commercial eel permit: A special permit and regulations for commercial eel fishing must be obtained from the Department of Marine Resources.

All fish traps or pots and eel traps or pots must be clearly marked with the owner's full name, permit or license number. All fish traps or pots and eel traps or pots must be checked and emptied at least once every 48 hours.

<u>Live-bait minnow license</u>: In order to catch or transport saltwater minnows for sale, fishermen must obtain a saltwater live-bait minnow license (see license fees p. 3).

All minnow traps placed in or on the marine waters of Mississippi must have a corrosion-resistant metal or plastic tag permanently attached to the trap and stamped with the licensed owner's full name. The minimum height of the letters shall be at least 3/16 of an inch.

The possession of a gill net, trammel net or like contrivance, or any other equipment prohibited for use in the taking or harvesting of seafood on a vessel on the marine waters of this state where the use of the net, contrivance or equipment is prohibited, shall constitute *prima facie* evidence that an offense has been committed to take or harvest seafood with nets, contrivances or equipment prohibited by this chapter, unless the vessel is:

- (a) Anchored or moored at a permanent facility intended for the mooring of vessels;
- (b) Traveling directly between a marina, harbor or public boat launching facility and a U.S. Coast Guard marked and maintained navigation channel; OR
- (c) Traveling within a U.S. Coast Guard marked and maintained navigation channel.

The use of gill or trammel nets is prohibited within 1/2 mile of the shoreline. All nets, regardless of type, must be clearly marked with the owner's name or license number. Floats or buoys must be placed at intervals of 100 feet or less.

Nets, seines or any like contrivance are not permitted in the following areas: Within any river, bayou, creek, canal, stream, tributary, lake, bay, inlet or other water source entering into salt waters, except:

- Point Aux Chenes Bay.
- Middle Bay Jose Bay.
- L'Isle Chaude Bay.
- Heron Bay.
- South Rigolets.
- Biloxi Bay, south of a line between Marsh Point, Ocean Springs and Grand Bayou, Deer Island.
- Pascagoula Bay, south of a line beginning at a point on the shoreline at the southern terminus of range lines R7W and R6W near Camp Lamotte; thence southeasterly along the most direct line to the southernmost point of Twin Islands; thence easterly along the most direct line to the southern point of Rabbit Island; thence easterly along the most direct line to beacon "Occ R 4 sec 100 feet" on the eastern side of Northrop Grumman Ship Systems; thence southeasterly following the shoreline of the southeasternmost point

of Northrop Grumman Ship Systems; thence easterly along the most direct line to the southernmost point of land adjoining the entrance of Yazoo Lake and South Rigolets and Biloxi Bay south of a line drawn between Marsh Point and Grand Bayou.

Nets, seines or fish traps used for catching fish are not permitted within 1,200 feet of any pier or harbor. Nets, seines or fish traps are not permitted within 100 feet of the mouth of any bay, bayou, creek, canal, stream, lake, inlet, channel or tributary or within any area that would block the mouth of any such body of water. (*Please note: gill and trammel nets are prohibited within 1/2 mile of the shoreline.*)

Purse seines may not exceed 1,500 feet in length, except those used expressly to catch menhaden. Menhaden purse seines must have a mesh size no smaller than 1/2-inch square (1-inch stretch).

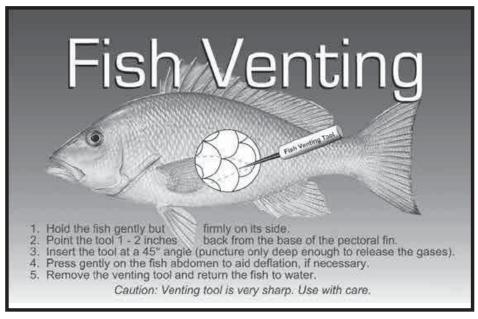
VENTING REGULATIONS

All fishermen fishing for reef-associated species (snappers, groupers, triggerfish and amberjack) must possess and utilize the tools described below:

Dehooking tool: The hook removal device is required to be constructed to allow the hook to be secured and the barb shielded without re-engaging during the removal process. This requires the dehooking end to be blunt, and all edges rounded. The device must be of a size appropriate to secure the range of hook sizes and styles used in the reef-fish fishery.

Venting tool: The venting tool must be a sharpened, hollow instrument, such as a hypodermic syringe with the plunger removed, or a 16-gauge needle fixed to a hollow wooden dowel. *Use of tools such as a knife or ice pick is not permissible.*

Hooks: NON-stainless steel circle hooks are required when using natural baits while fishing for all reef species including red snapper.



CATCH RESTRICTIONS

King mackerel fishing is defined as a fishing activity in which the sole purpose is to catch king mackerel. Catching in excess of 10 percent by weight of species other than king mackerel while net fishing for king mackerel is prohibited.

Mullet fishing is defined as any net-fishing activity in which 90 percent or more of the total catch by weight consists of mullet. Mullet fishing using traps, seines or nets other than cast or brail nets is not permitted within 1,200 feet of any public or hotel pier nor within 300 feet of any private pier, provided that such piers are in usable condition and extend 75 feet or more from the shoreline. Nets must not exceed 1,200 feet in length.

The commercial season will run from Jan. 1 to Dec. 31 each year. Total allowable catch limits (TAC) for the 2012 season and each following will be 74,000 pounds for flounder, 35,000 pounds for red drum and 40,000 for spotted seatrout. When landing reports, as required by law, show the TAC has been reached for a given species, MDMR will, with adequate notice, issue a news release and public notice closing state waters to commercial fishing for that species for the remainder of that fishing year.

Purse seines may not be used to catch in excess of 5 percent by weight in any single set of the net, any of the following fishes:

- Bluefish
- Cobia (ling or lemonfish)
- Dolphin
- Jack crevalle

- King mackerel
- Pompano
- Spanish mackerel
- Spotted seatrout (speckled trout)

It also is illegal for any vessel carrying a purse seine to have on board in excess of 10 percent by weight of the total catch any of the aforementioned species.

It is further illegal for any vessel carrying a purse seine to have on board any quantity of red drum (redfish).

Commercial fishermen may retain two cobia per person for personal consumption.

It is illegal to sell cobia caught in Mississippi territorial waters or landed in Mississippi.

Common Finfish in Mississippi Waters


Red Snapper *Lutjanus campechanus*



Mullet *Mugil cephalus*



Lane Snapper *Lutjanus synagris*



Red Drum *Sciaenops ocellatus*



Gray Snapper (Mangrove)

Lutjanus griseus



Vermillion Snapper (Beeliner)

Rhomboplites aurorubens



Abounding around the offshore artificial reefs and other bottom obstructions, the red snapper is a coveted foodfish along the Gulf Coast. These brilliantly colored fish are distinguished by their red coloration and reef-dwelling habits. Snapper are typically caught on heavy tackle, using cut fish for bait. Please be aware, juveniles will have a dark spot below the dorsal fin.

Both striped and white mullet are called "Biloxi Bacon" along the Mississippi Gulf Coast as this species is a staple for subsistence fishermen and a principal prey species for larger fish. Mullet are most commonly taken using cast nets. Hook-and-line fishermen can catch these fish with very small hooks and doughball baits.

The color pattern of this snapper makes it easy to distinguish from the other snappers that occur along the Mississippi Gulf Coast. They are a red color with 8 to 10 yellow/gold horizontal stripes along the sides and a black spot beneath the dorsal fin. This species is less abundant than either the red or vermillion snappers.

Redfish are another favorite species of local anglers. These bruisers can get upwards of 30 pounds. Feeding habits are intermediate between their cousins, the bottom-feeding black drum and the more surface-feeding spotted seatrout. Blue crabs and gold spoons are among the best bait to use for catching redfish.

This small snapper is commonly found inshore congregating around seagrass beds, rocky areas and piers. This species is often found in mixed schools with pinfish and pigfish. As they grow larger they move offshore over hard bottoms and can be caught around artificial reefs.

This snapper is bright red in color and its body shape is narrower than that of the red snapper. Vermillion snapper are small snapper which are found in the same habitat as red snapper and caught on the same type of baits.

Common Finfish in Mississippi Waters

King Mackerel Scomberomorus cavalla



Kings are constantly on the move and migrate along the entire northern Gulf of Mexico, where they may congregate around oil rigs, offshore wrecks and shoalwater. King mackerel in excess of 60 pounds are taken each year by fishermen who troll and cast for them as far south as the mouth of the Mississippi River.

Gag Grouper *Mycteroperca microlepis*



During the summer months when the water temperatures increase along the coast, juvenile gag grouper are often caught by fishermen around rock piles and pilings. The larger adults occur offshore in deeper water, usually over hard bottoms and around some kind of structure.

Spanish Mackerel *Scomberomorus maculatus*



Spanish mackerel are abundant in the Mississippi Sound from early summer through midfall. Caught best on fast-moving, silvery lures, they form the summer staple of the charter fishery. Care should be taken when removing these toothsome critters from the hook.

Spotted Seatrout *Cynoscion nebulosus*



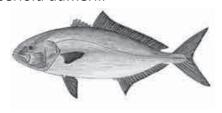
Locally called speckled trout or simply "speck," this fish is widely sought in coastal waters Gulfwide. Specks upwards of 5 pounds are not uncommon, but the average school trout will be around a pound or so. Trout can be caught year-round, but spring and fall are peak fishing times.

Cobia *Rachycentron canadum*



Called lemonfish locally, the cobia is truly a big game species. Lemonfish up to 100 pounds are caught annually during the spring run. Lemonfish have a decided preference for congregating around buoys, anchored vessels, etc. Live catfish or white trout are preferred bait, though a jig or feather might also entice a big lemon into striking.

Greater Amberjack *Seriola dumerili*



This fish is generally found around deep water oil rigs or artificial reefs. Greater amberjack can reach weights in excess of 100 pounds and can put up an excellent fight when hooked. The greater amberjack is the largest of the four amberjack species that occur in the Gulf of Mexico.


Recreational Fishing

SPECIAL PROVISIONS

Please see the "Fishing Licenses" section (pp. 2-3) in the front of this booklet for more information on Mississippi recreational saltwater sportfishing licenses and Mississippi's free saltwater sportfishing days. A recreational saltwater fishing license is required for all methods of recreational finfish harvest.

It shall be unlawful for recreational fishermen to sell or offer for sale any seafood caught in or landed in the State of Mississippi, and only licensed commercial fishermen may catch and sell seafood. Furthermore, it shall be unlawful for any person, firm or corporation to purchase, buy, barter for or trade for any seafood caught in or landed in the State of Mississippi that was caught or landed by a recreational fisherman or that was transported into the State of Mississippi by a recreational fisherman.

Recreational fishermen not fishing in Mississippi waters may transport and land fish that meet the minimum size and creel limits of the waters in which they were legally caught. Said recreational fishermen must possess a valid saltwater sportfishing license as may be required in the waters where the fish were caught. In the absence of minimum size or creel limits in another jurisdiction, Mississippi law will prevail.



CHARTER AND HEAD BOATS

Persons on a licensed charter boat or head boat may possess a 2-day bag limit only when complying with the following conditions and only for the species listed in subsection H as listed below:

- A. Charter boats must be less than 100 gross tons and meet U.S. Coast Guard requirements to carry six or fewer passengers.
- B. Head boats must hold a valid certificate of inspection issued by the Coast Guard.
- C. The charter boat or head boat must possess a federal reef fish permit if fishing for reef fish or in possession of reef fish in federal waters.
- D. The charter boat or head boat must have two Coast Guard-certified captains aboard (as required by Coast Guard regulations for trips over 12 hours).
- E. Each person aboard the charter boat or head boat must possess a certificate issued in the name of the chartering company, stating the time and date the charter left the dock, and the trip must be in excess of 24 hours.
- F. Charter vessel captain and crew are prohibited from keeping a recreational bag limit of red snapper.
- G. For-hire vessel captains and crew are prohibited from retaining a recreational bag limit of greater amberjack.
- H. King and Spanish mackerel, snappers (red, vermillion, lane, gray, mutton, yellowtail, schoolmaster, cubera, dog, mahogany, queen, blackfin, silk and wenchman), groupers (misty, snowy, yellowedge, warsaw, speckled hind, red, yellowfin, black, gag, scamp, yellowmouth, rock hind and red hind), hogfish, gray triggerfish, lesser amberjack, banded rudderfish, almaco jack, goldface tilefish, anchor tilefish, blackline tilefish, blueline tilefish and greater amberjack.

Charter and recreational fishermen fishing in the Gulf of Mexico over 24 continuous hours may possess filleted fish in Mississippi waters, if they have filed a float plan with the Department of Marine Resources in advance and have a signed copy aboard their boats. Float plans are available at the Department of Marine Resources during regular working hours, Monday through Friday from 8 a.m. to 5 p.m. Float plans must be filed and received during these times, before the boat's departure on the fishing trip. A float plan does not allow anglers to possess a 2-day catch.

Mississippi Sportfishing Records

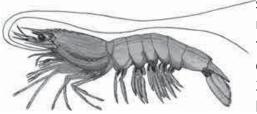
To qualify for saltwater sportfishing record consideration, anglers must complete an official application obtained from the Mississippi Department of Marine Resources and must abide by the following rules:

- 1. Fish must be hooked, fought and brought to net or gaff by the applicant with no help from any person, except that another person may operate the net or gaff. Catches on handlines or other nonsporting equipment will not be considered.
- 2. a. <u>Conventional Records</u>: Fish must be legally caught in a sporting manner on rod, reel and line or pole and line, and hooked with any legal hook or lure.
 - b. <u>Fly-Fishing Records</u>: Fish must be legally caught using conventional fly-fishing tackle. The lure used must be a recognized type of artificial fly. Treble hooks are prohibited. The use of any other type of lure or natural bait, either singularly or attached to the fly is prohibited. The fly used must be submitted with the application.
- 3. Two (2) color photographs should be submitted with each application:
 - a. One (1) of angler and fish.
 - b. One (1) showing a clear, close-up side view of the fish. Photos become the property of the Department of Marine Resources.
- 4. Fish MUST be weighed on certified scales or scales legal for trade, i.e., grocery store scales, etc. The weighing must take place in the presence of two witnesses other than the applicant who MUST sign the application form or a separate statement attesting that they witnessed the OFFICIAL weight. NO provision for weight loss will be allowed. The actual weight of the fish AT THE TIME OF WEIGHING will be the OFFICIAL WEIGHT. It is also desirable to include signature(s) on the application form of the witness(es), if any, to the actual catching of the fish. Witnesses to the weight and catch CANNOT be the same persons. Rodeo entries are considered valid and acceptable weights.
- 5. Length of the fish must be measured in a straight line from the tip of the snout to the tip of the tail AND from the tip of the snout to the fork of the tail (see diagram on p. 5).
- 6. Girth of the fish will be measured around the thickest portion of the body.
- 7. Applications for saltwater species SHALL be positively identified AND verified by a professional fisheries biologist and/or a rodeo weighmaster.
- 8. Only fish caught in Mississippi waters or fish caught in adjacent waters and landed in a Mississippi port will be considered.
- 9. The Mississippi Department of Marine Resources reserves the right to further check fish identification or verification of witnesses and to refuse any application that is questionable. It will be considered "just cause" for disqualification of current application and any previous records established by anyone who knowingly falsifies a Record Application. All rules will be strictly adhered to. The decision of the Mississippi Commission on Marine Resources will be final.

Shrimp

COMMERCIAL METHODS OF TAKING

During open seasons and in open areas, saltwater shrimp may only be taken with shrimp trawls, trawls, butterfly nets, skimmer nets, push trawls, beach seines and cast nets. North of the barrier islands, within the Mississippi Sound,



shrimp may only be taken with a single net, no larger than 50 feet along headrope and 60 feet along footrope, or not more than 2 nets, each no larger than 25 feet on headrope and 32 feet on footrope. A test (or try) trawl no longer than 12 feet along headrope and 15

feet along footrope and used with boards not more than 30 inches in length is permitted. Trawl doors shall not exceed 8 feet by 43 inches.

Licensed shrimp trawlers may keep up to 25 pounds in total of white trout, croaker, black drum, ground mullet, gafftopsail catfish and flounder and three dozen blue crabs for personal consumption.

It shall be unlawful to use skimmer trawls or wing nets with a maximum size greater than 25 feet on the headrope and 32 feet on the footrope.

All recreational and commercial shrimp vessels with a mechanical assisted retrieval system must have a Turtle Excluder Device (TED). Skimmer trawl vessels may use 55-minute tow times instead of TEDs.

RECREATIONAL METHODS OF TAKING

A recreational shrimp license is required for shrimp harvest by trawl. Recreational shrimp harvest by cast net does not require a recreational fishing license, unless retaining finfish.

Recreationally harvested shrimp cannot be sold.

All crabs and finfish harvested by recreational fishermen may be kept for personal consumption, but **MUST** meet minimum size and creel limits.

Cast nets or brail (brill) nets not exceeding 12-feet maximum radius may be used to catch up to 50 pounds of shrimp (heads on) per person, per day for personal consumption only in the bays located within and surrounding the cities of Bay St. Louis, Biloxi, Ocean Springs, Gautier and Pascagoula.

Persons catching shrimp with cast nets or brail nets shall not remove the heads of the shrimp on site.

Small mesh beach seines under 100 feet in length and with a maximum 1/4-inch-square mesh size are permitted.

Holders of a recreational shrimp trawling license are limited to the use of a single net measuring no larger than 16 feet along the headrope.

RESTRICTED AREAS

Trawling is not generally permitted in any area within 1/2 mile of the mainland, except by duly licensed live-bait dealers. Please contact the Department of Marine Resources for more details on closed areas.

Trawling is prohibited north of the Intracoastal Waterway (tugboat channel) starting at midnight Dec. 31 of each year. The area south of the Intracoastal Waterway (tugboat channel) will be closed to trawling after April 30 of each year and prior to the opening of shrimp season (special extensions may be made by the Commission on Marine Resources pending sampling findings).

It shall be unlawful to recreationally or commercially trawl within the boundaries of the Gulf Islands National Seashore, which is a 1-mile perimeter around Ship, Horn and Petit Bois islands.

SEASON

Shrimp season is officially opened by public notice at such time that the Department of Marine Resources' Office of Marine Fisheries has determined that the shrimp have reached legal size.

LEGAL SIZE

Shrimp smaller in size than 68 count to the pound are not to be taken in Mississippi waters, except by licensed live-bait boats.

SPECIAL PROVISIONS

It is illegal for anyone to wash a trawl by pulling it within any waters that are closed to shrimping. It also is illegal for anyone to clean nets by pulling them within any waters that are closed to the use of that size, type or number of trawls.

It is illegal to use a saltbox in Mississippi waters in which the salt solution exceeds 100 parts per thousand salinity.

Commercial shrimpers are permitted to sell their legally caught shrimp live.

For the latest updates on the Mississippi shrimp fishery, call the toll-free 24-hour Shrimp Information Hotline 1-866-We Trawl (866-938-7295).

LIVE-BAIT SHRIMPING

Live-bait catcher boats are prohibited from trawling north of the CSX Railroad bridge in the three coastal counties of Mississippi.

The live-bait fishery is viewed as a service to recreational fishermen and to the tourist industry of Mississippi. The special privileges granted and the regulations imposed are intended to ensure that this service may be performed with minimal impact on shrimp and fish populations.

Written application for live-bait licenses must be made to the Mississippi Commission on Marine Resources.

Shrimp of 100 count to the pound are the minimum legal size for licensed livebait dealers. Live-bait dealers must mark their boats and transport vehicles with the designation "LIVE BAIT" in letters at least 6 inches high on both the port and starboard sides of the vessel and at least 4 inches high on the transport vehicle. The name of the bait camp must be similarly displayed on the boat and transport vehicle.

Live-bait boats must be equipped to adequately maintain live shrimp on board. Such boats also are restricted to tows of 25 minutes or less and are not permitted to have on board in excess of 30 pounds of dead shrimp at any time.

Live-bait trawling is permitted only during the hours beginning 30 minutes before sunrise and ending at sunset, then only using a trawl no larger than 16 feet on the headrope and 22 feet on the footrope, except areas west of Bayou Caddy, where trawls may be 25 feet on the headrope and 32 feet on the footrope. Special areas may be opened to live-bait trawling and additional restrictions imposed.

Fish caught coincidental to a live-bait operation may be retained and sold for chum. Fish retained must be of legal commercial size. However, if crabs are to be kept, the dealer is required to hold a valid Mississippi commercial crab license.

Live-bait camps must meet the following special requirements:

- Each camp must have adequate holding and aerating systems, which must be cleaned of dead shrimp at least every 12 hours.
- No bulk sales of dead shrimp are permitted. Dead shrimp may be sold only
 with the heads attached and in containers holding no more than 16 ounces.
 No more than five (5) 16-ounce containers may be sold to an individual in
 1 day.
- Someone must be readily available to serve customers during appropriate hours, and each live-bait dealer application must include these hours, at least eight hours per 24-hour period.
- Location of the camp must be accessible to the general public by public road or waters located within the three coastal counties.

Purchasing dead shrimp in bulk quantities from a live-bait dealer is illegal and punishable by a \$5,000 fine for the first offense. Additional information and regulations governing live bait are available from the Mississippi Department of Marine Resources.

Oysters

METHODS OF TAKING

A recreational oyster license is required for all methods of oyster harvest. During open season, oysters may be taken only by hands, tongs and dredges.

Dredges for oystering may not exceed 140 pounds in weight nor may they have an excess of 16 teeth. Teeth on the dredge must be 5 inches or less in length.

Restrictions on the maximum number of dredges carried or the maximum number of sacks that may be harvested daily will be established seasonally by the Commission on Marine Resources.

DEFINITIONS TO KNOW*

APPROVED AREA

The classification of a state shellfish growing area, which has been approved by the State Shellfish Control Authority (SSCA) for growing or harvesting shell-fish for direct marketing. The classification of an approved area is determined through a sanitary survey conducted by the SSCA. An approved shellfish growing area may be temporarily closed when a public health emergency, hurricane or flooding is declared.

CONDITIONALLY APPROVED AREA

The classification of a state shellfish growing area determined by the SSCA to meet approved area criteria for a predictable period. The period is conditional upon established performance standards specified in a management plan. A conditionally approved shellfish growing area is closed when the area does not meet the approved growing area criteria and is temporarily closed by the SSCA.

RESTRICTED AREA

State waters that have been classified by the SSCA as an area from which shellfish may be harvested only by permit from the SSCA and are subjected to suitable and effective treatment through relaying.

PROHIBITED AREA

A growing area where there is no current sanitary survey or where the sanitary survey or other monitoring program data indicate that fecal material, pathogenic microorganisms, poisonous or deleterious substances, marine toxins or radionuclides may reach this area in excessive concentrations. The taking of shellfish for any human food purposes from such areas is prohibited.

^{*}Definitions from the National Shellfish Sanitation Program's "Guide for Control of Molluscan Shellfish," 2009 Revision.

OYSTER REEFS

Oysters may be taken only from those waters approved for shellfish harvest by the Commission on Marine Resources. These area waters are subject to reclassification.

The harvesting, shucking, processing and sale of oysters must conform to all regulations specified by state statute and in the regulation adopted by the Commission on Marine Resources.

Several natural reefs are located in approved waters. They include:

- Pass Marianne Reef
- Telegraph Reef
- Buoy Reef
- Umbrella Reef
- Pelican Key Reef

The major natural oyster reefs known to be located entirely within conditionally approved waters include:

- St. Joe Reef (St. Joseph's Point Reef)
- Waveland Reef
- St. Stanislaus Reef
- Square Handkerchief Reef
- Henderson Point Reef
- Bay St. Louis Reef
- Kittiwake Reef (Long Beach Reef)
- White House Reef
- North and South Rigolets
- Middle Bay

Following a rainfall, riverstage or other pollution event, conditionally approved reefs and affected privately leased areas may be temporarily closed to oystering when poor water-quality conditions exist. Such closures are released to local newspapers, television and radio media. Pertinent information about the opening and closing of reefs is available by calling the **Department of Marine Resources toll-free 24-hour Oyster Information Hotline at 228-374-5167 or 800-385-5902.** The information may be updated daily during oyster season. Information on the current status of any shellfish growing waters in this state may be obtained from the Department of Marine Resources.

SPECIAL PROVISIONS

Both recreational and commercial oyster harvesters must purchase a license from the Department of Marine Resources.

Oysters taken from Mississippi waters must be tagged. These tags are issued by the Department of Marine Resources at officially designated check-in, check-out stations. These stations will be identified in the opening order for oyster season. Both commercial and recreational oyster harvesters must check in at the designated check station before going to reefs and must check out at the same station.

Tags are issued at the time of inspection. Each tag must be completed with the harvester's name, license/identification number, harvest date, harvest area and the shell-stock dealer's name and identification number if the oysters are to be sold. Tags must be affixed to the sacks with the fasteners provided by the DMR. All harvesters are required to pay a shell retention fee to the Department of Marine Resources on the day of harvest. Shell retention fees will be used to further oyster production in the state.

Oysters taken from private leases must be so designated by tags indicating the official lease numbers issued by the Department of Marine Resources.

Oysters taken for personal consumption also must be inspected and a tag will be issued for each sack. Such tags will identify that the contents are not to be sold.

Each boat or vessel used to harvest or transport shellfish is required to have on board a functional, approved marine sanitation device (MSD), portable toilet or other approved sewage disposal receptacle to contain human sewage.

Oysters destined for interstate commerce must originate from a certified Mississippi dealer with a fixed cooler facility.

Any oysters taken from other than Mississippi waters must be accompanied by a bill of lading indicating the point of origin.

Oysters harvested outside of Mississippi waters and transported by water into the state must apply for a permit issued by the Department of Marine Resources and comply with the provisions of the permit.

Between May 1 and Sept. 30, harvest vessels must have an awning or similar covering above shellstock to provide protection from the sun.

SEASONS

The commercial oyster season is regulated by the Commission on Marine Resources and notice thereof will be duly published in local newspapers and released to both the radio and television media.

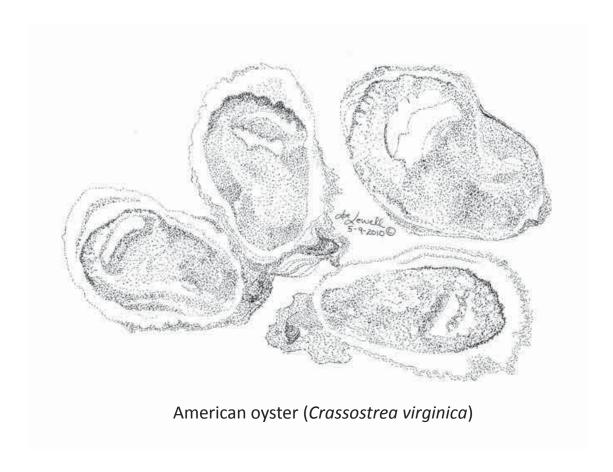
During open season, oysters may be taken only during daylight hours.

LEGAL SIZE LIMITS

Oysters taken in Mississippi waters must be at least 3 inches from hinge to bill. At times, however, the Department of Marine Resources may adjust this limit upon public notice to that effect.

LEGAL CATCH LIMITS

Recreational catch limits, set by Statute 49-15-46 (4), and commercial catch limits, set by Statute 49-15-38, are set annually.




Crabs

METHODS OF TAKING

Traditional methods of taking crabs:

- Traps (pots)
- Handline
- Drop net
- Dip net
- Trawls



SPECIAL PROVISIONS

A recreational crab license is required for crab traps only.

It shall be unlawful to have any sponge crabs (egg-bearing crabs) at any time of year. All sponge crabs shall immediately be returned to the water alive.

It is illegal to remove crabs from traps or pots for which one is not specifically licensed. It is illegal to remove crab traps from the water between the hours of 1/2 hour after sunset to 1/2 hour before sunrise.

All crabs, except for peeler crabs (those that are about to shed) and soft-shell crabs (those that have recently shed), must be 5 inches or larger as measured from the tip of one lateral spine across the back of the shell to the tip of the opposite lateral spine. Peeler crabs, if under 5 inches, must be in a separate container during commercial harvest activities.

All crab trap floats must be visibly marked with corresponding commercial or recreational crab license number. In addition, all crab traps fished from a boat must also be marked with the vessel's registration number. A crab trap float line must be of non-floating or weighted material and easily cut with a knife. All floats must measure 6 inches in diameter. It is illegal to place any crab trap so that the trap, the trap line or float is in any navigable waterway and interferes with normal boat traffic.

All crab traps must be permanently marked for ownership by a corrosion-resistant metal or plastic tag attached to the trap. The tag must be supplied by the fisherman and must be legibly stamped with license holder's full name.

To protect overwintering crabs, it is illegal to fish for crabs by any means between Jan. 1 and March 31 each year in the winter crab sanctuary west of Cat Island (see legal description in CMR Title 22 Part 4). Contact the Mississippi Department of Marine Resources at 228-374-5000 for more information or see map at www.dmr.ms.gov/marine-fisheries/shrimp-a-crab.

COMMERCIAL

Commercial crabbing is prohibited north of the CSX railroad bridge in the 3 coastal counties of Mississippi. Crabs may be taken by trawl, but the trawl must not exceed the maximum allowable dimension specified under "Methods of Taking" for shrimp (see p. 21) and must comply with all other regulations governing the use of a trawl. Crabs incidentally caught in trawls must be immediately returned to the water unless the boat operator holds a valid Mississippi commercial crab license. Licensed shrimp trawlers and licensed oyster fishermen may keep up to three dozen blue crabs for personal consumption. Licensed commercial crab fishermen may register a buoy color code with Marine Patrol.

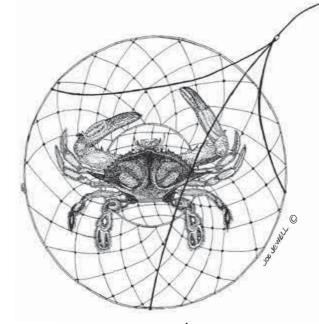
RECREATIONAL

A recreational crab license (\$5) is required to catch crabs in traps for personal use (not for sale).

It shall be unlawful for any person recreationally fishing for crabs for personal use or consumption, by means of crab traps or crab pots, to use in excess of six such traps or pots per household. Traps or pots must be marked with the owner's name, and if traps or pots are being fished from a vessel, the traps or pots must be marked with the vessel's registration number. Recreational crab traps are not allowed north of Interstate 10.

DIAMONDBACK TERRAPINS

Diamondback terrapins, a type of aquatic turtle, occasionally become trapped in crab traps. If you catch one, please call the Grand Bay National Estuarine Research Reserve at 228-475-7047. Your help is greatly appreciated in the study and protection of this species of concern. Free Turtle Excluder Devices (TEDs) for crab traps are available from the Department of Marine Resources Shrimp and Crab Bureau. Call 228-374-5000 for more information.



Menhaden

METHOD OF TAKING

Menhaden are traditionally taken using purse seines. Boats and nets for taking menhaden are commercially licensed separately.

SEASONS

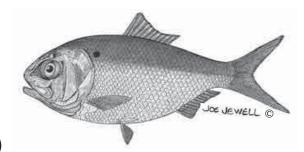
Menhaden season opens on the 3rd Monday of April and closes on Nov. 1 each year.

SPECIAL PROVISIONS

Purse seines for taking menhaden may not be used in any bay, river or bayou, nor within one mile of the shorelines of Hancock or Harrison counties.

Purse seines may not be used to catch in excess of 5 percent by weight, in any single set of the net, any of the following species:

- Bluefish
- Cobia (ling or lemonfish)
- Dolphin
- Jack crevalle
- King mackerel
- Spotted seatrout (speckled trout)



It also is illegal for any vessel carrying a purse seine to have on board in excess of 10 percent by weight of the total catch any of the aforementioned species.

It is further illegal for any vessel carrying a purse seine to have on board any quantity of red drum.

Data Reporting Requirements


Statistical agents of the Department of Marine Resources' Office of Marine Fisheries are authorized and empowered to obtain information on all fish and shellfish landed in Mississippi. This information may be collected from the fishermen in the form of interviews and/or questionnaires and may also be obtained from the purchase slips or landing records of each seafood dealer, processor or landing firm. All such statistical information obtained by the Department of Marine Resources will remain confidential and will not be released except in aggregate form.

Cooperation with statistical agents is appreciated. For more information on the statistical program and associated data reporting requirements, contact the Mississippi Department of Marine Resources' Office of Marine Fisheries.

Protected Species

Certain marine species are protected by federal law and include but are not restricted to the following species:

- All marine mammals
- West Indian manatee
- Kemp's Ridley, hawksbill, leatherback, loggerhead and green sea turtles
- Atlantic sturgeon
- Marine birds
- Smalltooth and largetooth sawfish



Should any of these species be inadvertently taken in nets, on fishing hooks or otherwise, they must be immediately released unharmed.

Sea turtles inadvertently caught in trawls may appear to be dead, but the Endangered Species Act of 1973 requires that fishermen attempt resuscitation of such sea turtles. Regulations specify using either of the following methods:

- 1. Place the sea turtle on its breastplate and elevate its hindquarters several inches; OR
- 2. Place the turtle on its back and pump its breastplate with either hand or foot.

The regulations further specify that the turtles be released over the stern of the vessel (with engines in neutral).

Information on sea turtle observations is greatly needed in Mississippi waters. Please take note of any distinguishing characteristics and the location of the sighting.

If either a sea turtle or marine mammal is found stranded (dead or alive), immediately notify the following offices:

- NOAA Fisheries Service, 228-762-4591 or 978-281-9351
- Institute for Marine Mammal Studies, 888-SOS-DOLPHIN (888-767-3657)
- Department of Marine Resources, 228-374-5000

Please note that criminal violations (intentionally shooting, killing or harming endangered or threatened animals) of the Endangered Species Act carry a maximum fine of \$20,000 and a jail sentence of up to one year. Should this action be observed, call NOAA Fisheries Service or DMR Marine Patrol.

Marine Litter

The Marine Litter Act of 1989 prohibits the dumping of wastes, garbage and other debris from vessels and empowers the marine enforcement officers to uphold and enforce the provisions as set forth in the act. U.S. Coast Guard officers are further authorized to make arrests under federal law.


MARINE LITTER REGULATION

- "Vessel" means any boat, barge or other vehicle operating in the marine environment from the largest supertanker to the smallest recreational craft.
- "Person" means any human individual discharging garbage from land, vessel, plane or fixed or floating platforms.
- "Garbage" means all food wastes, but does not include fresh fish or their parts.

It shall be unlawful for any person or vessel to discharge any type of plastics, including synthetic ropes, fishing nets, garbage bags and other garbage, including paper products, glass, metal, dunnage, lining and packing materials, into the marine waters of this state.

All marinas and access areas used by vessels shall be required to have proper disposal facilities on site.

All vessels shall have on board a clearly marked <u>closed container</u> for the proper disposal of waste, trash and other garbage. Signage shall be posted on board notifying passengers and crew that it is unlawful to dispose of waste, trash and other garbage into the marine waters of the State of Mississippi.



This Marine Litter Sticker may be obtained free of charge at the Mississippi Department of Marine Resources. This sticker is required to be visibly displayed in all vessels (including personal watercraft) within the marine waters of the State of Mississippi.

"Closed Container" means any sealed and properly labeled receptacle. The size and volume of the container shall be determined by the length and purpose of the cruise/voyage, the number of passengers and crew on board and the amount of trash or garbage to be generated. Closed containers shall include, but not be limited to, buckets or cans with lids, or watertight garbage bags with appropriate ties. Closed containers shall be clearly and permanently marked **TRASH** with weather-resistant materials.

EXCEPTIONS

The regulations contained herein shall not apply during the following emergencies:

- Discharges of garbage from a ship for the purpose of securing the safety of a ship and those on board or saving life at sea.
- The escape of garbage resulting from damage to a ship or its equipment, if all reasonable precautions have been taken before and after the occurrence of the damage to prevent or minimize the escape.
- The accidental loss of synthetic fishing nets or the loss of synthetic material during repair of nets, provided all reasonable precautions have been taken to prevent such losses.
- Refuse or other flotsam found in nets during trawling activities may legally be returned to the sea without violating these regulations. Regulations prohibit the intentional discharge of fishing nets at sea.

Note that it is illegal to throw trash or allow it to enter into the marine waters of this state from piers, docks, bridges or land.

PENALTIES

Any person or vessel convicted of violating any provision of these regulations shall be guilty of a misdemeanor and upon conviction shall be punished by a fine not to exceed \$500. Each day of a continuing violation constitutes a separate violation. Violations of more than 1 section or subsection of these regulations or parts thereof shall be considered separate offenses and punished as such.

Any person or vessel convicted of a 2nd or subsequent violation of any provisions of these regulations shall be guilty of a misdemeanor and upon conviction shall be punished by a fine not to exceed \$10,000.

Any person violating federal marine litter laws may receive fines up to \$50,000. A provision of the federal law may award a portion of criminal penalties or civil fines assessed against a violation to the person who gives information that leads to a conviction or assessment of a penalty.

MISSISSIPPI COASTAL CLEANUP

Annually, the DMR sponsors the Mississippi Coastal Cleanup, held the 3rd Saturday of October as part of the International Coastal Cleanup, during which coastal states and countries around the world dedicate the day to ridding the coastline of marine debris. Mississippi has one of the most successful cleanups in the world. Along with the event, the DMR promotes marine debris awareness and education on prevention throughout the year. Contact the DMR or visit www.mscoastalcleanup.org to find out how you can participate in the next Coastal Cleanup, the largest event to help stop marine debris.

MISSISSIPPI MONOFILAMENT RECYCLING PROGRAM

The Mississippi Department of Marine Resources and partners launched the state's Monofilament Recycling Program in 2008 in an effort to reduce the

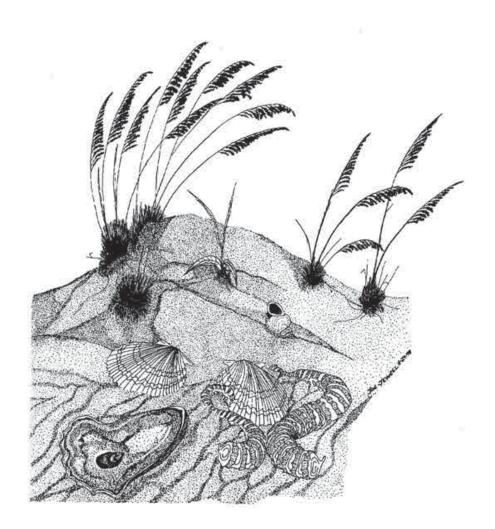
amount of fishing line in the environment. Monofilament is a strand of strong, flexible plastic used for fishing. The majority is non-degradable in water and lasts about 600 years in the environment.

Fishing line recycling tubes and bins can be found at about 30 piers and harbors across the Mississippi Gulf Coast. Carefully disposing of monofilament in these tubes and bins can help prevent fish and wildlife entanglements and death, and the destruction

of boat propellers and intake valves.

BAVE YOUR LINE BE

For more information on the Mississippi Monofilament Recycling Program or for a list of tube and bin locations, go to **www.dmr.ms.gov** and click on Marine Fisheries.



Invasive Species

Non-native invasive species can harm Mississippi's natural environments by outcompeting native animals and plants for food and space. Aquatic plants can degrade water quality, reducing oxygen available to native aquatic species.

The impact to fishing and hunting can be substantial. Fish populations can be reduced by competition from non-native species and reduced water quality. Invasive aquatic plants can cover the water surface, making fishing impossible. Reduced water quality may degrade habitat for other animals as well. Non-native aquatic plants can clog motor intakes, degrade swimming areas and can even reduce property values in areas where non-native aquatic plants have taken over.

YOU CAN HELP prevent the spread of non-native invasive plants and animals by:

- Removing any aquatic plants from boat propellers, intakes, trailers and gear before leaving a launch area.
- Never releasing plants, fish or animals into a body of water unless they came out of that body of water.
- Eliminating water from equipment before transporting.
- Blowing out jet-ski intakes and washing boats and equipment land side before traveling into a new waterway.

For more information on invasive aquatic species visit:

www.ProtectYourWaters.net

To report invasive species call the Mississippi Department of Marine Resources at 228-374-5000.



General Penalties

It is a misdemeanor to violate the Seafood Laws and the rules and regulations of the Commission on Marine Resources.

Any person, firm or corporation convicted of violating any regulation adopted by the Commission on Marine Resources shall be fined no less than \$100 and no more than \$500 for the 1st offense, unless the 1st offense is committed during a closed season, in which case the fine shall be no less than \$500 and no more than \$1,000.

For a 2nd offense within a period of 3 years, the fine will be no less than \$500 and no more than \$1,000.

For any 3rd or subsequent offense within a period of 3 years, penalties shall include no less than \$2,000 and no more than \$4,000, or imprisonment in the county jail for a period not exceeding 30 days. Upon conviction of a 3rd or subsequent offense, the court will revoke the right of the person or boat in violation from taking any seafood from state waters for 1 year.

In addition to any other penalties, the Commission on Marine Resources may suspend the license of any person convicted of a violation and any vessel used in the violation for a period not to exceed 5 days for the 1st offense, and a period not to exceed 30 days for the 2nd offense.

Upon conviction of five seafood violations within a period of five years, the Commission on Marine Resources may revoke the license of the convicted party and the vessel used in the offenses, and may prohibit indefinitely the issuance of a license to that person or vessel.

The Commission on Marine Resources is also authorized to impose administrative penalties of not more than \$10,000 for each violation of the rules and regulations of the Commission.

License Sales


24-Hour License Sales: Call 1-800-5GO-HUNT (1-800-546-4868) or purchase online at www.ms.gov/gf/hunting.

All licenses may be purchased at the Mississippi Department of Marine Resources, Monday - Friday, 8 a.m. - 5 p.m.

Recreational saltwater fishing licenses may be purchased at most Wal-Mart, Kmart, sporting goods stores, bait shops and fishing camps.

For more information contact the Mississippi Department of Marine Resources at 228-374-5000.

Coastal Resources...



Yours to Treasure. Yours to Protect.



Your purchase of a fishing license supports research and restoration that enhances fishing opportunities in coastal Mississippi.

Visit: wsfr75.com



Mississippi Department of Marine Resources 1141 Bayview Ave., Biloxi, MS 39530 228-374-5000 dmr.ms.gov

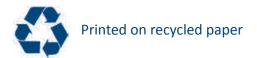



ILLUSTRATIONS by Joe Jewell ©, Mississippi Department of Marine Resources.

Each year, the cover of "Guide to Mississippi Saltwater Fishing: Rules and Regulations" highlights a different Fisheries bureau within MDMR.

The 2012-2013 cover represents the Shellfish Bureau.

This public document is *not for sale*, and all rights to the publication are reserved to the MDMR. Copies may be made for educational purposes only.





2012-2013 SUMMARY OF FISHING AND HUNTING REGULATIONS

Valid September 1, 2012 through August 31, 2013

IMPORTANT NOTICE: The information in this guide is a **SUMMARY** of regulations and statutes governing hunting and fishing. For more detailed information on game and regulations, please contact a TPWD Law Enforcement office (see pg. 22) or call (800) 792-1112 (8 a.m. - 5 p.m., Monday through Friday). Please note that information contained in this summary is subject to change by the Texas Parks and Wildlife Commission, the Texas Legislature, and/or the federal government. The official regulations, current to the day, can be accessed at www.sos.state.tx.us under Title 31 of the Texas Administrative Code. The Texas Parks and Wildlife Code can be accessed at: www.statutes.legis.state.tx.us

CONTENTS

Where to Get Information and Licenses	22
GENERAL HUNTING AND FISHING REQUIREMENTS/RESTRICTIONS	
Criminal Penalties and Civil Value Recovery General Law	23
General Information About Licenses, Stamp Endorsements and Tags	24
Hunting and Fishing Combination License Packages	25
Lifetime Licenses Fishing Licenses and Packages	26
Fishing Stamp Endorsements and Tags License Requirements for Border Waters	28
Hunting Licenses and Permits	29
Hunting Stamp Endorsements	30
Hunter Education	30
Transfer of Wildlife Resources Importation of Wildlife Resources	3
SUMMARY OF 2012–2013 RECREATIONAL FISHING REGULATIONS	
General Fishing Rules for Fresh and Salt Waters	32
Reservoir Boundaries	
Freshwater/Saltwater Boundary	
Definitions	
Legal Freshwater and Saltwater Devices and Restrictions for Fish	
Freshwater Fishing Harvest Regulations	
Statewide Bag and Length Limits Exceptions to Statewide Freshwater Harvest Regulations	
How to Attach Red Drum Fish Tag How to Measure Fish and Crabs Tips for Releasing Fish	
Identification of Yellow, White, Striped, and Hybrid Striped Bass	46
Identification of Smallmouth, Guadalupe & Spotted, and Largemouth Bass	47
Saltwater Fishing - General Information Bag and Length Limits for Saltwater Fish	48
Saltwater Freeze Events Shrimp Regulations	
Crab and Ghost Shrimp Regulations	
, ,	
Oyster Regulations	
Other Aquatic Life (Fresh and Salt Waters)	
Fish Consumption Bans and Advisories	
Boater Education	56
Boating Regulations and Safe Boating Tips Invasive Species Operation Game Thief	57
SUMMARY OF 2012–2013 HUNTING REGULATIONS	
Definitions	
Means and Methods	59
Tagging Deer or Turkey	63
Proof of Sex	65
After Killing a Deer Processing Deer, Turkey, or Antelope in Camp Cold Storage or	
Processing Facilities	66
Taxidermist	67
Game Animals:	68
Pronghorn Antelope; Desert Bighorn Sheep; Deer; White-tailed Deer Youth-Only;	
Javelina; Squirrel Youth-Only, Alligator	
Game Birds:	7
Migratory Game Birds; Pheasant; Quail; Turkey; Turkey Youth-Only	
Migratory Game Birds (Early Season)	72
Nongame and Other Species [including frogs and turtles]	
Restricted Areas in Counties	
County Listings	80
Alligator Hide Tag Report Form	
	102
Wildlife Resource Document	104

Hunting and fishing regulations, as well as state-mandated hunter education and safety information, are also available online in Spanish. Visit www.tpwd.state.tx.us/espanol, or with specific questions call (800) 792-1112.

En español, el sumario del reglamento para cacería y pesca, así como la información sobre el requisito de certificación de educación y seguridad en la caza, se encuentran disponibles en línea visitando: www.tpwd.state.tx.us/espanol o con preguntas específicas llamando a (800) 792-1112.

WHERE TO GET INFORMATION AND LICENSES

Recreational hunting and fishing licenses and stamp endorsements are available at approximately 1,700 locations throughout the state in addition to the offices listed below. These locations include sporting goods stores, gun shops, department stores, discount stores, bait and tackle shops, grocery stores, and many other types of stores. Some commercial hunting and fishing licenses are available ONLY at the Austin headquarters and offices listed below. For added convenience, recreational licenses may be purchased by phone or through the Internet with approved Visa, Discover, or MasterCard. A \$5 administrative fee will be charged for those sales. Call (800) TX LIC 4 U (1-800-895-4248) between 8 a.m. - 5 p.m. Monday through Friday (closed Saturday, Sunday and most holidays), or log on to www.tpwd.state.tx.us/licenses/online_sales. Many licenses may be purchased for immediate use except where tagging is required, i.e., deer and turkey.

TEXAS PARKS AND WILDLIFE DEPARTMENT HEADQUARTERS: 4200 Smith School Road, Austin 78744

TOLL-FREE INFORMATION: (Mon.-Fri., 8 a.m.-5 p.m.) (800) 792-1112 or (512) 389-4800

TEXAS PARKS AND WILDLIFE DEPARTMENT WEBSITE: www.tpwd.state.tx.us

TPWD REGIONAL AND FIELD LAW ENFORCEMENT OFFICES:

Abilene, 281 North Willis (79603) (325) 673-3333 **Amarillo,** 203 SW 8th Ave., Suite 200 (79101) (806) 379-8900

Beaumont, 5550-K Eastex Frwy (77708) (409) 892-8666

Brownsville, 5460 Paredes Line Road, Suite 201 (78526) (956) 546-1952

Brownwood, 301 Main, Suite D (76801) (325) 646-0440

College Station, 12815 FM 2154 (Wellborn Road), Suite 160 (77845) (979) 696-4148

Corpus Christi, 5541 Bear Lane, Suite 232 (78405) (361) 289-5566

El Paso, 401 East Franklin, Suite 520 (79901)

(915) 834-7050 Fort Worth, 5400 Airport Frwy, Suite E (76117)

(817) 831-3128 **Garland, 346** Oaks Trail, Suite 100 (75043)

(972) 226-9966

Houston (north), 350 North Sam Houston Pkwy E., Suite 100 (77060) (281) 931-6471

Houston (south), 10101 Southwest Frwy, #206 (77074) (713) 779-8977

Kerrville, 309 Sidney Baker South (78028) (830) 257-7611

LaMarque, 14037 Delany Road (77568) (409) 933-1947

Laredo, 5119 Bob Bullock Loop (78041) (956) 718-1087

Lubbock, 1702 Landmark Lane, Suite 1 (79415) (806) 761-4930

Lufkin, Old Texas Plaza, 4100 S. Medford Drive, Suite 204B (75901) (936) 632-1311

Midland, 4500 West Illinois, Suite 307 (79703) (432) 520-4649

Mt. Pleasant, 212 South Johnson (75455) (903) 572-7966

Rockport, 715 South Hwy. 35 (78382) (361) 790-0312 **Rusk,** 580 West Sixth Street (75785) (903) 683-2511 San Angelo, 3407 South Chadbourne (76903)

(325) 651-4844

San Antonio, 858 West Rhapsody (78216) (210) 348-7375

Temple, 3615 South General Bruce Drive (76504) (254) 778-8913

Tyler, 3330 South Southwest Loop 323 (75701) (903) 534-0388

Victoria, 2805 N. Navarro, Suite 600A (77901) (361) 575-6306

Waco, 1601 East Crest Drive (76705) (254) 867-7951

Wichita Falls, 100 Fremar Valley (76301) (940) 723-7327

STOP POACHING! FOR 24-HOUR REPORTING OF VIOLATIONS, CALL

(800) 792-GAME, Austin (512) 389-4848, Houston (281) 842-8100 (see pg. 57)

TPWD receives federal assistance from the U.S. Fish and Wildlife Service and other federal agencies. TPWD is therefore subject to Title VI of the Civil Rights Act of 1964. Section 504 of the Rehabilitation Act of 1973. Title II of the Americans with Disabilities Act of 1990, the Age Discrimination Act of 1975, Title IX of the Education Amendments of 1972, in addition to state anti-discrimination laws. TPWD will comply with state and federal laws prohibiting discrimination based on race, color, national origin, age, sex or disability. If you believe that you have been discriminated against in any TPWD program, activity or event, you may contact the U.S. Fish and Wildlife Service, Division of Federal Assistance, 4401 N. Fairfax Drive, Mail Stop: MBSP-4020, Arlington, VA 22203, Attention: Civil Rights Coordinator for Public Access.

GENERAL HUNTING AND FISHING REQUIREMENTS/RESTRICTIONS

CRIMINAL PENALTIES AND CIVIL VALUE RECOVERY

IF YOU VIOLATE FISH AND WILDLIFE LAWS, IN ADDITION TO CIVIL RESTITUTION YOU MAY:

- be fined (Class C \$25–\$500; Class B \$200–\$2,000; Class A \$500–\$4,000;
 State Jail Felony, \$1,500–\$10,000);
- be jailed (Class B and higher offenses);
- face automatic suspension or revocation of licenses for up to five years;
- forfeit hunting gear, including firearms, used to commit a violation.

CIVIL RESTITUTION: In addition to the criminal penalty for hunting and fishing violations, the department will seek the civil recovery value for the loss or damage to wildlife resources. **The civil restitution cost is payable_to Texas Parks and Wildlife Department and is in addition to the fine assessed by the court.** Failure to pay the civil recovery value will result in the department's refusal to issue a license, tag, or permit. An individual who hunts or fishes after the refusal commits a Class A misdemeanor which is punishable by a fine not less than \$500 or more than \$4,000; punishment in jail not to exceed one year; or both fine and confinement.

LICENSE REINSTATEMENT: A person who seeks reinstatement of license privileges following license revocation or denial must apply for license privilege reinstatement and pay a \$100 application fee. For questions concerning civil restitution call (512) 389-4630.

IMPORTANT NOTE: Texas is now a member of the Interstate Wildlife Violator Compact (IWVC). The IWVC is a multi-state compact that allows member states to share information about wildlife violators and to deny licensure to persons who have failed to comply with conservation law in member states. For example, if a person has had their hunting, fishing or trapping privileges suspended in one member state, the suspension may be recognized by any member state. For more information call (512) 389-4381.

GENERAL LAW

The following information addresses some of the more commonly asked questions about hunting and fishing requirements and restrictions. For additional information not included in this guide, contact your local game warden or phone the Texas Parks and Wildlife Department (TPWD) toll free at (800) 792-1112.

- **NEW LAW:** Beginning Sept. 1, 2012, it is lawful to use a silencer to hunt any bird or animal. All federal, state, and local laws governing silencers continue to apply.
- **INSPECTION AUTHORITY:** A game warden who observes a person engaged in an activity governed by the Texas Parks and Wildlife Code or reasonably believes that a person is or has been engaged in such an activity may inspect:
 - (1) any license, permit, tag, or other document issued by the department and required by the Texas Parks and Wildlife Code of a person hunting or catching wildlife resources;
 - (2) any device that may be used to hunt or catch a wildlife resource;
 - (3) any wildlife resource in the person's possession; and
 - (4) the contents of any container or receptacle that is commonly used to store or conceal a wildlife resource.
- PERSONAL IDENTIFICATION: while hunting, fishing or trapping, persons 17 years of age or older must carry on their person a
 driver's license or personal identification certificate issued by the Texas Department of Public Safety. Non-residents must carry
 similar documents issued by the agency in their state or country of residence that is authorized to issue driver's
 licenses or personal identification certificates.
- POSSESSION LIMIT: For all wildlife resources taken for personal consumption and for which there is a possession
 limit, the possession limit shall not apply after the wildlife resource has reached the possessor's permanent residence
 and is finally processed.
 - Special regulations and documents are required for the transfer and importation of wildlife resources (see Transfer of Wildlife Resources, pg. 31).
- WASTE OF GAME: It is an offense (Class C misdemeanor) if a person while hunting kills or wounds a game bird or game animal and intentionally or knowingly fails to make a reasonable effort to retrieve the animal or bird and include it in the person's daily or seasonal bag limit. It is an offense if a person intentionally takes or possesses a game bird, game animal, or a fish and intentionally, knowingly, or recklessly, or with criminal negligence, fails to keep the edible portions of the bird, animal, or fish in an edible condition. It is a Class A misdemeanor to fail to retrieve or to keep in an edible condition a whitetail or mule deer, pronghorn antelope, or desert bighorn sheep hunted without landowner consent; from a vehicle, boat, or aircraft; on a public road; at night; or with the aid of a light.
- **RETRIEVAL OF GAME:** No person may pursue a wounded wildlife resource across a property line without the consent of landowner of the property where the wildlife resource has fled. Under the trespass provisions of the Penal Code, a person on a property without the permission of the landowner is subject to arrest.
- HARASSMENT OF HUNTERS, TRAPPERS, OR ANGLERS (Sportsmen's Rights Act TPWD Code, §62.0125) is punishable by a fine of \$200 to \$2,000 and/or 180 days in jail.

• IT IS UNLAWFUL TO:

- take, attempt to take, or possess wildlife resources within a protected length limit, in greater numbers, by other means, or at any time or place, other than as indicated within this guide.
- store, transport, or abandon an unsecured loaded firearm in a place where children can obtain unsupervised access to the firearm. A person under age 17 who has lawful access to a firearm may hunt with the firearm if the youth has successfully completed the hunter education course, or is accompanied by a licensed hunter age 17 or older who has complied with the hunter education requirement, if applicable.
- drive a motor vehicle in the bed of a navigable freshwater stream, unless approved by a local river access plan established by a city, county, or river authority. This law does not apply to the Canadian River and Prairie Dog Town Fork of the Red River. There are other exemptions as well. The full text of this law may be found in Texas Parks and Wildlife Code, Chapter 90.
- fish on privately owned waters, fish in public water from private land, or hunt on privately owned lands without the permission of the owner or the owner's agent. Under the Texas Penal Code (§30.05) it is an offense for any person to enter property that is **fenced**, **posted with a sign(s)**, **or marked (purple paint)** without the **express permission** of the owner. Posts or trees bearing **purple paint** marking of not less than eight inches in length and not less than one inch in width at not less than three or more than five feet from the ground constitute notice that the property is **posted**. A person who hunts without owner consent and kills a desert bighorn sheep, pronghorn antelope, white-tailed deer, or mule deer commits an offense that is a Parks and Wildlife Code state jail felony. Upon conviction, your hunting and fishing license is automatically revoked. You are not required to have a fishing license to fish in private waters in Texas; but, if you are on private property while fishing in public water, a fishing license is required.
- discharge a firearm on or across a public road.
- Sale of Inedible Wildlife Parts: The following inedible wildlife parts may be purchased or sold provided the part was lawfully taken or possessed:
 - Hair, hide, antlers, bones, horns, skull, hooves, or sinew from the following game animals: mule deer, white-tailed deer, pronghorn antelope, desert bighorn sheep, gray or cat squirrels, fox squirrels or red squirrels, and collared peccary or javelina.
 - Feathers from ducks, geese, and brant may be used, purchased, or sold for making fishing flies, pillows, mattresses, and similar commercial uses.
 - Feathers from migratory birds may not be purchased or sold for hats or ornamental purposes nor may a person purchase or sell mounted migratory game bird specimens taken by hunting.
 - Feathers, bones, or feet of game birds other than migratory game birds (turkey, grouse, pheasant, partridge, quail, and chachalaca).
- Hunter Orange: No hunter orange is required while hunting on private property, but it is recommended.
- There is no open season for any wild animal, wild bird, or exotic animal on public roads or the right-of-way of public roads. EXCEPTION: See Reptile and Amphibian Stamp, pg. 30.
- It is unlawful to possess a deer or any part of a deer that has been hit by a motor vehicle.

GENERAL INFORMATION ABOUT LICENSES, STAMP ENDORSEMENTS AND TAGS

See sections on Fishing (pg. 26) and Hunting (pg. 29) for specific licensing information. License fees ARE NOT refundable.

All of the licenses, license packages, stamp endorsements, and tags listed in this guide, unless otherwise noted, may be purchased at approximately 1,700 locations statewide where licenses are sold.

Many licenses may be purchased by phone or through the Internet with approved Visa, Discover, or MasterCard. Call (800) TX LIC 4 U (1-800-895-4248) between 8 a.m. - 5 p.m. Monday through Friday (closed Saturday, Sunday and most holidays), or log on to: www.tpwd.state.tx.us/licenses/online_sales

Generally, fishing and hunting licenses and stamp endorsements are valid from the date of sale through Aug. 31, 2013. Temporary hunting and fishing licenses and packages, Year-from-Purchase fishing licenses and Lake Texoma fishing licenses have different expiration dates.

A number of "endorsements," sometimes called "stamps" are available for purchase with fishing packages (pg. 26) and hunting licenses (pg. 29) at the time a license is purchased. All fishing and all combination packages include one or more stamp endorsements. Additional stamp endorsements are available for purchase anytime during the effective date of the license/package. Actual stamps with pictures on them are no longer issued with hunting and fishing licenses; however, a book of commemorative stamps (item Type 555), which are not valid for hunting or fishing use, is available for purchase for \$21.65. The book, which contains all six Texas picture stamps (three hunting, two fishing, one non-game), may be purchased online at www.tpwd.state.tx.us/licenses/online_sales, by phone at 1-800-895-4248 (\$5 administrative fee charged for all online and phone sales), at any TPWD law enforcement office, or Austin headquarters. Stamp books purchased online, by phone, at a TPWD law enforcement office will be mailed to the purchaser. Individual stamps are not sold by TPWD.

Lost/Destroyed License, Package or Stamp Endorsement: Any type of license or stamp endorsement that has been lost or destroyed may be replaced at any license sales location by signing an Application for Replacement License affidavit. Fees vary from \$3-\$10 for replacement of recreational licenses or stamp endorsements.

A **RESIDENT** is a person who has lived continuously in Texas for more than six months immediately before applying for a license. Members of the U.S. Armed Forces (and their dependents) on active duty anywhere are entitled to purchase a resident license. The term "active duty" means full-time duty in active military service, including the National Guard and Reserves of the United States. Such term includes full-time training duty and attendance while in the active military service at a school designated as a service school by law or by the Secretary of the military department concerned. Non-residents under 17 years of age are designated as residents for hunting license purposes (not valid for Lifetime Licenses).

Residency is proven by any three of the following (all documents must reflect the applicant's name and a physical address in Texas). Except for a valid driver's license or a state issued identification card, documentation is not required at time of purchases or while hunting or fishing:

- a current Texas homestead property tax statement
- · the most recent six months of utility bills
- the most recent six months of paycheck receipts
- the person's most recent tax return from the Internal Revenue Service
- a statement from a parole board or probation officer stating that the person has continuously resided in Texas for the six months immediately preceding the application for a license or permit
- a valid Texas driver's license*
- a current Texas voter registration certificate*
- a current vehicle registration*
 - *must have been issued at least six months prior to license or permit application

A NON-RESIDENT is any person who does not meet the requirements listed for qualification as a Texas resident.

It is unlawful to:

- hunt or fish without a valid license, or a permit and stamp endorsement on your person and available for inspection by a game warden, unless exempt by age, program or a reciprocal agreement with
- use another person's license or tag to hunt or fish.
- let someone else hunt or fish with your license or tags.

It is unlawful to purchase or obtain more than one of the following licenses:

- Resident Hunting
- Youth Hunting
- Senior Hunting
- Free Resident Disabled Veteran "Super Combo"
 General Non-Resident Hunting
- Resident "Super Combo" Package
- Senior Resident "Super Combo" Package
- Texas Resident Active Duty Military "Super Combo" Package
- Resident Combination Hunting and Fishing Package
- Senior Resident Combination Hunting and Fishing Package
- Non-Resident Spring Turkey Hunting

Social Security Numbers Required by Law: The collection of the Social Security Number is mandated by the Federal Government and is required regardless of age. TPWD has no option but to comply with Federal Law and collect the numbers from the purchasers of licenses. TPWD cannot force you to provide your social security number; however, under Federal Statute, we cannot sell you a license. Your social security number is required to be collected for the purpose of child support collection enforcement under Federal Statute 42 U.S.C.A. 666 and Texas Family Code, Section 231.302. If you are buying a license for another person, the law requires that the purchaser provide the social security number of the person who will be holding the license.

HUNTING AND FISHING COMBINATION LICENSE PACKAGES

For Texas residents only:

The "Super Combo" includes a Resident Hunting License, a Resident Fishing License and five state stamp endorsements (archery, freshwater fishing, saltwater fishing with a red drum tag, upland game bird, and migratory game bird) at a discount price. For residents who hunt and fish fresh water and/or salt water, the "Super Combo" package can save purchasers up to \$18. Resident "Super Combo" License Package (Type 111): \$68; Senior Resident "Super Combo" License Package (Type 117): \$32 (for age 65 and over).

The "Combo" packages include a Resident Hunting License, a Resident Fishing License and either the saltwater stamp endorsement (with a red drum tag), freshwater stamp endorsement, or both, depending on the specific package purchased. Resident Combination Hunting and Freshwater Fishing: \$50; Resident Combination Hunting and Saltwater Fishing: \$55; Resident Combination Hunting and All-Water Fishing: \$60; Senior Resident Combination Hunting and Freshwater Fishing: \$16 (for age 65 and over); Senior Resident Combination Hunting and Saltwater Fishing: \$21; Senior Resident Combination Hunting and All-Water Fishing: \$26.

Residents who purchase "Combo" packages specific to either salt or freshwater fishing may upgrade to the All-Water package through the purchase of the appropriate stamp endorsement (i.e., the stamp endorsement not included in the initial license package purchased).

Resident Disabled Veteran "Super Combo" Hunting and All-Water Fishing Package (Type 502): FREE

Available to a resident qualifying as a disabled veteran. Disabled veteran means a veteran with a service-connected disability, as defined by the Veterans Administration, consisting of the loss of the use of a foot or leg, or a disability rating of 60% or more, and who is receiving compensation from the U.S. for the disability. Official proof of disability (issued by the V.A.) must be shown when applying for this license and must state the rate of disability. Includes all five state stamp endorsements (archery, freshwater fishing, migratory game bird, saltwater fishing with a red drum tag, and upland game bird). The Federal Waterfowl Stamp is not included.

Texas Resident Active Duty Military "Super Combo" Hunting and All-Water Fishing Package

(Type 510): **FREE**

Available to any Texas resident on active duty in the U.S. Army, Navy, Marines, Air Force, Coast Guard, Reserves, or National or State Guard. Includes all five state stamp endorsements (archery, freshwater fishing, migratory game bird, saltwater fishing with a red drum tag, and upland game bird). The Federal Waterfowl Stamp is not included. **Proof of residency for this license is: military service record(s) indicating that the person's home of record is in Texas or that the person's duty station for the six months immediately prior to the time of application is in Texas.**

LIFETIME LICENSES

Lifetime Resident Combination Hunting and Fishing: \$1,800; Lifetime Resident Hunting: \$1,000; Lifetime Resident Fishing: \$1,000. Note: A lifetime resident hunting or fishing license can be upgraded to a lifetime resident combination hunting and fishing license for \$800.

Residents may buy hunting and fishing licenses valid for the lifetime of the license holder. The lifetime license exempts the holder from all state stamp endorsement requirements other than the Reptile and Amphibian Stamp Endorsement. The lifetime license **does not** exempt the holder from the Federal Duck Stamp requirement. **Not valid for commercial fur trapping.** Lifetime tags may be obtained at retailers each year at no fee. Applications for lifetime licenses may be obtained from TPWD offices, online at www.tpwd. state.tx.us/ or by calling **(800) 792-1112** (option 9, ext. 4820). **Lifetime licenses are available for purchase from TPWD Austin headquarters and Law Enforcement offices.**

FISHING LICENSES AND PACKAGES

A valid fishing license with a freshwater or saltwater stamp endorsement is required to take fish, mussels, clams, crayfish, or other aquatic life in the public waters of Texas. A hunting license is required to take turtles and frogs.

The first Saturday in June of each year is the annual Free Fishing Day and no person is required to have a fishing license or stamp endorsements while fishing on that day.

A fishing license and stamp endorsement are not required if fishing from the bank in a state park or in waters completely enclosed by a state park. All other fishing regulations, such as length and bag limits, remain in effect.

Recreational anglers must have a Texas fishing license and saltwater endorsement to bring any fish taken in federal waters ashore in Texas or possess fish on a vessel in the tidal waters of Texas (see also Texas State Waters - Federal Water on pg. 48).

Resident Fishing Licenses:

Required of any resident (see RESIDENT, pg. 25) who fishes in the **public waters** of Texas.

You do not need a license/package if you:

- are under 17 years of age.
- were born **BEFORE** Jan. 1, 1931.
- are a mentally disabled person who is engaging in recreational fishing as part of medically approved therapy, and who is fishing under the immediate supervision of personnel approved or employed by a hospital, residence, or school for mentally disabled persons. The mentally disabled person must carry an authorization identifying the entity supplying the service. This authorization may be in the form of an I.D. card that contains the name of the sponsoring entity.
- are a mentally disabled person and you are recreational fishing under the direct supervision of a
 licensed angler who is a family member or who is a licensed angler that has permission from the
 family to take the mentally disabled person fishing. While fishing, the mentally disabled person needs
 a note from a doctor stating the person has been diagnosed as mentally disabled.

A resident fishing license is included in all Super Combination and Combination packages (including Texas Resident Active Duty Military), the Lifetime Resident Combination and Lifetime Resident Fishing licenses, and the various resident fishing packages offered by the department. A resident who holds one of these licenses/packages is not required to purchase a separate resident fishing license.

Non-Resident Fishing Licenses:

Required of all non-residents who fish in the public waters of Texas. Licenses/Packages are not required if you are a:

- non-resident under 17 years of age;
- Louisiana resident 65 years of age or older who possesses a valid Louisiana Recreational Fishing License (includes Senior Fish/Hunt License); or
- Oklahoma resident 65 years of age or older.

A variety of **fishing packages** are offered from which the public may select based on the type of fishing (freshwater, saltwater, or both) and duration of license desired.

License Year Fishing Packages include a **resident, senior resident, special resident, or non-resident** fishing license valid from the date of sale to Aug. 31, 2013 and either a freshwater stamp endorsement, a saltwater stamp endorsement with a red drum tag, or both stamp endorsements valid for the same time period.

Senior Resident Fishing Packages are available to any Texas resident who is at least 65 years of age and was born on or after Jan. 1, 1931. The packages include a senior resident fishing license, and either a freshwater stamp endorsement, a saltwater endorsement with a red drum tag, or both depending on the package selected.

Special Resident All-Water Fishing License is available to any Texas resident who is legally blind. Stamp endorsements are not required for this license. One red drum tag shall be available at no additional charge.

One-Day All-Water Fishing License includes a **resident** or **non-resident** fishing license valid for the selected day or days purchased. Stamp endorsements are not required for this license. Consecutive days may be bought at the time of purchase. One red drum tag (Item 598) shall be available at no additional charge with the purchase of the first one-day license only.

Year-from-Purchase All-Water Fishing Package (available only to Texas residents) includes a resident fishing license, a freshwater stamp endorsement and a saltwater stamp endorsement with a red drum tag, all valid from the date of purchase through the end of the purchase month of the next license year.

2012-2013 FISHING LICENSES AND FEES: Resident: Non-Resident: \$30 \$58 Freshwater Package Freshwater Package \$35 Saltwater Package Saltwater Package \$63 \$40 All-Water Package All-Water Package \$68 • Senior Freshwater Package \$12 One-Day All-Water License \$16 Senior Saltwater Package \$17 Senior All-Water Package \$22 Special Resident All-Water License \$7 (for legally blind) Year-from-Purchase All-Water Package \$47 One-Day All-Water License \$11

Please note that if you own any valid freshwater fishing package, you will be able to purchase a saltwater stamp endorsement, and conversely, if you own any valid saltwater fishing package, you will be able to purchase a freshwater stamp endorsement.

Sport Oyster Boat License:

Required when using a sport oyster dredge or tongs to take oysters. **Resident** (Type 328): **\$13** - For boats registered in Texas or having a U.S. Coast Guard document that shows the owner's address is in Texas. **Non-resident** (Type 428): **\$51**

Fishing Guide License:

Required for any person who for compensation, accompanies, assists, or transports any person engaged in fishing in the waters of the state. See Texas Commercial Fishing Guide,

FISHING STAMP ENDORSEMENTS AND TAGS

Freshwater Fishing Stamp Endorsement (Type 256): \$5

This stamp endorsement is required in addition to a valid fishing license if you take or attempt to take fish in the public fresh waters of Texas. If you are not required to hold a fishing license, or if you hold a lifetime combination or lifetime fishing license, this stamp endorsement is not required. A freshwater fishing stamp is included in freshwater and all-water fishing packages.

Saltwater Fishing Stamp Endorsement (Type 211): **\$10**

This stamp endorsement is required in addition to a valid fishing license if you take or attempt to take fish in the public salt water of Texas. If you are not required to hold a fishing license, or if you hold a lifetime combination or lifetime fishing license, this stamp endorsement is not required. A red drum tag shall be issued at no additional charge with each saltwater fishing stamp endorsement. A saltwater fishing stamp is included in saltwater and all-water fishing packages.

Red Drum Tag:

This tag is required for an individual to take one red drum per license year over the maximum length limit of 28 inches, and is included free with the purchase of a saltwater fishing stamp endorsement or any package that includes the saltwater fishing stamp endorsement. See tagging information, pg. 45.

Persons who want to obtain a red drum tag and are EXEMPT from fishing license requirements may purchase an Exempt Angler Red Drum Tag for \$3.

Bonus Red Drum Tag (Type 599): \$3

This tag is required for an individual to take an additional red drum per license year over the maximum length limit of 28 inches. Bonus tag can be purchased at any license sales location upon presenting a valid fishing license or other valid personal identification. Only one bonus tag allowed per person per year.

Saltwater Trotline Tag (Type 307): \$5

Required for each 300 feet, or fraction thereof, on all non-commercial trotlines and sail lines placed in the coastal waters of Texas. Available at TPWD Coastal Law Enforcement offices.

Individual Bait-shrimp Trawl Tag (Type 334): \$37


Required for trawls used to take shrimp for any purpose under a recreational license. Available at TPWD Coastal Law Enforcement offices.

LICENSE REQUIREMENTS FOR BORDER WATERS

ALL fish landed in Texas must comply with Texas bag and length limits. NO EXCEPTIONS.

Texas-Oklahoma and Texas-Arkansas:

- In Oklahoma or Arkansas waters of the Red River, the requirements of those states apply, including fishing regulations.
- A person must have a valid Texas fishing license to fish from the Texas bank from Denison Dam to Shawnee Creek (see illustration). An Oklahoma fishing license is required to wade-fish or fish from a boat in these waters.
- An Oklahoma resident 65 years of age or older is exempt from fishing license requirements in Texas, including on Lake Texoma.
- A person may fish in Texas or Oklahoma waters on Lake Texoma only with the appropriate license from the respective state, unless the person possesses a Lake Texoma fishing license, which is valid anywhere on Lake Texoma.
- Lake Texoma License (Type 208): \$12 With this license, which is valid until December 31 following the date of issuance, a person may fish in both the Texas and Oklahoma waters of Lake Texoma without any additional Texas or Oklahoma fishing licenses or stamps. A Texas resident 65 years of age or older does not need this license to fish in the Oklahoma portion of Lake Texoma. A Lake Texoma license is valid ONLY on Lake Texoma.



Texas-Louisiana: Residents of either state, who are properly licensed in their state (or are exempt because of age), or persons who hold valid non-resident fishing licenses issued by either state may fish in any portion of the lakes and rivers forming a common boundary between Louisiana and Texas inland from a line across Sabine Pass between Texas Point and Louisiana Point. Fish landed in Texas must adhere to Texas bag and length limits; see pgs. 41-45 and 48-49.

Texas-Mexico: A fishing license issued by Mexico is required to fish in Mexican waters.

HUNTING LICENSES AND PERMITS

Note: A Hunting Stamp Endorsement may be required (see pg. 30).

See pgs. 25-26 for specific information on Lifetime, Disabled Veteran, Texas resident ACTIVE DUTY MILITARY, and Combination licenses. For residents who hunt and fish fresh water and/or salt water, the "Super Combo" package can save purchasers up to \$18.

For information about public hunting programs, permits, and opportunities, visit www.tpwd.state.tx.us/huntwild/hunt/public/

A hunting license is required of any person, regardless of age, who hunts any animal, bird, frog or turtle in this state (except furbearers, if the hunter possesses a trapper's license). No license is required for nuisance fur-bearing animals (see pg. 77), depredating hogs or coyotes (see below). Non-residents under 17 years of age may purchase and hunt with the Youth Hunting License (Type 169).

Exceptions: a hunting license is not required to hunt the following:

- Coyotes, if the coyotes are attacking, about to attack, or have recently attacked livestock, domestic animals, or fowl.
- Depredating feral hogs, if a landowner (resident or non-resident) or landowner's agent or lessee is taking feral hogs causing depredation on the landowner's land.
- Fur-bearing animals, if the hunter possesses a trapper's license or if the fur-bearing animals are causing depredation.

Note: All laws and regulations governing hunter education still apply.

Resident Hunting (Type 101): \$25

Valid to hunt any legal bird or animal (terrestrial vertebrates). **Stamp endorsement requirements apply.** Required of any resident (see RESIDENT defined, pg. 25) unless the resident possesses a valid:

- · Senior Resident Hunting License;
- · Youth Hunting License;
- · Super Combo or Resident Combination Hunting and Fishing License Package;
- · Lifetime Resident Hunting License;
- Resident Disabled Veteran Super Combo Hunting and Fishing License Package;
- Lifetime Resident Combination Hunting and Fishing License; or
- Texas Resident Active Duty Military Super Combo Hunting and Fishing License Package.

Senior Resident Hunting (Type 102): \$7

Valid only for residents 65 years of age and older. Valid to hunt any legal bird or animal. Stamp endorsement requirements apply to persons 65 and over.

Youth Hunting License (Type 169): \$7

Valid for any person, resident or non-resident, under 17 years of age at the date of license purchase. Exempt from state stamp requirements, except for Reptile and Amphibian Stamp (pgs. 30 and 76). License and state stamp exemptions remain valid for the entire license year.

Non-resident General Hunting (Type 105): \$315

Valid to hunt any legal bird or animal (including deer). Stamp endorsement requirements apply.

Non-resident Spring Turkey (Type 118): \$126. Available after Feb. 1.

Valid to hunt turkey only during the open spring turkey season. Holders of this license are exempt from the upland game bird stamp endorsement requirements. (Unlawful to possess both this license and a valid Non-Resident General Hunting License.)

Non-resident Special Hunting (Type 107): \$132

Valid to hunt: Exotic animals (see pg. 77), all legal game birds (**NOT VALID FOR TURKEY**), all nongame animals, squirrel, javelina and alligator (**not valid for other game animals, NOT VALID FOR DEER**). **Stamp endorsement requirements apply.**

Non-resident 5-Day Special Hunting (Type 157): \$48

Legal for any period of five consecutive days (valid hunting dates will be printed on the license when issued). **Valid to hunt:** Exotic animals (see pg. 77), all legal game birds (except turkeys), all nongame animals, squirrel, javelina and alligator (**not valid for other game animals, NOT VALID FOR DEER**). **Stamp endorsement requirements apply.**

Non-resident Banded Bird Hunting (Type 120): \$27

Valid only to hunt banded game birds (bobwhite quail, partridge, pheasant, mallard ducks) on private bird hunting areas.

Trapper's: Resident (Type 106): \$19; Non-resident of any age (Type 115): \$315

Required for all persons to hunt, shoot, or take for sale those species classified as fur-bearing animals or their pelts. (See pg. 77 and Fur-bearing Animal Digest for more information.)

Hunting Lease License (Types 132, 133 and 134)

Required of a landowner or landowner's agent who leases hunting rights to another person on property they own or control for pay or other consideration. The license must be displayed on the property. **License fee:** \$79 for 1 through 499 acres; \$147 for 500 through 999 acres; or \$252 for 1,000 acres or more. **NOTE: Hunting lease license record book no longer required.**

Federal Sandhill Crane Hunting Permit (Type 590): FREE

This permit is required to hunt sandhill cranes. The permit can be obtained in person ONLY at TPWD Law Enforcement offices (see pg. 22) and TPWD headquarters in Austin, but also is available by phone at (800) 792-1112 (option 5, menu 2) or (512) 389-4820, 8 a.m. - 5 p.m., Monday through Friday or online any time at www.tpwd.state.tx.us/licenses/online_sales. For phone and online orders, a confirmation number will be issued in lieu of a permit. A \$5 administrative fee will be charged for online orders. Permittees should keep a record of hunting activities because 26% of crane hunters are chosen for a federal harvest survey.

Harvest Information Program (HIP) Certification (Type 137): FREE

This certification is required to hunt any migratory game bird.

HUNTING STAMP ENDORSEMENTS

SPECIAL NOTE: Except as noted below, no STATE stamp endorsements are required for anyone under 17 years of age (resident or non-resident), holders of Lifetime Resident Combination, or Lifetime Resident Hunting licenses. The youth hunting license and state stamp exemptions remain valid for the entire license year.

Archery Stamp Endorsement (Type 135): **\$7**

Required to hunt deer or turkey during an Archery-Only open season. Required to hunt deer at any time in Grayson County.

Texas Migratory Game Bird Stamp Endorsement (Type 168): **\$7**

Required to hunt any migratory game bird (waterfowl, coot, rail, gallinule, snipe, dove, sandhill crane, and woodcock). A valid Federal Duck Stamp and HIP Certification are also required of waterfowl hunters 16 years of age or older. A free Federal Sandhill Crane Hunting Permit is required to hunt sandhill cranes.

Upland Game Bird Stamp Endorsement (Type 167): **\$7**

Required to hunt turkey, pheasant, quail, lesser prairie chicken, or chachalaca. Non-residents who purchase the Non-resident Spring Turkey License are exempt from this stamp endorsement requirement. **May not be used to hunt turkey with a Non-resident Special Hunting License (Type 107) or a Non-resident 5-Day Special Hunting License** (Type 157).

Federal Migratory Bird Hunting and Conservation Stamp ("Duck Stamp"): \$17

Required for all waterfowl hunters 16 years of age or older; available at most U.S. Post offices, TPWD Law Enforcement offices, Austin headquarters, and all license retail sales locations. The stamp must be signed on its face by the person using it. A valid hunting license, HIP Certification, and a valid Texas Migratory Game Bird Stamp endorsement are also required.

Reptile and Amphibian Stamp (Type 178): \$10

Required for any person to capture indigenous reptiles or amphibians on the shoulder of a public road or any unpaved area of a public right of way. Holders of lifetime licenses and persons under 17 years of age are not exempt from this stamp.

HUNTER EDUCATION

Every hunter (including out-of-state hunters) born on or after Sept. 2, 1971, must successfully complete a Hunter Education Training Course. Proof of certification or deferral is required to be on your person while hunting. Minimum age of certification is 9 years and cost is \$15.

If you were born on or after Sept. 2, 1971, and you are:

- under 9 years of age, you must be accompanied.*
- age 9 through 16, you must successfully complete a hunter education course or be accompanied.*

age 17 and over, you must successfully complete a hunter education course; or purchase a "Hunter Education
Deferral" and be accompanied*.

Hunter Education Deferral (cost: \$10) – Allows a person 17 years of age or older who has not completed a hunter education program to defer completion for up to one year. A deferral may only be obtained once and is only valid until the end of the current license year. A person who has been convicted or has received deferred adjudication for violation of the mandatory hunter education requirement is prohibited from applying for a deferral. Take the course by Aug. 31 of the current license year and receive a \$5 discount.

*Accompanied means: By a person (resident or non-resident) who is at least 17, who is licensed to hunt in Texas, who has passed hunter education or is exempt (born before Sept. 2, 1971), and you must be within normal voice control.

Note: Certification is **not** required to purchase a hunting license.

Bowhunter Education: Certification is required on the Hagerman National Wildlife Refuge, Pottsboro.

Note: Bowhunter education does **not** substitute for Hunter Education certification.

For course information, please consult the TPWD Hunter Education section at: www.tpwd.state.tx.us/learning/hunter_education/ or call toll-free (800) 792-1112 (menu 6) or call (512) 389-4999.

TRANSFER OF WILDLIFE RESOURCES

A person may give, leave, receive, or possess any species of legally taken wildlife resource, or part of the resource, that is required to have a tag or permit attached or that is protected by a bag or possession limit if the wildlife resource is accompanied by a <u>Wildlife Resource Document (WRD)</u> (see pg. 104) from the person who killed or caught the wildlife resource. Also at: www.tpwd.state.tx.us/publications/annual/general/transfer/

- For deer or antelope, a properly executed <u>WRD</u> shall accompany the wildlife resource or part of the resource until it reaches its **final destination** and is **quartered** (see Definitions, pg. 58, 59). For turkey, the WRD must remain attached until the turkey reaches its **final destination** and is finally processed (see pg. 58).
 - **NO WRD** is required to possess a wildlife resource that is required to be tagged if the wildlife resource is tagged.
- For all other wildlife resources, a properly executed <u>WRD</u> shall accompany the wildlife resource until it reaches the possessor's permanent residence or a cold storage/processing facility, except:
 - **NO WRD** is required if a person receiving the wildlife resource does not exceed the possession limit (exception: see Migratory Game Birds Documentation, pg. 73).
 - A person may use the <u>WRD</u> document provided in this guide (pg. 104) or a handwritten WRD document that includes the same required information may be used.

NOTE: No wildlife resource document is required when the entire carcass of a deer (including head, which may be skinned or unskinned) or antelope (including head, which must be unskinned) is given to, or transported by, another person if the tag from the hunter's license and other required permits or the pronghorn permit remains attached until the carcass reaches its final destination and is guartered.

IMPORTATION OF WILDLIFE RESOURCES

It is unlawful to import a wildlife resource into this state or possess a wildlife resource taken outside this state unless the person possessing the wildlife resource possesses a valid hunting, fishing, or other applicable license, stamp endorsement, tag, permit, or document for the state or country in which the wildlife resource was legally taken. Such documentation must be produced upon request of a game warden.

NOTE: It is unlawful to land by boat or person any fish taken from public water within a protected length limit, or in excess of the daily bag limit or possession limit established for those fish in Texas, regardless of the state or country in which they were caught.

A person possessing a wildlife resource for importation must produce, upon request of a game warden, a valid driver's license or personal identification certificate.

A person may possess an animal or bird killed outside of Texas that is listed in Texas as threatened or endangered, provided that the person possesses proof that the animal or bird possessed was lawfully killed. Proof consists of bill-of-sale, license tag, or notarized affidavit.

NOTE: (IMPORTS FROM MEXICO) The requirements listed above are waived if an official United States Customs Officer's **Statement** is obtained from the United States Customs Office at the port of entry showing that the wildlife resource was brought in from Mexico. The Customs Officer's statement must accompany the wildlife resource to a final destination.

AN ETHICAL ANGLER...

- Takes only what they can use, and uses what they take.
- Always recycles or properly disposes of monofilament line to protect the environment and aquatic or wildlife resources.
- Leaves no litter and doesn't pollute our waters.
- Records their trophy with care, and returns it to the water.

SUMMARY OF 2012-2013 RECREATIONAL FISHING REGULATIONS

General Fishing Rules for Fresh and Salt Waters

For purposes of this guide, salt waters and coastal waters mean the same thing.


It is a violation to:

- Take, kill, or disturb sea turtles or sea turtle eggs;
- · Take, kill, or disturb any endangered or threatened species (paddlefish, shovel-nosed sturgeon, smalltooth sawfish, and others);
- Take or kill diamondback terrapin, sawfish of any species, porpoises, dolphins (mammals), or whales;
- Place any game fish into public waters, other than the body of water where the fish was caught, without a valid permit issued by TPWD. This includes fish caught by pole and line. For permit information, please call TPWD at (800) 792-1112 (menu 4) or (512) 389-4444.
- · Use of any vessel of any type to harass fish.

Rules on Possession and Transport of Exotic Aquatic Species It is a violation to:

Possess or transport any exotic aquatic plant or animal listed as harmful or potentially harmful. This includes: plants such as hydrilla, water hyacinth, and giant salvinia; fishes such as tilapia and Asian carps (grass, silver, and bighead carp); and zebra mussels.





- Possess any tilapia, grass carp, or any other fish listed as harmful or potentially harmful without immediately removing the intestines, except on those waters where a valid Triploid Grass Carp Permit is in effect. In those waters, it is illegal to possess grass carp, and any grass carp caught must be immediately returned to the water unharmed. For a list of waters with a Triploid Grass Carp Permit, see www.tpwd.state.tx.us/gcpermits.
- Fail to immediately remove and lawfully dispose of any harmful or potentially harmful aquatic plant that is clinging or attached to a vessel, watercraft, trailer, motor vehicle, or other device used to transport or launch a vessel or watercraft can result in a fine of \$25-\$500.

New Rule – Anglers and boaters leaving the water bodies listed below would be in compliance with rules on possessing and transporting the microscopic larval stage of zebra mussels (called veligers) if all bait buckets, live wells, bilges, and any other receptacles, containers, or systems that could contain water are emptied prior to departure from these waters: Red River from the I-44 bridge in Wichita County to the Arkansas/Texas border, including the Texas waters of Lake Texoma; and Lake Lavon.

Following these procedures does not exempt persons from complying with prohibitions against transporting exotic aquatic species that are visible to the unaided eye, such as adult zebra mussels, which may be attached to boats or trailers.

A person leaving one of these waters that travels on a public roadway via the most direct route to another access point located on the same body of water would not be required to drain or empty water.

Fishing in Texas State Parks

A fishing license and stamp endorsement are not required if fishing on State Park property or in waters completely enclosed by a State Park.

New Rule: On man-made structures (docks, piers, jetties, etc.) within state parks, fishing is by pole-and-line only, with each person limited to two poles. All other fishing regulations, such as length and bag limits, remain in effect.

Anchoring Boats and Vessels

It is a violation to:

- Leave unattended for any period of time or anchor a barge, boat, or fishing platform in the Trinity River below Livingston Dam in an area 1,000 feet from the dam to a point 1,500 feet downstream from the dam:
 - for more than 10 hours in a 24-hour period without moving 100 feet or more during that time, or
 - for five or more consecutive days, whether or not it has been moved;
- Anchor or moor a vessel, barge, or structure for a period exceeding two consecutive days within the area in Cedar Bayou between a department sign erected where Mesquite Bay flows into Cedar Bayou and the department sign erected near the point where the pass empties into the Gulf of Mexico.

Tagging Fish - It is unlawful to release into the public waters of this state a fish with a device or substance implanted or attached that is designed, constructed, or adapted to produce an audible, visual, or electronic signal used to monitor, track, follow, or in any manner aid in the location of the released fish. It is **legal** to place an identification tag on the exterior of a fish and release this fish back into public waters. Caution is advised as use of these tags can damage fish.

Waste of Fish - It is unlawful to leave edible fish or bait fish taken from the public waters of the state to die without the intent to retain the fish for consumption or bait.

Possession of Fish taken from Public Water

- Any fish caught must be taken by legal means and methods. Fish caught and immediately released are
 not considered to be in your possession. Any fish not immediately released that are retained by using any
 type of holding device such as stringer, cooler, livewell, or bucket are considered in your possession and
 must adhere to established protected length and bag limits. While fishing, it is illegal to be in possession of
 more fish than the daily bag limit or fish that are within a protected length limit.
- In order to verify length and species, a fish caught may not have the head or tail removed and may not be
 filleted until an angler finally lands the catch on the mainland, a peninsula, or barrier island not including
 jetties or piers and does not transport the catch by boat. Broadbill swordfish, shark, and king mackerel
 may have the head or tail removed, but the carcass must remain intact and may not be filleted.
- Any fish taken from public water and landed by boat or person in Texas must adhere to the protected length limits and daily bag and possession limits established for those fish in Texas regardless of the state or country in which they were caught.
- The bag limit for a guided fishing party is equal to the total number of persons in the boat licensed to fish or otherwise exempt from holding a license minus each fishing guide and fishing guide deckhand multiplied by the bag limit for each species harvested.
- New Rule It is unlawful to transport live, nongame fishes taken from the Red River below Lake Texoma
 downstream to the Arkansas border, Big Cypress Bayou downstream of Ferrell's Bridge Dam on Lake
 O' the Pines (including the Texas waters of Caddo Lake), or the Sulphur River downstream of the Lake
 Wright Patman dam. Nongame fishes collected from the above waters may be used as live bait on these
 water bodies only.

Special Area Designations and Restrictions

- It is a violation to move, remove, deface, alter, or destroy any sign, depth marker, or other informational signage placed by the department within, or to delineate boundaries of the Redfish Bay State Scientific Area.
- It is a violation to uproot seagrass from the bay bottom in Redfish Bay State Scientific Area using a
 propeller. It is not a violation to anchor a vessel or use an electric trolling motor in the Redfish Bay State
 Scientific Area. Information for the Redfish Bay State Scientific Area and seagrass can be found at:
 www.tpwd.state.tx.us/seagrass/
- **Rio Grande:** Portions of the Rio Grande adjacent to the Black Gap Wildlife Management Area are designated as a "Wild and Scenic River." Special federal rules apply to fishing, boating, and other uses in these areas. For more information concerning these rules and boundaries, call the Big Bend National Park at (432) 477-2251 (menu 3, option 3).

RESERVOIR BOUNDARIES (For bag, possession and length limits):

- Buchanan Reservoir in Burnet, Lampasas, Llano, and San Saba counties comprises all impounded waters of the Colorado River from Lake Buchanan dam upstream to the U.S. Hwy. 190 bridge.
- Caddo Lake in Marion and Harrison counties comprises all impounded waters of Big Cypress Bayou from the Texas-Louisiana border upstream to the State Hwy. 43 bridge.
- Canyon Reservoir in Comal County comprises all impounded waters of the Guadalupe River from the Canyon dam upstream to the U.S. Hwy. 281 bridge.
- Lake Conroe in Montgomery and Walker counties comprises all impounded waters of the West Fork of the San Jacinto River from the Lake Conroe Dam upstream to FM Road 1791 bridge.
- Cooper Lake (Jim L. Chapman Lake) in Delta and Hopkins counties comprises all waters within the Corps of Engineers lands on Cooper Lake upstream from State Hwy. 19/154 and downstream from FM Road 71.
- Lake Georgetown in Williamson County comprises all impounded waters of the North Fork of the San Gabriel River from the Lake Georgetown Dam upstream to U.S. Hwy. 183 bridge.
- Gibbons Creek Reservoir in Grimes County comprises all waters within the Texas Municipal Power Agency property boundaries.
- Inks Lake in Burnet and Llano counties comprises all impounded waters of the Colorado River from the Roy Inks Dam (Inks Lake Dam) upstream to the Lake Buchanan Dam.
- Lake Limestone in Leon, Limestone, and Robertson counties comprises all impounded waters of the Navasota River from the Lake Limestone dam upstream to the Fort Parker State Park Lake Dam.
- Lake Livingston in Leon, Houston, Madison, Polk, San Jacinto, Trinity, and Walker counties comprises all impounded waters of the Trinity River from the Lake Livingston Dam upstream to the lock and dam near State Hwy. 7.
- Lake Lyndon B. Johnson in Burnet and Llano counties comprises all impounded waters of the Colorado River from the Alvin Wirtz Dam (Lake Lyndon B. Johnson Dam) upstream to the Roy Inks Dam (Inks Lake Dam) including the Llano River upstream to the State Hwy. 16 bridge and Sandy Creek upstream to the State Hwy. 71 bridge.
- Lake Marble Falls in Burnet County comprises all impounded waters of the Colorado River from the Max Starcke Dam (Lake Marble Falls Dam) upstream to the Alvin Wirtz Dam (Lake Lyndon B. Johnson Dam).
- Lake Murvaul in Panola County comprises all impounded waters of Murvaul Creek Bayou upstream from the Lake Murvaul Dam and Murvaul Creek Bayou downstream from the dam to FM Road 1970 bridge.
- Lake O' The Pines in Camp, Marion, Morris, and Upshur counties comprises all impounded waters
 of Big Cypress Creek from the Ferrell's Bridge Dam (Lake O' The Pines Dam) upstream to U.S. Hwy.
 259 bridge.
- Lake Palestine in Anderson, Cherokee, Henderson, Smith, and Van Zandt counties comprises all impounded waters of the Neches River from the Blackburn Crossing Dam (Lake Palestine Dam) upstream to FM Road 279 bridge, including Kickapoo and Flat Creeks in Henderson County.
- Lake Pat Mayse in Lamar County comprises all impounded waters of Sanders Creek from Pat Mayse Lake Dam upstream to County Road 35610.
- Purtis Creek State Park Lake in Henderson and Van Zandt counties comprises all waters within the Purtis Creek State Park boundaries.
- Lake Somerville in Burleson, Lee, Milam, and Washington counties comprises all impounded waters of Yegua, East Yegua and Middle Yegua Creeks upstream from the Lake Somerville Dam.
- Toledo Bend Reservoir in Newton, Panola, Sabine, and Shelby counties comprises all impounded waters of the Sabine River from Toledo Bend Dam upstream to the Texas - Louisiana state line in Panola County.
- Lake Travis in Burnet and Travis counties comprises all impounded waters of the Colorado River from the Mansfield Dam (Lake Travis Dam) upstream to the Max Starcke Dam (Lake Mansfield Dam), including the Pedernales River upstream to the Hammetts Crossing-Hamilton Pool Road bridge.

FRESHWATER/SALTWATER BOUNDARY

All public waters east and south of the following boundary are considered salt water:

beginning at the International Toll Bridge in Brownsville, northward along U.S. Hwy. 77 to the junction of Paredes Lines Road (FM Road 1847) in Brownsville, thence northward along FM Road 1847 to the junction of FM Road 106 east of Rio Hondo, thence westward along FM Road 106 to the junction of FM Road 508 in Rio Hondo, thence northward along FM Road 508 to the junction of FM Road 1420, thence northward along FM Road 1420 to the junction of State Hwy. 186 east of Raymondville, thence westward along State Hwy. 186 to the junction of U.S. Hwy. 77 near Raymondville, thence northward along U.S. Hwy. 77 to the junction of the Aransas River south of Woodsboro, thence eastward along the south shore of the Aransas River to the Junction of the Aransas River Road at the

SAN PATRICIO

NUÉCES

KLEBERG

D

CAMERON

KENEDY

thence northward along the Aransas River Road to the junction of FM Road 136 to FM Road 2678 to the junction of FM Road 774 in Refugio, thence eastward along FM Road 774 to the junction of State Hwy. 35 south of Tivoli, thence northward along State Hwy. 35 to the junction of State Hwy. 185 between Bloomington and Seadrift, thence the junction of Interstate Hwy. 10 in Houston, thence eastward along Interstate Hwy. 10 to the junction of State Hwy. 73 in Winnie, thence eastward along State Hwy. 73 to the junction of U.S. Hwy. 287 in Port Arthur, thence northwestward along U.S. Hwy. 287 to the junction of Interstate Hwy. 10 in Beaumont, thence eastward along Interstate Hwy. 10 to the Louisiana State Line.

ORANGE

Bonnie View boat ramp; **JEFFERSOI** HARRIS CHAMBERS BRAZORIA JACKSON **VICTORIA** MATAGORDA The following public waters are not considered **REFÚGIO** salt water: (1) waters of Spindletop Bayou

inland from the concrete dam at Russels Landing on Spindletop Bayou in Jefferson County; (2) north of the dam on Lake Anahuac in Chambers County; (3) the waters of Taylor Bayou and Big Hill Bayou inland from the saltwater locks on Taylor Bayou in Jefferson County; (4) Galveston County Reservoir on State Hwy. 146 and Galveston State Park Ponds #1 through #7 in Galveston County; (5) Lakeview City Park Lake, West Guth Park Pond, and Waldron Park Pond in Nueces County; (6) Lake Burke-Crenshaw and Lake Nassau in Harris County; (7) Fort Brown Resaca, Resaca de la Guerra, Resaca de la Palma, Resaca de los Cuates, Resaca de los Fresnos, Resaca Rancho Viejo, and Town Resaca in Cameron County; and (8) Little Chocolate Bayou Park Ponds #1 and #2 in Port Lavaca in Calhoun County.

A – U.S. Highway 77

B - FM Road 1847

D - FM Road 1420

E - State Highway 186

F - U.S. Highway 77 G - FM Road 774

H - State Highway 35

FM Road 616

K - State Highway 35 L - FM Road 521

M - State Highway 36

R - State Highway 73

O - Interstate Highway 45

P - Interstate Highway 610

Q - Interstate Highway 10

- U. S. Highway 287 - Interstate Highway 10

N - FM Road 2004

I - State Highway 185

C - FM Road 106 FM Road 508

DEFINITIONS

Artificial Lure:

Any lure (including flies) with hook or hooks attached that is man-made and is used as a bait while fishing.

Bait:

Something used to lure any wildlife resource. It is unlawful to use game fish or any part thereof as bait.

Community Fishing Lake:

All public impoundments 75 acres or smaller located totally within an incorporated city limits or a public park, and all impoundments of any size lying totally within the boundaries of a state park. See pgs. 42-45 for a listing of specific fishing regulations for these waters. For a list of Community Fishing Lakes in your area, call (800) 792-1112 (menu 3) or check the TPWD website at: www.tpwd.state.tx.us/fishboat/fish/recreational/lakes/

Daily Bag:

Quantity of a species of a wildlife resource, such as fish, that may be taken in one day.

Day:

A 24-hour period of time that begins at midnight and ends at midnight.

Fishing:

Taking or attempting to take aquatic animal life by any means.

Fishing Guide:

A person who, for compensation, accompanies, assists, or transports a person or persons engaged in fishing in the water of this state.

Fishing Guide Deck Hand:

A person in the employ of a fishing guide who assists in operating a boat for compensation to accompany or to transport a person or persons engaged in fishing in the water of this state.

Game Fish (includes hybrids or subspecies of fish on this list):

- Bass: Guadalupe, largemouth, smallmouth, spotted, striped, white, yellow
- · Catfish: blue, channel, flathead
- Cobia
- Crappie: black, whiteMackerel: king, Spanish
- · Marlin: blue, white

- Pickerel
- Red drum
- Sailfish
- SaugerSeatrout, spotted
- Sharks
- Snook

- · Spearfish, longbill
- Swordfish, broadbill
- Tarpon
- Tripletail
- Trout: brown, rainbow
- Wahoo
- Walleye

Gear Tag:

A tag constructed of material as durable as the device to which it is attached. The gear tag must be legible, contain the name and address of the person using the device and the date the device was set out. Date is not required for saltwater trotlines or crab traps. For juglines and freshwater trotlines, properly-marked buoys or floats qualify as valid gear tags.

Nongame Fish:

All species not listed as game fish except endangered and threatened fish which are defined and regulated under separate rules.

Permanent Residence:

One's principal or ordinary home or dwelling place. This does not include one's temporary abode or dwelling such as a hunting/fishing club, or any club house, cabin, tent, car, truck, or trailer house used as a hunting/fishing club, or any hotel, motel, or rooming house used during a hunting, fishing, pleasure, or business trip.

Possession Limit:

The maximum number of fish a person may possess before returning to their permanent residence. Possession limit is twice the daily bag on game and nongame fish, except as provided in this guide, and does not apply to fish in the possession of or stored by a person at their permanent residence.

Wildlife Resources:

Any wild animal, wild bird, or aquatic life.

Legal Freshwater and Saltwater Devices and Restrictions for Fish

ONLY DEVICES AND RESTRICTIONS LISTED MAY BE USED TO TAKE OR ATTEMPT TO TAKE AQUATIC LIFE.

GAME FISH may be taken only by pole and line (which includes rod and reel), except as otherwise provided in this quide.

A person may fish with **multiple poles** or other devices, except as provided in this guide. **In fresh water, it is unlawful** to fish with more than 100 hooks on all devices combined.

In fresh water, it is unlawful to take fish with a hand operated device held underwater except that a spear or spear gun may be used to take NONGAME fish.

CAST NET: A net that can be hand-thrown over an area.

- May be used to take **NONGAME** fish and shrimp only (see shrimp regulations, pg. 50).
- May not be greater than 14 feet in diameter.
- In **SALT WATER**, nongame fish may be taken for bait purposes only.

DIP NET: A mesh bag suspended from a frame attached to a handle.

- May be used to take NONGAME fish only.
- May be used to aid in the landing of fish caught by other legal devices.
- In **SALT WATER**, nongame fish may be taken for bait purposes only.

GAFF: Any hand-held pole with a hook attached directly to the pole.

- · May only be used to aid in the landing of fish caught by other legal devices, means, or methods.
- Fish landed with a gaff **MAY NOT** be below the minimum, above the maximum, or within a protected length limit.

GIG: Any hand-held shaft with single or multiple points, barbed or barbless.

• May be used to take **NONGAME** fish only.

HAND FISHING: Fishing by the use of hands only and without any other fishing device such as box, gaff, pole hook, trap, or spear.

· May be used to take channel, blue, and flathead catfish in fresh water only.

JUGLINE: For use in **FRESH WATER** only. A fishing line with five or less hooks tied to a free-floating device.

- May be used to take **NONGAME** fish, channel catfish, blue catfish, and flathead catfish only.
- Placement and Location Restrictions: Juglines may not be used in
 - Community Fishing Lakes (see pg. 36 for definition)
 - Reservoirs or sections of rivers lying totally within the boundaries of a state park
 - Bellwood Lake in Smith County
 - Boerne City Lake in Kendall County
 - Dixieland Reservoir in Cameron County
 - Gibbons Creek Reservoir in Grimes County
 - Lake Bastrop in Bastrop County
 - Lake Bryan in Brazos County

- Lakes Coffee Mill and Davy Crockett in Fannin County
- Lake Pflugerville in Travis County
- Lake Naconiche in Nacogdoches County
- North Concho River from O.C. Fisher dam to the Bell Street dam
- South Concho River from Lone Wolf dam to Bell Street dam
- Tankersley Reservoir in Titus County
- Wheeler Branch Reservoir in Somervell County

Tagging and Marking Requirements:

- Must be used with a valid GEAR TAG (see pg. 36) attached within 6 inches of the free-floating device; gear tag is valid for 10 days after the date set out and must include the number of the permit to sell nongame fish taken from fresh water, if applicable. Properly-marked buoys or floats qualify as valid gear tags.
- For non-commercial purposes, a jugline must be marked with a white, free-floating device.
- For commercial purposes, a jugline must be marked with an orange, free-floating device.

LAWFUL ARCHERY EQUIPMENT: Includes longbow, recurved bow, compound bow, and crossbow.

- May be used to take **NONGAME** fish only.
- Any fish that is edible or can be used for bait (includes all gar species, common carp, and buffalo) may not be released back into the water after being taken with lawful archery equipment. See also "Waste of Fish" on pg. 33.
- State regulations permit bow fishing in most public waters (see Exceptions to Statewide Freshwater Harvest Regulations, pgs. 41-45). Additionally, bow fishers are advised to check with local authorities that may have ordinances restricting use of archery equipment.
- A person bowfishing on a navigable stream in Dimmit, Edwards, Frio, Kenedy, Llano, Maverick, Real, Uvalde, or Zavala counties may not possess an arrow equipped with fletching of any kind, an unbarbed arrow, or a bow that is not equipped with a reel and line.

MINNOW TRAP:

- May be used to take NONGAME fish only.
- Trap may not exceed 24 inches in length. The throat may not exceed 1 inch by 3 inches.
- GEAR TAG (see pg. 36) valid for only 10 days must be visibly attached.

PERCH TRAPS: For use in **SALT WATER** only.

- May be used to take **NONGAME** fish only.
- · May not exceed 18 cubic feet.
- Must be marked with a floating visible orange buoy not less than 6 inches in height and 6 inches in width. The buoy must have a GEAR TAG (see pg. 36) valid only for 10 days attached.
- Must be equipped with a degradable panel as described for crab traps (see pg. 54).
- Buoys or floats may not be made of plastic bottle(s) of any color or size.
- It is unlawful to place any type of trap within the area in Cedar Bayou between a department sign erected where Mesquite Bay flows into Cedar Bayou and the department sign erected near the point where the pass empties into the Gulf of Mexico.

POLE AND LINE (which includes rod and reel): A line with hook, attached to a pole.

- May be used to take **GAME AND NONGAME** fish.
- It is unlawful to take or attempt to take fish with one or more hooks attached to a line or artificial lure used in a manner to foul-hook a fish (snagging or jerking). A fish is foul-hooked when caught by a hook in an area other than the fish's mouth.
- Game and nongame fish may be taken by pole and line, except that in the Guadalupe River in Comal County from the second bridge crossing on River Road upstream to the easternmost bridge crossing on FM Road 306, rainbow and brown trout may not be retained when taken by any method except artificial lures. In this area only, artificial lures cannot contain or have attached either whole or portions, living or dead, of organisms such as fish, crayfish, insects (grubs, larvae or adults) or worms, any other animal or vegetable material, or synthetic scented materials. This does not prohibit the use of artificial lures that contain components of hair or feathers. It is an offense to possess rainbow and brown trout while fishing with any other device in that part of the Guadalupe River defined in this paragraph.
- Pole and line is the only lawful method for taking game fish and nongame fish from Community Fishing Lakes (see
 definition, pg. 36; includes impoundments lying totally within the boundaries of a state park), sections of rivers
 lying totally within boundaries of a state park, the North Concho River from O.C. Fisher dam to the Bell Street dam,
 the South Concho River from Lone Wolf dam to Bell Street dam, Wheeler Branch Reservoir, and Lake Pflugerville.

SAIL LINE: For use in **SALT WATER** only. A type of trotline with one end of the main line fixed on the shore, the other end of the main line attached to a wind-powered floating device or sail.

- Nongame fish, red drum, spotted seatrout, and sharks may be taken with a sail line.
- No more than one sail line may be used per fisherman.
- The sail line must be attended at all times the line is fishing.
- Sail lines may not be used by the holder of a commercial fishing license.
- · Sail lines may be used seven days a week.
- Tag Requirements: Must have a valid SALTWATER TROTLINE TAG for each 300 feet of mainline or fraction thereof being fished.
- · Construction and Design Restrictions:
 - Sail line may not exceed 1,800 feet from reel to sail.
 - Sail and the most shoreward float must be bright orange or red color. All other floats must be yellow. **No float** may be more than 200 feet from the sail.
 - A weight of 1 ounce or more must be attached to the line not less than 4 feet or more than 6 feet shoreward of the most shoreward float.
 - Reflectors of not less than 2 square inches shall be attached to the sail and floats. They must be easily seen from all directions. This applies for sail lines operated from 30 minutes after sunset to 30 minutes before sunrise.
 - May have no more than 30 hooks.
 - There is no hook spacing requirement.
 - No hook may be placed more than 200 feet from the sail.
 - May be baited with either natural or artificial bait.
- Placement and Location Restrictions:

Must meet placement and location requirements for saltwater trotlines (see pg. 40).

SEINE: (Includes a push net.) A section of non-metallic mesh webbing, with the top edge buoyed upwards by a floatline and the bottom edge weighted.

- May be used to take **NONGAME** fish and shrimp only.
- May not be longer than 20 feet.
- May not have mesh exceeding 1/2-inch square.
- · Must be manually operated.
- In **SALT WATER**, nongame fish may be taken by seine for bait purposes only.

SHAD TRAWL: For use in **FRESH WATER** only. A bag-shaped net which is dragged along the bottom or through the water to catch aquatic life.

- May be used to take NONGAME fish only.
- May not be longer than 6 feet or with a mouth larger than 36 inches in diameter.
- May be equipped with a funnel or throat and must be towed by boat or hand.

SPEAR: Any shaft with single or multiple points, barbed or barbless, which may be propelled by any means, but does not include arrows. May be used to take **NONGAME** fish only.

SPEAR GUN: Any hand operated device designed and used for propelling a spear, but does not include the crossbow. May be used to take **NONGAME** fish only, not a legal means to take fish in a community fishing lake.

THROWLINE: For use in **FRESH WATER** only. A fishing line with five or less hooks and with one end attached to a permanent fixture. Components of a throwline may also include swivels, snaps, rubber, and rigid support structures.

- · May be used to take **NONGAME** fish, channel catfish, blue catfish, and flathead catfish only.
- · Must be used with a valid gear tag attached. Gear tag is valid for 10 days after the date set out.
- Placement and Location Restrictions: Throwlines may not be used in:
 - Community Fishing Lakes (see pg. 36 for definition)
 - Reservoirs or sections of rivers lying totally within the boundaries of a state park
 - Bellwood Lake in Smith County
 - Boerne City Lake in Kendall County
 - Dixieland Reservoir in Cameron County
 - Gibbons Creek Reservoir in Grimes County
 - Lake Bastrop in Bastrop County
 - Lake Bryan in Brazos County
 - Lakes Coffee Mill and Davy Crockett in Fannin County
 - Lake Naconiche in Nacogdoches County
 - Lake Pflugerville in Travis County
 - North Concho River from O.C. Fisher dam to the Bell Street dam
 - South Concho River from Lone Wolf dam to Bell Street dam
 - Tankersley Reservoir in Titus County
 - Wheeler Branch Reservoir in Somervell County

TRAWL (INDIVIDUAL BAIT-SHRIMP TRAWL): For use in **SALT WATER** only. A bag-shaped net which is dragged along the bottom or through the water to catch aquatic life.

- See pg. 50 under Shrimp Regulations for trawl design restrictions.
- Nongame fish (EXCEPT those species regulated by bag or size limits) taken incidental to legal shrimping operations may be retained.
- "Legal shrimping operations" means the use of a legal trawl in places, at times, and in manners as authorized by TPWD (see section on Shrimp for details).
- 200 nongame fish taken with an individual bait-shrimp trawl may be retained per person for BAIT PURPOSES ONLY.

TROTLINE: A non-metallic main fishing line with more than five hooks attached and with each end attached to a fixture.

- Nongame fish, channel catfish, blue catfish, and flathead catfish may be taken by trotline.
- · Red drum, spotted seatrout, and sharks caught on a trotline may not be retained or possessed.
- General Construction and Design Restrictions: Trotlines may not be used with:
 - a mainline length exceeding 600 feet;
 - hooks spaced less than 3 horizontal feet apart;
 - metallic stakes;
 - or the main fishing line and attached hooks and stagings placed above the water's surface.

TROTLINES IN FRESH WATER

- <u>Tag Requirements</u>: Must be used with a valid GEAR TAG (see pg. 36). Properly-marked buoys or floats qualify as valid gear tags. Gear tags must be attached within 3 feet of the first hook at each end of the trotline and are valid for 10 days after the date set out.
- Construction and Design Restrictions: May not have more than 50 hooks on any one trotline.
 - Placement and Location Restrictions: Trotlines may not be used in:
 - Community Fishing Lakes (see pg. 36 for definition)
 - Reservoirs or sections of rivers lying totally within the boundaries of a state park
 - Bellwood Lake in Smith County
 - Boerne City Lake in Kendall County
 - Dixieland Reservoir in Cameron County
 - Fayette County Reservoir in Fayette County

- Gibbons Creek Reservoir in Grimes County
- Lake Bastrop in Bastrop County
- Lake Bryan in Brazos County
- Lakes Coffee Mill and Davy Crockett in Fannin County
- Lake Naconiche in Nacogdoches County
- Lake Pflugerville in Travis County
- North Concho River from O.C. Fisher dam to the Bell Street dam
- Pinkston Reservoir in Shelby County
- South Concho River from Lone Wolf dam to Bell Street dam
- Tankersley Reservoir in Titus County
- Wheeler Branch Reservoir in Somervell County

TROTLINES IN SALT WATER - No more than one trotline may be used per fisherman.

Tag Requirements:

- Must have a valid SALTWATER TROTLINE TAG attached to each 300 feet of mainline or fraction thereof. (Must be purchased at TPWD Law Enforcement offices, see pg. 22.)
- Must be used with a valid GEAR TAG (see pg. 36) attached within 3 feet of the first hook at each end of the trotline. Tag does not need to be dated.

Construction and Design Restrictions:

- Must be marked with a yellow floating buoy not less than 6 inches in height, 6 inches in length, and 6 inches in width, bearing a two-inch wide stripe of contrasting color, attached to end fixtures.
- Buoys or floats may not be made of plastic bottle(s) of any color or size.
- May not be baited with other than natural bait. Natural bait is a whole or cut-up portion of a fish or shellfish or a whole or cut-up portion of plant material in its natural state, provided that none of these may be altered beyond cutting into portions.
- May not be used with hooks other than circle-type hook with point curved in and having a gap (distance from point to shank) of no more than one-half inch, and with the diameter of the circle not less than five-eighths inch (comparable to Mustad 11/O circle hook Model #3996OST).

Placement and Location Restrictions:

- May not be used in or on the waters of the Gulf of Mexico within the jurisdiction of this state.
- May not be placed closer than 50 feet from any other trotline, or set within 200 feet of the edge of the Intracoastal Waterway or its tributary channels.
- May not be used in Aransas County in Little Bay and the water area of Aransas Bay within one-half mile of a line from Hail Point on the Lamar Peninsula, then direct to the eastern end of Goose Island, then along the southern shore of Goose Island, then along the causeway between Lamar Peninsula and Live Oak Peninsula, then along the eastern shoreline of the Live Oak Peninsula past the town of Fulton, past Nine-Mile Point, past the town of Rockport to a point at the east end of Talley Island, including that part of Copano Bay within 1,000 feet of the causeway between Lamar Peninsula and Live Oak Peninsula.
- No trotline or trotline components (EXCEPT Sail Lines), including lines and hooks, but excluding poles, may be left in or on coastal waters between the hours of 1 p.m. on Friday through 1 p.m. on Sunday of each week, except that attended sail lines are excluded from the restrictions imposed by this clause. In the event small craft advisories or higher marine weather advisories issued by the National Weather Service are in place at 8 a.m. on Friday, trotlines may remain in the water until 6 p.m. on Friday. If small craft advisories are in place at 1 p.m. on Friday, trotlines may remain in the water until Saturday. When small craft advisories are lifted by 8 a.m. on Saturday, trotlines must be removed by 6 p.m. on Saturday. When small craft advisories or higher marine weather advisories are still in place at 1 p.m. on Saturday, trotlines may remain in the water through 1 p.m. on Sunday. It is a violation to tend, bait, or harvest fish or any other aquatic life from trotlines during the period that trotline removal requirements are suspended under this provision for adverse weather conditions. For purposes of enforcement, the geographic area customarily covered by marine weather advisories will be delineated by department policy.

UMBRELLA NET: A non-metallic mesh net that is suspended horizontally in the water by multiple lines attached to a rigid frame.

- May be used to take crabs and NONGAME fish only.
- May not have within the frame an area that exceeds 16 square feet.

Freshwater Fishing Harvest Regulations

- Statewide regulations apply for all public fresh waters except for those locations noted in the Exceptions to Statewide Freshwater Harvest Regulations on pgs. 41-45.
- A person taking or attempting to take game and nongame fish from freshwater for non-commercial purposes is required to have a valid fishing license and a freshwater fishing stamp endorsement.
- The only exception to the statewide possession limits, which are twice the daily bag limits, is for striped bass from Lake Texoma (see pg. 43). Please note that on Caddo Reservoir, Kirby Reservoir, Lake Livingston, Palestine Reservoir, the Sabine River below Toledo Bend Reservoir and Toledo Bend Reservoir where some daily bag limits are larger than the statewide daily bag, the possession limits remain twice the statewide daily bag limits listed on pg. 41.
- For saltwater finfish species caught in the public fresh waters of this state, statewide bag, possession, and length limits as listed on pgs. 48-49 apply.
- · Some reservoirs have special regulations for red drum. See Exceptions to Statewide Freshwater Harvest Regulations.

Statewide Bag and Length Limits (see below and pgs. 41-45 for exceptions)

Daily bag and possession limit defined on pg. 36.

Species	Daily Bag	Length in Inches (Minimum)
Bass:	_	
largemouth and smallmouth	5 (in any combination)	14
spotted and Guadalupe	(a)	No limit
Bass, striped and hybrid striped bass (also known as palmetto or sunshine bass)	5 (in any combination)	18
Bass, white	25	10
Bass, yellow	No limit	No limit
Catfish: channel and blue catfish, their hybrids and subspecies	25 (in any combination)	12
Catfish, flathead	5	18
Crappie: white and black crappie, their hybrids and subspecies	25 (in any combination)	10
Paddlefish	No harvest allowed	
Gar, alligator	1 ^a	No limit
Saugeye	3	18
Sunfish: various species including bluegill, redear, green, warmouth and longear	No limit	No limit
Trout: rainbow and brown trout, their hybrids and subspecies	5 (in any combination)	No limit
Walleye	5 (only two can be less than 16 inches in length)	No limit

For fishes not listed above, there are **NO** statewide bag or length limits. There are special requirements associated with the harvest of harmful or potentially harmful exotic fishes (tilapia, grass carp); see pg. 32.

Exceptions to Statewide Freshwater Harvest Regulations

Bait Fish Exceptions

In Brewster, Crane, Crockett, Culberson, Ector, El Paso, Jeff Davis, Hudspeth, Kinney, Loving, Pecos, Presidio, Reeves, Terrell, Upton, Val Verde, Ward, and Winkler counties, the only fishes that may be used or possessed for bait while fishing are common carp, fathead minnows, gizzard and threadfin shad, golden shiners, goldfish, Mexican tetra, Rio Grande cichlid, silversides (Atherinidae family) and sunfish (Lepomis).

How to use the table (pgs. 42-45): First, look for your location of interest (lake or river) under **Location**. The locations are listed in alphabetical order. If you find the location you are looking for, first check the counties listed to the right of the locations to make sure you have the correct location. If those match, continue reading to the right and note the codes for regulation exceptions. Exception codes are listed starting on pg. 44.

For instance, Lake Braunig is located in Bexar County. The codes for regulations that are exceptions to statewide regulations are **Bass7** and **RDrm1**. Locate these codes listed on pgs. 44-45. Then read the description for each regulation exception. Please note MLL = Minimum Length Limit.

If you do not find the location you are looking for, that means *statewide regulations apply*. Please see above for Statewide Bag and Length Limits. If the lake is less than 75 acres and within a public park, it is most likely a *Community Fishing Lake*. See the Community Fishing Lakes listing for regulation exceptions and also see the definition on pg. 36.

^aSee notes on "Lawful Archery Equipment" on pg. 37.

Exceptions to Statewide Freshwater Harvest Regulations (see "How to use the table" on pg. 41.)

Location	County(ies)	E	Exceptions		
Alan Henry	Garza	Bass14			
Athens	Henderson	Bass9			
Bastrop	Bastrop	Bass9	Gear3		
Bellwood	Smith	Bass7	Ctfsh1	Gear3	
Boerne City Lake	Kendall	Gear3	-		
Braunig	Bexar	Bass7	RDrm1		
Bridgeport	Jack / Wise	Bass8	KBIIIII		
Briaht	Williamson	Bass7	Ctfsh2	Gear2	
, ·					
Brushy Creek Lake	Williamson	Bass7	Ctfsh2	Gear2	
Bryan	Brazos	Bass7	Gear3	-	
Buck	Kimble	Bass4	Ctfsh2	Gear1	
Buescher State Park Lake	Bastrop	Bass9	Ctfsh2	Gear1	
Burke-Crenshaw	Harris	Bass8	Ctfsh2	Gear2	
Caddo*	Harrison / Marion	Bass16 Ctfsh9	Crpie1 S&W5	Ctfsh8	
Calaveras	Bexar	Bass7	RDrm1		
Casa Blanca	Webb	Bass7			
Cleburne State Park Lake	Johnson	Bass7	Ctfsh2	Gear1	
Coffee Mill	Fannin	Gear3			
Coleto Creek Reservoir	Goliad / Victoria	RDrm1			
Community Fishing Lakes (except Reservoirs totally within State Parks; see State Park Lakes, pg. 43)	Various - See pg. 36 for definition	Ctfsh2	Gear2		
Concho River (North Concho River from O.C. Fisher dam to the Bell Street dam and South Concho River from Lone Wolf dam to Bell Street dam	Tom Green	Ctfsh2	Gear1		
Conroe*	Montgomery / Walker	Bass6			
Cooper (Jim L. Chapman)*	Delta / Hopkins	Bass7			
Davy Crockett	Fannin	Bass8	Gear3		
Devils River	Val Verde - State Hwy. 163 bridge downstream to Dolan Falls	Bass12			
Dixieland	Cameron	Ctfsh1	Gear3		
Elm	Fort Bend	Ctfsh2	Gear1		
Fairfield	Freestone	Bass7	RDrm1		
Fayette County	Fayette	Bass10	Gear4		
Fork	Hopkins / Rains / Wood	Bass11	Crpie2		
Fort Parker State Park Lake	Limestone	Ctfsh2	Gear1		
Georgetown*	Williamson	Bass8			
Gibbons Creek Reservoir*	Grimes	Bass10	Gear3		
Gilmer	Upshur	Bass7			
Granbury	Hood	Bass6			
Grapevine	Denton / Tarrant	Bass8			
Guadalupe River#	Comal	Trout1			
Houston County	Houston	Bass9			
Jacksonville	Cherokee	Bass7			
Joe Pool	Dallas / Ellis / Tarrant	Bass9			
Kirby	Taylor	Ctfsh8			
Kyle	Hays	Bass9	Ctfsh2	Gear2	
	· ·	D0	Carni		
Lady Bird (Town)	Travis	Bass9	Carp1		

^{*}See Reservoir Boundaries on pg. 34. #See pg. 38 for boundaries under Pole and Line.

cation County(ies)		Exceptions		
Lewisville	Denton	Ctfsh7		
Livingston*	Houston / Leon / Madison / Polk / San Jacinto / Trinity / Walker	Ctfsh3		
Lost Maples State Natural Area	Bandera	Bass3	Ctfsh2	Gear1
Madisonville	Madison	Bass8		
Marine Creek	Tarrant	Bass7		
Meredith	Hutchinson / Moore / Potter	Bass13		
Meridian State Park Lake	Bosque	Bass7	Ctfsh2	Gear1
Mill Creek Lake	Van Zandt	Bass9		
Mineral Wells	Parker	Ctfsh2	Gear1	
Monticello	Titus	Bass10		
Murvaul*	Panola	Bass9		
Naconiche	Nacogdoches	Bass7	Gear3	
Nacogdoches	Nacogdoches	Bass1		
Nelson Park Lake	Taylor	Bass4	Ctfsh2	Gear2
O.H. Ivie	Coleman / Concho / Runnels	Bass12	Bass15	
Old Mt. Pleasant City	Titus	Bass7	Ctfsh2	Gear2
Palestine	Anderson / Cherokee / Henderson / Smith	Ctfsh8		
Pflugerville	Travis	Bass7	Gear1	
Pilant	Fort Bend	Ctfsh2	Gear1	
Pinkston	Shelby	Bass9	Gear4	
Possum Kingdom	Palo Pinto / Stephens / Young	Bass6		
Purtis Creek SP Lake*	Henderson / Van Zandt	Bass5	Ctfsh2	Gear1
Raven	Walker	Bass5	Ctfsh2	Gear1
Ratcliff	Houston	Bass6	Ctfsh2	Gear1
Red River below Lake Texoma	Grayson	S&W3	Ctfsh4	
Richland Chambers	Freestone / Navarro	Ctfsh7		
Sections of Rivers within State Parks	Various	Gear1		
Rusk State Park Lake	Cherokee	Bass7	Ctfsh2	Gear1
Sabine River (from Toledo Bend Dam to I-10 Bridge)	Newton / Orange	Bass2 Ctfsh9	Crpie1 S&W2	Ctfsh8 S&W5
San Augustine City	San Augustine	Bass8		
Sheldon	Harris	Ctfsh2	Gear1	
State Park Lakes (includes reservoirs totally within State Parks)	Various	Ctfsh2	Gear1	
Sweetwater	Nolan	Bass8		
Tankersley	Titus	Ctfsh1	Gear3	
Texoma	Cooke / Grayson	S&W1 Crpie3	S&W5 Wall1	Ctfsh5 Gar1
Timpson	Shelby	Bass9		
Toledo Bend*	Newton / Panola / Sabine / Shelby	Bass2 Ctfsh9	Crpie1 S&W2	Ctfsh8 S&W5
Tradinghouse Creek Reservoir	McLennan	RDrm1		
Trinity River	Polk / San Jacinto	S&W4	Ctfsh6	Shad1
Waco	McLennan	Ctfsh7		
Walter E. Long	Travis	Bass9		
Welsh	Titus	Bass7		
Wheeler Branch	Somervell	Bass9	Bass12	Gear1

^{*}See Reservoir Boundaries on pg. 34.

REGULATION EXCEPTION CODES AND DESCRIPTIONS:

BASS (LARGEMOUTH, SMALLMOUTH, SPOTTED AND **GUADALUPE BASS):**

Bass1 - For largemouth bass, only bass 16 inches in length or less may be retained. Daily bag = 5 bass. Bass 24 inches or greater in length may be temporarily retained in a live well or other aerated holding device and immediately weighed using personal scales. Bass weighing 13 pounds or more may be donated to the Share-Lunker Program; otherwise, the fish must be immediately released in Lake Nacogdoches. Anglers wishing to donate their bass must immediately cease fishing and contact TPWD at (903) 681-0550. Anglers may not remove the bass from the immediate vicinity of the reservoir unless instructed to do so by TPWD staff. Bass not accepted by TPWD must be immediately released.

Bass2 - Daily bag for all four species of bass = 8 bass in any combination. Possession limit = 10. For largemouth bass, MLL = 14 inches.

Bass3 - Catch and release only for largemouth, smallmouth, spotted, and Guadalupe bass.

Bass4 - Catch and release only for largemouth bass. **Bass5** - Catch and release only for largemouth bass, except that any bass 24 inches or greater in length may be temporarily retained in a live well or other aerated holding device and immediately weighed using personal scales. Bass weighing 13 pounds or more may be donated to the ShareLunker Program; otherwise, the fish must be immediately released in the lake where caught. Anglers wishing to donate their bass must immediately cease fishing and contact TPWD at (903) 681-0550. Anglers may not remove the bass from the immediate vicinity of the reservoir unless instructed to do so by TPWD staff. Bass

not accepted by TPWD must be immediately released. **Bass6** - For largemouth bass, MLL = 16 inches, and daily bag for all four species of bass = 5 bass in any combination.

Bass7 - For largemouth bass; MLL = 18 inches, and daily bag for all four species of bass = 5 bass in any combination.

Bass8 - For largemouth bass, length limit is a 14-18 slot. Bass 14 inches and less or 18 inches or greater in length may be retained, and daily bag for all four species of bass = 5 bass in any combination.

Bass9 - For largemouth bass, length limit is a 14-21 slot. Bass 14 inches and less or 21 inches or greater in length may be retained. Only one bass 21 inches or greater may be retained each day.

Bass10 - For largemouth bass, length limit is a 14-24 slot. Bass 14 inches and less or 24 inches or greater in length may be retained. Only one bass 24 inches or greater may be retained each day.

Bass11 - For largemouth bass, length limit is a 16-24 slot. Bass 16 inches and less or 24 inches or greater in length may be retained. Only one bass 24 inches or greater may be retained each day.

Bass12 - For smallmouth bass, MLL = 18 inches and daily bag = 3.

Bass13 - For smallmouth bass, length limit is a 12-15 slot. Bass 12 inches and less or 15 inches or greater in length may be retained. Daily bag = 3.

Bass14 - For largemouth and spotted bass there is no MLL. Daily bag = 5 bass in any combination. Up to 5 largemouth or spotted bass may be retained; however, only 2 may be less than 18 inches.

Bass15 - For largemouth bass, no MLL, daily bag = 5. However, only two largemouth bass less than 18 inches may be retained each day.

Bass16 - For largemouth bass, length limit is a 14-18 slot. Largemouth bass 14 inches and less or 18 inches or greater in length may he retained, and daily bag for all bass species = 8 bass in any combination of which

no more than four may be largemouth bass 18 inches greater. Possession limit = 10

BASS (STRIPED, WHITE, AND HYBRID STRIPED BASS):

S&W1 - For striped bass and hybrid striped bass, no MLL, daily bag = 10 and possession limit = 20, and only two striped or hybrid striped bass, 20 inches or greater, may be retained each day. Culling of striped bass and hybrid striped bass is prohibited.

S&W2 - For striped bass, no MLL, daily bag = 5, and only two striped bass, 30 inches or greater, may be retained each day.

S&W3 - For striped bass and hybrid striped bass, no MLL and daily bag = 5. Culling of striped bass is prohibited.

S&W4 - For the Trinity River from the Lake Livingston dam downstream to the FM Road 3278 bridge, striped bass MLL = 18 inches and daily bag = 2.

S&W5 - For white bass, no MLL and daily bag = 25.

COMMON CARP:

Carp1 - For common carp, only one carp 33 inches or greater may be retained each day. There is no daily bag limit for carp less than 33 inches in length.

CATFISH (BLUE, CHANNEL, AND FLATHEAD CATFISH):

Ctfsh1 - For channel and blue catfish, MLL = 12 and daily bag = 5 in any combination

Ctfsh2 - For channel and blue catfish, no MLL and daily bag = 5 in any combination.

Ctfsh3 - For channel and blue catfish, daily bag and possession limit = 50 in any combination. NOTE: Applies only to the portion of Lake Livingston in Polk, San Jacinto, Trinity, and Walker counties.

Ctfsh4 - For flathead catfish, MLL = 20 inches and daily bag = 5.

Ctfsh5 - For blue and channel catfish, MLL = 12 and daily bag = 15. Only one blue catfish 30 inches or greater may be retained each day. For flathead catfish, MLL = 20 inches and daily bag = 5.

Ctfsh6 - For the Trinity River from the Lake Livingston dam downstream to the FM Road 3278 bridge, blue and channel catfish MLL = 12 and daily bag = 10, of which only 2 fish can be 24 inches or larger.

Ctfsh7 - For blue catfish, length limit is a 30- to 45-inch slot. Blue catfish 30 inches and less or 45 inches or greater in length may be retained. Only one blue catfish 45 inches or greater may be retained each day. Daily bag = 25 blue and channel catfish in any combination.

Ctfsh8 - For blue and channel catfish, no MLL and daily bag and possession limit = 50 in any combination of which no more than five blue or channel catfish 20 inches or greater may be retained.

Ctfsh9 - For flathead catfish, daily bag = 10 and possession limit = 10.

CRAPPIE (BLACK AND WHITE):

Crpie1 - For black and white crappie, there is no MLL and daily bag = 25 in any combination.

Crpie2 - For black and white crappie caught from DEC. 1 through the last day of FEB., there is no MLL, daily bag = 25 in any combination, and all crappie caught must

Crpie3 - For black and white crappie, MLL = 10 inches and daily bag = 37 in any combination. Possession limit = 50

GAR (ALLIGATOR):

Gar1 - During May, taking alligator gar is prohibited in the portion of Lake Texoma within the boundaries of Hagerman National Wildlife Refuge and from the U.S. 377 bridge (Willis Bridge) upstream to the IH 35 bridge.

GEAR AND METHODS: (see pg. 37 for Legal Freshwater and Saltwater Devices and Restrictions)

Gear1 - Fishing is by pole and line only.

Gear2 - Fishing is by pole and line only. Anglers may use no more than two poles while fishing.

Gear3 - Use of juglines, throwlines, and trotlines is prohibited.

Gear4 - Use of trotlines is prohibited.

RED DRUM:

RDrm1 - For red drum, MLL = 20 inches and daily bag = 3 and no maximum length limit.

SHAD (GIZZARD AND THREADFIN SHAD):

Shad1 - For the Trinity River below Lake Livingston between Polk and San Jacinto counties, the daily bag for shad = 500 and the possession limit = 1,000 fish in any combination.

TROUT (RAINBOW AND BROWN TROUT):

Trout1 - For rainbow and brown trout, MLL = 18 inches and daily bag = 1 fish. Harvest of trout is by artificial lures only. See pg. 38 under Pole and Line for additional restrictions and area covered by this exception.

WALLEYE:

Wall1 - For walleye, MLL = 18 inches and daily bag = 5.

How to Attach Red Drum Tag

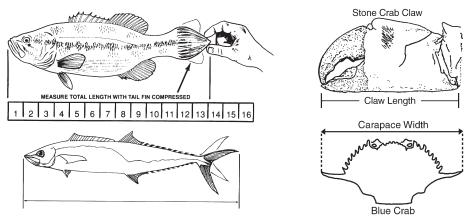
Immediately upon retaining a fish:

- 1. Remove tag from license and use entire tag.
- 2. Fill in ALL information spaces on front of tag.
- 3. Cut out day and month.
- 4. Attach tag with a string or wire to the narrowest part of the tail, just ahead of the tail fin (see diagram).

How to Measure Fish and Crabs

Use these guidelines to measure fish correctly:

- 1. Place the fish on its side with the jaw closed.
- 2. Squeeze the tail fin together or turn it in a way to obtain the maximum overall length.
- 3. Measure a straight line from the tip of the snout to the extreme tip of the tail fin.



Tips for Releasing Fish

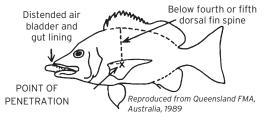
Releasing fish today means better fishing for tomorrow. Give your fish the best chance at survival by following these tips:

- Play and land fish as quickly as possible.
- Minimize the time fish is out of the water (no longer than you can hold your breath).
- Wet hands to avoid removing protective slime.
- Smaller fish (under 5 pounds) can be vertically held by the lower jaw. Never hold fish horizontally by jaw unless supporting with a second hand under the fish's body.
- · Attempt to remove all hooks before release as most will not rust out.
- For details on hook removal, depressurizing overinflated air bladders, and more fish survival tips, see www.tpwd.state.tx.us/fishboat/fish/recreational/catchrelease/

For saltwater fishes only

When releasing a fish that cannot right itself or is showing a distended air bladder:

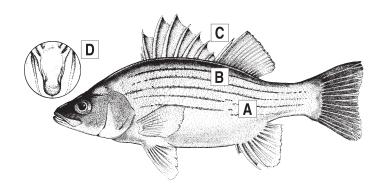
- Gently insert a thin point or an approved device through the side of the fish immediately behind the upper part of the pectoral fin base. This is usually directly below the fourth or fifth spine (see diagram right).
- Revive fish by holding upright in water and facing it into the current, gently forcing water through gills.



Identification of Yellow, White, Striped and Hybrid Striped Bass

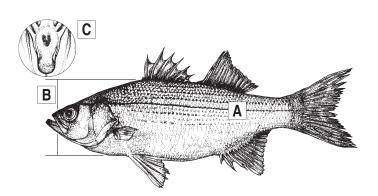
yellow bass

- Stripes distinct, broken above anal fin.
- В Color - silvery yellow.
- C Dorsal fins joined.
- D Does not have a tooth patch near the midline towards the back of the tongue.




white bass

- Stripes faint, only one extends
- В Body deep, more than 1/3 length.
- C Has one tooth patch near the midline towards the back of the tongue.



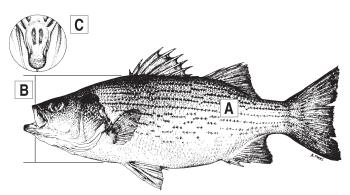
striped bass

- A Stripes distinct, several extend to tail.
- В Body slender, less than 1/3 length.
- C Has two, distinct tooth patches near the midline towards the back of the tongue.



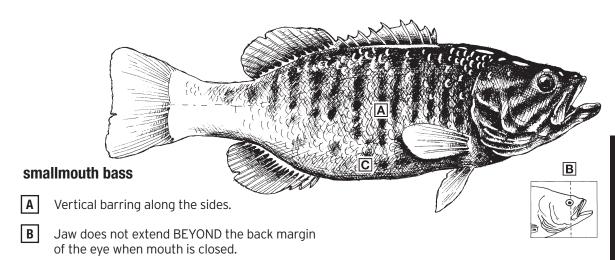
hybrid striped bass

- Stripes distinct, usually broken, several extend to tail.
- В Body deep, more than 1/3 length.
- Has two tooth patches near the midline on the back of the tongue. Tooth patches may be distinct or close together.

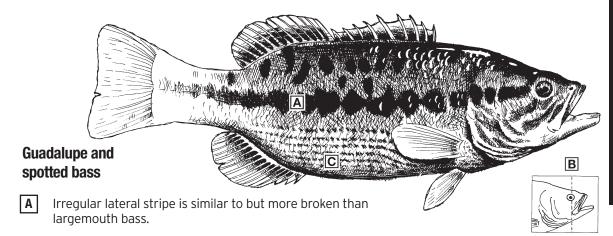


Note: For hybrid striped bass, all characteristics should be considered for identification as characteristics in individual fish may vary.


Identification of Smallmouth, Guadalupe & Spotted and Largemouth Bass



Brownish-green color; white belly area does not extend high on the sides.



- **B** Jaw does not extend BEYOND the back margin of the eye when mouth is closed.
- **C** Spots on scales form "rows" of stripes on whitish belly area.



SALTWATER FISHING – GENERAL INFORMATION

- For freshwater finfish species caught in the public salt waters of this state, statewide bag, possession and length limits as listed on pg. 41 apply.
- A person taking or attempting to take game and nongame fish from salt water for non-commercial purposes is required to have a valid fishing license and a saltwater fishing stamp endorsement.

Texas State Waters – Federal Waters

Texas recreational and commercial fishermen fishing more than nine (9) nautical miles off the coast of Texas are in federal waters and are subject to rules and regulations that may differ from those in state waters. An example would be the federal requirement to use non-stainless circle hooks when fishing for reef fish. Recreational anglers must have a Texas fishing license and saltwater endorsement to bring any fish taken in federal waters ashore in Texas. To ensure that you are in compliance with federal regulations, you should contact the Gulf of Mexico Fishery Management Council at (888) 833-1844 (toll free). Federal rules may be found online at www.gulfcouncil.org, or using these QR codes:



Scan for Federal rules -Android



Scan for Federal rules iPhone

The limits and restrictions in this guide apply to aquatic life caught in the public waters of Texas out to nine (9) nautical miles in the Gulf of Mexico, and also apply to aquatic life caught between 9 and 200 nautical miles in the Exclusive Economic Zone (EEZ) and possessed in state waters or landed in this state. (Federal law also regulates species between 9 and 200 nautical miles managed under a Federal Fishery Management Plan.) See pg. 31 for Importation of Wildlife Resources.

Bag and Length Limits for Saltwater Fish

- Daily bag and possession limit are defined on pg. 36.
- · There are no bag, possession, or length limits on game or nongame fish, except as listed in this guide.

Species	Daily Bag	Length in Inches (Minimum — Maximum)
Amberjack, greater	1	34 – No limit
Bass: striped, its hybrids and subspecies	5 (in any combination)	18 – No limit
Catfish: channel and blue catfish, their hybrids and subspecies	25 (in any combination)	12 – No limit
Catfish, flathead	5	18 – No limit
Catfish, gafftopsail	No limit	14 – No limit
Cobia	2	37 – No limit
Drum, black ^a	5	14 - 30a
Drum, red ^b	3	20 - 28 ^b
Flounder: all species, their hybrids and subspecies ^o	5/2° (in any combination)	14 – No limit°
Gar, alligator	1	No limit – No limit
Grouper, gag	2	22 – No limit
Grouper, goliath (formerly called Jewfish)	0	Catch and release only
Mackerel, king	2	27 – No limit
Mackerel, Spanish	15	14 – No limit
Marlin, blue	No limit	131 – No limit
Marlin, white	No limit	86 – No limit

(Continued)

Species	Daily Bag	Length in Inches (Minimum — Maximum)
Mullet: all species, their hybrids and subspecies ^d	No limit	No limit – 12 ^d (during Oct., Nov., Dec. & Jan.)
Sailfish	No limit	84 – No limit
Seatrout, spotted	10° See Special Regulation° below for Lower Laguna Madre.	15 – 25 ^f
Sharks:	1	
Atlantic sharpnose, blacktip, bonnethead	See Special	24 – No limit
allowable shark species	Regulation ^g below.	64 – No limit
prohibited species ^h	0	Catch and release only
Sheepshead	5	15 – No limit
Snapper, lane	No limit	8 – No limit
Snapper, red ⁱ	4	15 – No limit
Snapper, vermilion	No limit	10 – No limit
Snook	1	24 – 28
Tarpon	1	85 – No limit
Triggerfish, gray	20	16 – No limit
Tripletail	3	17 – No limit

^a No more than one black drum over 52 inches may be retained per person per day and counts as part of the daily bag and possession limit.

^b Red drum special regulation: During a license year, one red drum over the stated maximum length limit may be retained when affixed with a properly completed Red Drum Tag and one red drum over the stated maximum length limit may be retained when affixed with a properly completed Bonus Red Drum Tag. Any fish retained under authority of a Red Drum Tag or a Bonus Red Drum Tag may be retained in addition to the daily bag and possession limit as stated in this section.

^c Flounder special regulation: Daily bag is 5 fish except for the period Nov. 1-30 when the daily bag is 2 fish and flounder may be taken only by pole and line. Possession limit is equal to the daily bag.

^d May not take from public waters, or possess on board a boat, mullet over 12 inches during October, November, December, and January. No limits apply during other months.

^e Special Regulation: For the Lower Laguna Madre, the daily bag limit and the possession limit shall be 5 fish in all inside waters south of marker 21 located inside the area known as the Land Cut. Inside waters are all bays, inlets, outlets, passes, rivers, streams, and other bodies of water landward from the shoreline of the state along the Gulf of Mexico and contiguous to, or connected with, but not a part of, the Gulf of Mexico and within which the tide regularly rises and falls.

^f No more than one spotted seatrout over the stated maximum length may be retained per person per day and counts as part of the daily bag and possession limit.

⁹ Special Regulation: The daily bag limit is 1 fish for all allowable shark species INCLUDING Atlantic sharpnose, blacktip and bonnethead.

Prohibited shark species: Atlantic angel, Basking, Bigeye sand tiger, Bigeye sixgill, Bigeye thresher, Bignose, Caribbean reef, Caribbean sharpnose, Dusky, Galapagos, Longfin mako, Narrowtooth, Night, Sandbar, Sand tiger, Sevengill, Silky, Sixgill, Smalltail, Whale, White.

i **Special Regulation:** Red snapper may be taken using pole and line, but it is unlawful to use any kind of hook other than a circle hook when using natural bait.

Saltwater Freeze Events

When temperatures on the coast are predicted to fall below 32°F for three or more days, the TPWD executive director may close one or more of the sites listed on the website below for saltwater fishing until the threat from the freeze event is over. This NOTICE OF CLOSURE will be made available to local media including newspapers. If you have any questions about your fishing area during a freeze event, please watch your local newspaper or call the nearest TPWD Law Enforcement office (see pg. 22).

Coastal areas that may be closed to fishing during freeze conditions can be found at the following website: www.tpwd.state.tx.us/publications/annual/fish/freeze/

Shrimp Regulations

- Shrimp may be taken for personal use (bait or food). Shrimp taken for personal use may not be sold.
- A person taking or attempting to take shrimp from salt water for non-commercial purposes is required to have a valid fishing license and a saltwater fishing stamp endorsement.

Legal Sport Shrimping Devices:

- Cast Net (see pg. 37 for cast net restrictions)
- Seine (see pg. 38 for seine restrictions)
- Individual Bait-shrimp Trawl with Individual Bait Shrimp Trawl Tag (see pg. 28 and below)

Individual Bait-shrimp Trawl:

- Only one trawl per boat is allowed.
- Must have an individual bait-shrimp trawl tag in one's possession while trawling (see pg. 28).
- Must not be greater than 20 feet in width between the doors.
- Mesh size must not be smaller than 8-3/4 inches over a consecutive series of five stretched meshes.
- Boards must not be larger than 450 square inches each.

Coastal waters (all the salt waters of the state) are divided into the following groups:

- **1. Outside Water:** That part of the Gulf of Mexico extending from the shoreline seaward to nine nautical miles. May not take shrimp from outside waters during closed seasons (see pg. 52)
- **2. Inside Water:** All bays, passes, rivers, or other bodies of water landward from the shoreline along the Gulf of Mexico. In these waters, the tide rises and falls and saltwater shrimp are found or migrate. Shrimping is not permitted within any natural or man-made pass leading from the inside waters to the outside waters of the state.

3. Major Bays:

- Sabine Lake north of Cameron Causeway to south of a line marked by the Gulf Intracoastal Waterway (Sabine Neches Canal/Sabine River) between the easternmost tip of Goat Island to the westernmost tip of Stewts Island
- Trinity Bay southward from a line extending from the mouth of Double Bayou in Chambers County to Double Bayou Channel Marker 14, to Separator C-2, to Point Barrow in Chambers County
- Galveston Bay
- East Bay westward from a line extending from Frozen Point to the Gulf Intracoastal Waterway Marker 12
- Matagorda Bay westward of a line extending from a location on the mainland (where a line running immediately northwest [bearing 330 degrees] from Shellfish Marker A intersects the mainland), thence southeasterly to Shellfish Marker A located near the mainland, thence to Shellfish Marker B located near the end of Shell Island Reef, thence to the tide gauge located near the Matagorda Peninsula, and thence southeasterly [bearing 153 degrees] to the Matagorda Peninsula.

- East Matagorda Bay
- Tres Palacios Bay south of a line from Grassey Point to the mouth of Pilkington Bayou
- Espiritu Santo Bay
- Lavaca Bay southward of State Highway 35
- San Antonio Bay southward of a line from McDowell Point to Mosquito Point
- Aransas Bay
- Corpus Christi Bay exclusive of the area bounded by a line extending from the Gulf Intracoastal Waterway at the southwest point of the Dagger Island chain, along Dagger Island to the southeast tip of Ransom Island, then southeast to the westernmost point of land north of Marker 14 in the Corpus Christi Ship Channel
- All exclusive of tributary bays, bayous, inlets, lakes and rivers
- **4. Bait Bays** (includes major bays and those listed here):
 - Chocolate Bay
 - West Bay south and west of Interstate Hwy. 45 Causeway Bridge and the Gulf Intracoastal Waterway inclusive of the area south of a line extending westward from Interstate Hwy. 45 Causeway Bridge at Virginia Point, along the southern edge of Tiki Island to the northeastern tip of North Deer Island at Channel Marker 48
 - Trinity Bay northward from a line extending from the mouth of Double Bayou in Chambers County to Double Bayou Channel Marker 14, to Separator C-2, to Point Barrow in Chambers County
 - The Old Brazos River lying north of the Gulf Intracoastal Waterway in Brazoria County
 - Upper Laguna Madre
 - Baffin Bay
 - Alazan Bay
 - Barroom Bay
 - Lower Laguna Madre, including the Brownsville Ship Channel
 - The entire Gulf Intracoastal Waterway, exclusive of all tributaries
- **5. Nursery Areas:** (No Shrimping Allowed) Those coastal waters not specifically named above as Major Bays or Bait Bays are considered Nursery Areas. Includes tributary bays, bayous, inlets, lakes, and rivers that serve as significant growth and development environments for postlarval and juvenile shrimp. Does not include outside waters, major bays, or bait bays.

Bait Shrimping (Major Bays and Bait Bays)

Season	Hours	Limits
Aug. 15 - Mar. 31	30 minutes before sunrise to 30 minutes after sunset	 2 quarts/person (with heads attached) 4 quarts/boat (with heads attached) on boats taking shrimp with individual bait shrimp trawl
Apr. 1 - Aug. 14	30 minutes before sunrise to 2 p.m.	No count size restrictions

Shrimping for Purposes other than Bait (Major Bays only)

Season	Hours	Limits
Spring Open Season	30 minutes before sunrise	• 15 pounds/person/day (heads attached)
May 15 - July 15	to 2 p.m.	No count size restrictions
Fall Open Season	30 minutes before sunrise	• 15 pounds/person/day (heads attached)
Aug. 15 - Oct. 31	to 30 minutes after sunset	• Must count no more than 50 shrimp/pound
Fall Open Season	30 minutes before sunrise	• 15 pounds/person/day (heads attached)
Nov. 1 - Nov. 30	to 30 minutes after sunset	No count size restrictions

Shrimping in Outside Waters — Southern Zone

(South of a line from the Corpus Christi Fish Pass [Latitude 27° 40′ 34″] to the Mexican Border)

Location	Season	Hours	Limits
Beyond 5 nautical	Dec. 1-May 15**	Day and Night	• 100 pounds onboard/day
miles	July 16**-Nov. 30		(heads attached)
Inside 5 nautical miles	July 16**-Nov. 30	30 minutes before sunrise to 30 minutes after sunset	• 100 pounds onboard/day (heads attached)
	CLOSED TO NIGHT SHRIMPING	30 minutes after sunset to 30 minutes before sunrise	CLOSED TO NIGHT SHRIMPING
	WINTER CLOSED SEASON Dec. 1-May 15**	Day and Night	CLOSED SEASON
Inside 9* nautical miles	SUMMER CLOSED SEASON May 15**-July 15**	Day and Night	CLOSED SEASON

Shrimping in Outside Waters — Northern Zone

(North of a line from the Corpus Christi Fish Pass [Latitude 27° 40′ 34″] to the Louisiana Border)

Location	Season	Hours	Limits
Beyond 5 nautical	Dec. 1-May 15**	Day and Night	• 100 pounds onboard/day
miles	July 16**-Nov. 30		(heads attached)
Inside 5 nautical	Feb. 16-May 15**	30 minutes before sunrise	• 100 pounds onboard/day
miles	July 16**-Nov. 30	to 30 minutes after sunset	(heads attached)
	CLOSED TO NIGHT	30 minutes after sunset to	CLOSED TO NIGHT
	SHRIMPING	30 minutes before sunrise	SHRIMPING
	WINTER CLOSED	Day and Night	CLOSED SEASON
	SEASON		
	Dec. 1-Feb. 15		
Inside 9*	SUMMER CLOSED	Day and Night	CLOSED SEASON
nautical miles	SEASON		
	May 15**-July 15**		

***SPECIAL NOTICE:** The federal government may close the Exclusive Economic Zone off Texas (9-200 nautical miles) at the same time Texas waters are closed. For further information call the National Marine Fisheries Service at (727) 824-5305.

****SPECIAL NOTICE:** These dates may be changed by the department providing 72 hours public notice on new closing dates and 24 hours public notice on new opening dates.

Special County Restrictions

Nueces: It is unlawful for any person to take or attempt to take shrimp with a trawl in the Laguna Madre north of a line starting on the mainland at the most northeasterly point on the north side of the entrance to Whiteley Channel then proceeding in a straight line to the north end of Pita Island; then continuing on a line to the southernmost point on the westerly most spoil island bordering the north side of the New Humble Channel (commonly referred to as Hap's Channel); then continuing on a line along the north edge of the New Humble Channel (commonly referred to as Hap's Channel) to its junction with the Gulf Intracoastal Waterway; then continuing on a straight line to the Nueces/Kleberg County line marker on Padre Island.

Crab and Ghost Shrimp Regulations

NOTE: It is unlawful to place, fish, or leave a crab trap or crab trap component in the coastal waters of the state from Feb. 15-24, 2013.

- Crabs may be taken for personal use (bait or food). Crabs taken with recreational license for personal use **may not be sold**.
- There are no public salt waters, seasons, or times closed to the taking and retaining of crabs and ghost shrimp, **EXCEPT** as provided in this guide.
- It is lawful to take, attempt to take, or possess crabs and ghost shrimp by means, in numbers, and of sizes **ONLY** as described below.
- A person taking or attempting to take crabs or ghost shrimp from salt water for noncommercial purposes is required to have a valid fishing license and a saltwater fishing stamp endorsement.

Bag, Possession and Length Limits

Species	Daily Bag	Possession	Minimum Length
Blue crab ^a	No limit	No limit	5 inches (Measured across the widest point of the body from tip of spine to tip of spine.) See pg. 45.
Stone crab ^b (right claw only)	No limit	No limit	2-1/2 inches claw (Measured from the tip of claw to first joint behind the immovable claw.) See pg. 45.
Ghost shrimp	20	20 per person	None

- ^a Except that not more than 5% by number, of undersized blue crabs may be possessed for bait purposes only and must be placed in a separate container.
 - May not possess egg-bearing (sponge) crabs.
 - May not possess a female crab that has its abdominal apron removed.
- b Only the right claw may be retained or possessed. The body of the stone crab must be immediately returned to the water from which it was taken.

Legal Devices and Restrictions

Crab Line: A baited line with no hook attached.

· No restrictions.

Umbrella Net (sometimes called crab net): A non-metallic mesh net that is suspended horizontally in the water by multiple lines attached to a rigid frame.

- May be used to take crabs and NONGAME fish only.
- May not have within the frame an area that exceeds 16 square feet.

Folding Panel Traps:

- Only crabs may be taken.
- Overall surface area (including panels) may not exceed 16 square feet.

Crab Traps:

- Only six crab traps at a time may be fished for non-commercial purposes.
- May only remove crab traps from the water or remove crabs from crab traps during the period from 30 minutes before sunrise to 30 minutes after sunset.
- <u>Tag Requirements</u>: Must be used with a valid GEAR TAG, valid for 10 days (see pg. 36) and attached within six inches of the buoy or pier to which the trap is tied.
- Construction and Design Restrictions:
 - May not exceed 18 cubic feet.
 - Must be equipped with at least two escape vents in each crab-retaining chamber and located on the outside trap walls.
 - Escape vents must be at least 2-3/8 inches in diameter.
 - Must be marked with a white floating buoy not less than 6 inches in height, 6 inches in length, and 6 inches in width, bearing a 2-inch wide center stripe of contrasting color, attached to the crab trap.
 - Buoys or floats may not be made of plastic bottle(s) of any color or size.
 - Must be equipped with a degradable panel. A trap is considered to have a degradable panel if one of the following methods is used in construction of the trap:
 - the trap lid tie-down strap is secured to the trap at one end by a simple loop of untreated jute twine (comparable to Lehigh brand #530), sisal twine (comparable to Lehigh brand #390) or untreated steel wire with a diameter of 20 gauge or smaller. The trap lid must be secured so that when the twine or wire degrades, the lid will no longer be securely closed; or
 - the trap contains at least one sidewall, not including the bottom panel, with a
 rectangular opening no smaller in either dimension than 3 inches by 6 inches. Any
 obstruction placed in this opening may not be secured in any manner EXCEPT it may
 be laced, sewn, or otherwise obstructed by a single length of untreated jute twine
 (comparable to Lehigh brand #530), sisal twine (comparable to Lehigh brand #390)
 or untreated steel wire with a diameter of 20 gauge or smaller knotted only at each
 end and not tied or looped more than once around a single mesh bar. When the twine
 or wire degrades, the opening in the sidewall of the trap will no longer be obstructed;
 or
 - the obstruction may be loosely hinged at the bottom of the opening by no more than two untreated steel hog rings and secured at the top of the obstruction in no more than one place by a single length of untreated jute twine (comparable to Lehigh brand #530), sisal twine (comparable to Lehigh brand #390) or untreated steel wire with a diameter of 20 gauge or smaller. When the twine or wire degrades, the obstruction will hinge downward and the opening in the sidewall of the trap will no longer be obstructed.

Placement and Location Restrictions:

- May not place a crab trap or portion thereof closer than 100 feet from any other crab trap, EXCEPT when traps are secured to a pier or dock.
- May not fish a crab trap in public fresh waters.
- May not fish a crab trap within 200 feet of a marked navigable channel in Aransas County; and in the water area of Aransas Bay within one-half mile of a line from Hail Point on the Lamar Peninsula, then direct to the eastern end of Goose Island, then along the southern shore of Goose Island, then along the eastern shoreline of the Live Oak Peninsula past the town of Fulton, past Nine Mile Point, past the town of Rockport to a point at the east end of Talley Island, including that part of Copano Bay within 1,000 feet of the causeway between Lamar Peninsula and Live Oak Peninsula.
- May not possess, use, or place more than three crab traps in waters north and west of Hwy. 146 where it crosses the Houston Ship Channel in Harris County.
- May not use or place more than three crab traps in public waters of the San Bernard River north of a line marked by the boat access channel at Bernard Acres.
- It is unlawful to place any type of trap within the area in Cedar Bayou between a department sign erected where Mesquite Bay flows into Cedar Bayou and the department sign erected near the point where the pass empties into the Gulf of Mexico.

Other Devices:

- Devices legally used for taking of fresh or saltwater fish or shrimp may be used to take crab
 if operated in places and at times authorized by a proclamation of the Parks and Wildlife
 Commission or the Parks and Wildlife Code.
- See applicable pages in this guide to determine authorized uses, places, and times for other legal devices.

Sand Pumps: A self-contained, hand-held, hand-operated suction device used to remove and capture Callianassid ghost shrimp.

- · May only be manually operated.
- · May not be used for commercial purposes.

Oyster Regulations

- Oysters may be taken for personal use (food). Oysters taken with recreational license for personal use **may not be sold**.
- A person taking or attempting to take oysters is required to have a valid fishing license and a saltwater stamp endorsement.
- Persons fishing with tongs or a dredge must hold a sport oyster boat license.
- Oysters may be taken only from waters approved by the **Texas Department of State Health Services. For more information call (800) 685-0361.**
- Oysters may not be taken from marked private leases, except by permission of the lessee.
- **Seasons:** November 1 through April 30, sunrise to sunset, coastwide.

· Length and Possession Limits:

- Oysters must be 3 inches or larger as measured by the greatest length of the shell.
- Oysters 3/4 inch to 3 inches must be culled and returned to the reef from which taken.
- Oysters 3/4 inch to 3 inches may not make up more than 15% by number of oysters in possession.
- No more than two sacks of legal oysters may be possessed per person. A sack is defined as 110 pounds of oysters including the sack.

· Devices:

- Oysters may be taken by hand, with tongs, or by oyster dredge.
- Oyster dredges may not be more than 14 inches in width.

Other Aquatic Life (Fresh and Salt Waters)

Aquatic life, except threatened and endangered species, not addressed in this guide may be taken
only by hand or with the devices defined as lawful for taking fish, crabs, oysters, or shrimp in
places and at times as provided in this guide.

- In public fresh waters, a fishing license and freshwater fishing stamp endorsement is required to take mussels, clams, crayfish, and other aquatic life for personal use. In salt water, a saltwater fishing stamp endorsement is required with the fishing license.
- A hunting license is required to hunt non-protected turtles and frogs (see pgs. 29 and 76).
- No more than 25 pounds of whole mussels and clams, or 12 pounds of mussel and clam shells may be taken per day for personal use only.
- Clams, Mussels and Other Molluscan Shellfish taken from public salt waters may be taken only from waters approved by the Texas Department of State Health Services (TDSHS). (Maps identifying approved areas may be obtained from the TDSHS, Seafood and Aquatic Life Group (512) 834-6757. Additional information concerning area closures may be obtained 24 hours a day, 7 days a week by calling (800) 685-0361.
- Consumption of Clams and Mussels taken from public fresh waters is prohibited by the TDSHS.
- Mussels and clams may only be taken by hand.
- Freshwater mussels of the following species may be taken only when they will not pass through a ring with an inside diameter (I.D.) specified for that species.

Species	Ring I.D. in inches
Washboard	4.00
Threeridges and roundlakes	2.75
Mapleleafs and pimplebacks	2.75
Tampico pearlymussel	2.75
Bleufer	2.75
All Other Species of Freshwater Mussels	2.50

- More information on harvesting freshwater mussels and clams, including areas closed to harvest, can be obtained by calling TPWD in Austin at (512) 389-4444.
- It is unlawful to take more than 15 live univalve snails during a day which include no more than two each of the following snails: lightning whelk, horse conch, Florida fighting conch, pear whelk, banded tulip, or Florida rocksnail.
- It is unlawful to take or kill shell-bearing mollusks, hermit crabs, starfish, or sea urchins from Nov. 1 through Apr. 30 within the following boundary: the bay and pass sides of South Padre Island from the east end of the north jetty at Brazos Santiago Pass to the west end of West Marisol Drive in the town of South Padre Island, out 1,000 yards from the mean high-tide line, and bounded to the south by the centerline of the Brazos Santiago Pass.

Fish Consumption Bans and Advisories

Fish and shellfish can be a source of high-quality protein in your diet. Fish and shellfish, however, can accumulate contaminants from the waters in which they live. The **Texas Department of State Health Services (TDSHS)** monitors fish in the state for the presence of environmental contaminants and alerts the public through bans and advisories when a threat to human health may occur from the consumption of contaminated fish.

In waters with consumption bans, possession and consumption of fish and/or shellfish is prohibited. Catch-and-release fishing from these areas is allowed. A consumption advisory is a recommendation to limit consumption to specified quantities, species, and sizes of fish. For additional information, a listing of all consumption bans and advisories, or a listing of areas tested where no bans or advisories were issued, call the **TDSHS at (800) 685-0361 (shellfish) or (512) 834-6757 (fish)** or visit: www.dshs.state.tx.us/seafood

Boater Education

Anyone born on or after September 1, 1993 MUST complete an approved boater education course before operating in public water a vessel of more than 15 horsepower, a windblown vessel of more than 14 feet in length, or a personal watercraft, unless there is another person on board who is 18 years of age or older and who is legally qualified to operate the vessel or personal watercraft.

For course information, please call TPWD toll-free at **(800) 792-1112** (menu 6) or call **(512) 389-4999** or consult the TPWD Boater Education section at: www.tpwd.state.tx.us/boating/education

Boating Regulations and Safe Boating Tips

Each year, over 90 percent of all sportsmen who die in the water were not wearing a life jacket. **WEAR YOUR LIFE JACKET!** The life you save may be your own.

If you use a boat:

- STATE LAW REQUIRES a wearable-type life jacket (Types I, II, or III) for each person on board. Life jackets must be U.S. Coast Guard approved.
- Children under 13 years of age **must wear** a wearable personal flotation device on a vessel under 26 ft. in length while underway. It is recommended that non-swimmers always wear a life jacket on the water. In addition, a Type IV throwable-type life jacket is required on boats 16 feet in length and longer.
- **STATE LAW PROHIBITS** intoxicated persons (.08% BAC) from operating a boat.
- **CHECK THE WEATHER** and give a "float plan" to a friend before departing.
- See the Texas Water Safety Act Digest available on the TPWD website for a detailed summary of boating regulations.



Scan above for safe boating tips

HELLO INVASIVE SPECIES. GOODBYE TEXAS LAKES.

Texas' waterways are under attack by invasive species that push aside native plants and animals, throwing aquatic ecosystems out of whack. Invasive plants like giant salvinia can double in size in a week and block recreational access. And species like zebra mussels can hinder water recreation, damage your boat and affect our water supply.

Don't be a carrier. Prevent the spread of invasive species by following 3 steps EVERY time you leave the water:

- 1. CLEAN. Inspect your boat, trailer and gear and remove all plant material, mud and foreign objects.
- 2. DRAIN. Before leaving the lake, remove all water from the boat, including the motor, bilge, livewells and bait buckets.
- **3. DRY.** Open all compartments and allow the boat and trailer to dry for a week or more before entering another body of water. If you can't dry the boat and trailer for at least a week, wash them with high-pressure, hot soapy water instead.

And remember, never release plants, fish or animals into a body of water unless they came out of that body of water. Failure to remove and dispose of any harmful aquatic plant on a vessel, watercraft, trailer, motor vehicle, or other device used to transport or launch a vessel or watercraft can result in a fine of up to \$500.

Learn more at www.texasinvasives.org. For a list of harmful and potentially harmful aquatic species, visit www.tpwd.state.tx.us/invasives

GOOD FISHING DEPENDS ON CLEAN WATER. Algae blooms affect fishing spots, creating "dead zones" where no aquatic life can survive. The cause is usually pollution from fertilizers, septic systems, animal waste, and sewage treatment plants. Everyone can do something to help. Supporting water quality protection supports great fishing! Learn more at: www.epa.gov/nutrientpollution/





Reward Hotline (800) 792-4263

You can make a difference by reporting poaching, pollution and dumping, arson in state parks and intoxicated boaters! Up to \$1,000 may be paid for information leading to arrest and conviction of a person for a violation of our state's wildlife and fisheries laws, as well as for certain laws related to environmental crime, arson and intoxicated boaters.

Operation Game Thief is privately funded. Please consider supporting efforts to protect our precious natural resources and keep our waterways safe by sending your tax deductible donation to Operation Game Thief, or by becoming an Operation Game Thief member.

Please visit www.ogttx.com for membership information. Donations can be sent to Texas Parks and Wildlife Department, 4200 Smith School Road, Austin, Texas 78744, or you may also call (512) 389-4381 to make a donation by credit card.



Scan to go to: www.oattx.com



Texas Commercial Fishing Guide

EFFECTIVE SEPT. 1, 2012 THROUGH AUG. 31, 2013

Information in this guide may change due to Legislative or Commission action.

IMPORTANT: See Important Notices, Page 2



You can make a difference by reporting

poaching, pollution and dumping, arson in state parks, and intoxicated boaters! Up to \$1,000 may be paid for information leading to arrest and conviction of a person for a violation of our state's wildlife and fisheries laws, as well as for certain laws related to environmental crime, arson, and intoxicated boaters.



Reward Hotline (800) 792-GAME

Operation Game Thief is privately funded. Please consider supporting efforts to protect our precious natural resources and keep our waterways safe by sending your tax deductible donation to Operation Game Thief, or by becoming an Operation Game Thief Member. Please visit www.ogttx.com for membership information. Donations can be sent to Texas Parks and Wildlife Department, 4200 Smith School Road, Austin, Texas 78744, or you may also call (512) 389-8801 to make a donation by credit card.

A GUIDE TO TEXAS COMMERCIAL FISHING INDUSTRY REGULATIONS

Commercial fishing is any activity involving taking or handling fresh or saltwater aquatic products for pay or for the purpose of barter, sale or exchange.

This publication is a summary of regulations for the commercial fishing industry in Texas and is designed as a guide only. Regulations concerning sport fishing are contained in the *Texas Parks and Wildlife Outdoor Annual* which is available free of charge from Texas Parks and Wildlife Department (TPWD) offices and from bait, tackle and sporting goods dealers where fishing licenses are sold.

More detailed information concerning commercial fishing industry regulations can be obtained from TPWD game wardens or any law enforcement office of TPWD.

IMPORTANT NOTICES	2
OFFSHORE AQUACULTURE REGULATIONS	5
GENERAL REGULATIONS	5
Civil Restitution	5
Possession of Prohibited Fishing Devices	5
Definitions	6
Potentially Harmful Exotic Fish, Shellfish and Aquatic Plants	
LICENSE REQUIREMENTS	
Recreational License Requirements for Commercial Fishermen	
Shrimp, Crab, Finfish and Oyster License Management	
General Licenses	
Bait Dealers' Licenses	10
Other Business Licenses	
Boat Licenses	
Tags	
Permit to Sell Nongame Fish Taken From Public Fresh Water	13
PURCHASE OF AQUATIC PRODUCTS FOR RESALE	
SHIPPING REGULATIONS	
Aquatic Product Transportation Invoices	
Interstate Transportation	
Containers	
Licenses	
RECORDS	15
Commercial Harvest Reports	
MARKING OF VEHICLES	
IMPORTATION REGULATIONS	
Importation of Commercially Protected Fish	
FRESHWATER/SALTWATER BOUNDARY	17
FISH	18
General Regulations	
Prohibited Acts in all Public Waters	
Sale of Fish – Fresh Water	
Sale of Fish – Salt Water	19
Texas State Waters – Federal Waters	
Individual Fishing Quota (IFQ) for Red Snapper	19
Total Allowable Catch (TAC) for Gulf Menhaden	
Padre Island National Seashore – Special Regulations	
How to Measure Fish and Crabs	
Commercial Bag, Possession and Length Limits	
Freshwater Devices, Means and Methods	
·	
SHRIMP	
General Regulations	
Display Boat Numbers Method of Net Measurement	25 25
Special Regulations (Bay and Bait Shrimping)	25
Waters Defined	25
Map of Gulf Shrimp Fishery Management Zones	26
Outside Waters	
Inside Waters	30
BRD and TED Illustrations	
CRABS	37
OYSTERS	40
MUSSELS AND CLAMS	
SEA TURTLES AND OTHER AQUATIC LIFE	40
CRIMINAL PENALTIES AND CIVIL VALUE RECOVERY	41

IMPORTANT NOTICES

NOTICES BY TPWD

- A Harvester/Shell Recovery Tag
 - a. The tag must be affixed to the outside of each sack of ovsters at the time of harvest, in the location of harvest, contain information required by the Department of State Health Services under the National Shellfish Sanitation Program, and remain affixed during transportation of the oysters to a dealer.
 - b. The appropriate Harvester/Shell Recovery Tag (green or white) must be affixed to the sack regardless of the season or whether the requirements of 25 TAC §241.57 (relating to Molluscan Shellfish Harvesting and Handling) apply.
- All commercial shipments of aquatic products must be accompanied by an invoice and containers must be labeled. (See Shipping Regulations page 14.)
- 3. The Shipper and Receiver of commercial shipments of aquatic products must keep the shipping invoices on file as a record for one year from the date of shipment. (See RECORDS page 15.)
- Consumption of Clams, Mussels, and Other Molluscan Shellfish taken from public **fresh waters** is prohibited by the Texas Department of State Health Services.
- Clams, Mussels, Oysters, and Other Molluscan Shellfish taken from public salt waters may be taken only from waters approved by the Texas Department of State Health Services. (Maps identifying approved areas may be obtained from the Texas Department of State Health Services, Seafood Safety Division (512) 834-6757. Additional information concerning area closures may be obtained 24 hours a day, 7 days a week by calling (800) 685-0361.)

RETENTION BANS ON FINFISH AND SHELLFISH

By order of the Texas Department of State Health Services (TDSHS) retention bans on finfish and shellfish are in effect in the following areas:

1. The area of Lavaca Bay inshore of a line beginning at the last point of land at the northeastern approach of the Lavaca Bay Causeway, then in a southwest direction to Aquatic Life Marker A to Aquatic Life Marker B to Channel Marker #12, then in a southeastern direction to Aquatic Life Marker C to

- Aguatic Life Marker D to Aguatic Life Marker E to Channel Marker #74. then in a northeastern direction to Aquatic Life Marker F to the southernmost point of land on the spoil island east of the ship channel, is **closed** to the **retention** of **finfish** and **crabs**. (Catch and release of finfish and crabs is lawful. This closure is due to mercury contamination.)
- Echo Lake in Tarrant County is declared a prohibited area for the taking of all species of aquatic life. This closure is due to elevated levels of polychlorinated biphenyls (PCBs) found in fish samples.
- c) The Donna Irrigation System in 3. Hidalgo County is declared a prohibited area for the taking of all species of aquatic life. This closure is due to elevated levels of polychlorinated biphenyls (PCBs) found in fish samples.

CONSUMPTION ADVISORIES

TDSHS recommends limiting or avoiding consumption of certain fish in these areas as follows:

- Gulf of Mexico: All Texas Coastal Waters. 1.
 - Chemical of Concern: Mercury
 - King mackerel greater than 43 inches in total length should not be consumed.
 - For king mackerel 37 to 43 inches in total length: Adults should limit consumption to one 8-ounce meal per week. Women of child-bearing age and children should limit consumption to one 8-ounce meal per
 - **King mackerel** less than 37 inches in total length are safe for unrestricted consumption.
- 2. Galveston Bay including Chocolate Bay, East Bay, West Bay, Trinity Bay and contiquous waters.
 - · Chemicals of Concern: Dioxin and polychlorinated biphenyls (PCBs)
 - For all catfish species and spotted seatrout, adults should limit consumption to one 8-ounce meal per month. Children under 12 and women who are nursing, pregnant, or who may become pregnant should not consume catfish or spotted seatrout from these waters.
- Houston Ship Channel upstream of the Lynchburg Ferry crossing and all contiquous water including the San Jacinto River below U.S. Highway 90 bridge.
 - · Chemicals of Concern: Dioxin, organo-

- chlorine pesticides, and polychlorinated biphenyls (PCBs).
- For all species of fish, adults should limit consumption to one 8-ounce meal per month. Children under 12 and women who are nursing, pregnant or may become pregnant should not consume any fish from these waters.
- Houston Ship Channel and all contiguous waters including Upper Galveston Bay north of a line drawn from Red Bluff Point to Five Mile Cut marker to Houston Point.
 - · Chemical of Concern: Dioxin
 - For blue crabs, adults should limit consumption to no more than one 8-ounce meal per month. Children under 12 and women who are nursing, pregnant, or may become pregnant should not consume blue crabs from this area.
- 5. **Sabine Lake** and contiguous Texas waters in Jefferson and Orange counties.
 - Chemical of Concern: Polychlorinated biphenyls (PCBs)
 - For gafftopsail catfish, adults should limit consumption to three 8-ounce meals per month. Children under 12 and women who are pregnant, nursing, or may become pregnant should limit consumption to one 4-ounce meal per month.
- 6. B.A. Steinhagen Lake in Jasper and Tyler counties; Big Cypress Creek in Marion County; Caddo Lake in Harrison and Marion counties; Sam Rayburn Reservoir in Angelina, Jasper, Nacogdoches, Sabine and San Augustine counties; and Toledo Bend Reservoir in Newton, Panola, Sabine and Shelby counties.
 - · Chemical of Concern: Mercury
 - All Locations: For largemouth bass and freshwater drum, adults should limit consumption to two 8-ounce meals per month, and children under 12 should limit consumption to two 4-ounce meals per month.
 - For B.A. Steinhagen Reservoir: For white bass or hybrid striped bass, adults should limit consumption to one 8-ounce meal per month, and children under 12 should limit consumption to one 4-ounce meal per month. Women who are pregnant or nursing should not consume white bass or hybrid striped bass from this lake.
- 7. Clear Lake and Hills Lakes in Panola County.
 - Chemical of Concern: Mercury
 - · For largemouth bass and freshwa-

- ter drum in both locations, and for bowfin in Clear Lake, adults should limit consumption to two 8-ounce meals per month, and children under 12 should limit consumption to two 4-ounce meals per month. Women of childbearing age, who are or might become pregnant, or who are nursing should not consume the indicated species from these lakes.
- 8. Lake Daingerfield in Morris County and Lake Ratcliff in Houston County.
 - Chemical of Concern: Mercury
 - For largemouth bass, adults should limit consumption to two 8-ounce meals per month, and children under 12 should limit consumption to two 4-ounce meals per month.
- Lake Kimball in Hardin and Tyler counties and Lake Pruitt (Black Cypress Creek) in Cass County.
 - Chemical of Concern: Mercury
 - For all species of fish, adults should limit consumption to two 8-ounce meals per month, and children under 12 should limit consumption to two 4-ounce meals per month.
- 10. Lone Star Lake (also known as Ellison Creek Reservoir) in Morris County.
 - Chemical of Concern: Polychlorinated biphenyls (PCBs)
 - Persons should not consume any species of fish from this reservoir.
- 11. Lake Madisonville in Madison County.
 - · Chemical of Concern: Mercury
 - For largemouth bass, adults should limit consumption to two 8-ounce meals per month, and children under should limit consumption to two 4-ounce meals per month. Women who are nursing, pregnant or who may become pregnant should not consume largemouth bass from this lake.
- 12. **Neches River** and all contiguous waters from State Highway 7 bridge west of Lufkin downstream to the US 90 bridge near Evadale in Angelina, Hardin, Houston, Jasper, Polk, Trinity and Tyler counties.
 - · Chemical of Concern: Mercury
 - For flathead catfish, freshwater drum, gar, largemouth bass, spotted bass and white bass, adults should limit consumption to two 8-ounce meals per month. Children under 12 should limit their consumption of these same fish to two 4-ounce meals per month. Women who are nursing, pregnant or who may become pregnant should not

- consume the above species from this stretch of the Neches River.
- 13. **Village Creek** upstream of Neches River in Hardin County.
 - Chemical of Concern: Mercury
 - For crappie, gar, and largemouth bass, adults should limit consumption to two 8-ounce meals per month. Children under 12 should limit consumption of crappie, gar, and largemouth bass to two 4-ounce meals per month. Women who are nursing, pregnant, or who may become pregnant should not consume crappie, gar, and largemouth bass from Village Creek.
- 14. **Clear Creek** upstream and west of Clear Lake in Brazoria, Fort Bend, Galveston and Harris counties.
 - Chemical of Concern: Polychlorinated biphenyls (PCBs)
 - Persons should not consume any species of fish from these waters.
- 15. Lake Isabell in Harris County.
 - Chemical of Concern: Mercury
 - For largemouth bass, adults should limit consumption to two 8-ounce meals per month. Children under 12 should limit consumption to two 4-ounce meals per month. Women who are nursing, pregnant or who may become pregnant should not consume largemouth bass from this lake.
- 16. Lake Worth in Tarrant County.
 - Chemicals of Concern: Polychlorinated biphenyls (PCBs), aldrin, dieldrin
 - Persons should not consume blue catfish, channel catfish or smallmouth buffalo from these waters.
- 17. **Fosdic Lake** (also known as **Oakland Lake**) in Tarrant County.
 - Chemicals of Concern: Polychlorinated biphenyls (PCBs)
 - For common carp, adults should limit consumption to two 8-ounce meals per month. Children under 12 should limit consumption to two 4-ounce meals per month. Women who are of childbearing age, who are or who might become pregnant, or who are nursing, should not consume common carp from the lake.
- 18. Mountain Creek Lake in Dallas County.
 - Chemicals of Concern: Polychlorinated biphenyls (PCBs) and dioxins
 - Persons should not consume any species of fish from these waters.
- 19. Clear Fork of Trinity River from Benbrook Reservoir dam and West Fork from Lake Worth dam, including main stem of the Trinity downstream to

- US 287 bridge. Portions of Anderson, Dallas, Ellis, Freestone, Henderson, Kaufman, Navarro and Tarrant counties.
- Chemicals of Concern: Polychlorinated biphenyls (PCBs) and dioxins
 - Persons should not consume any species of fish from these waters.
- 20. Arroyo Colorado, Llano Grande Lake, and the Main Floodway upstream of the Port of Harlingen in Cameron and Hidalgo counties.
 - Chemicals of Concern: Mercury, DDE, and polychlorinated biphenyls (PCBs)
 - Persons should not consume longnose gar and smallmouth buffalo from these waters.
- 21. **Lower Leon Creek** from the Old US 90 bridge downstream to the Loop 410 bridge in San Antonio, Bexar County.
 - Chemical of Concern: Polychlorinated biphenyls (PCBs)
 - Persons should not consume any species of fish from these waters.
- 22. Canyon Lake in Comal County.
 - Chemical of Concern: Mercury
 - For striped bass and longnose gar, adults should limit consumption to two, 8-ounce meals per month. Children under 12 should limit consumption to two 4-ounce meals per month. Women who are of childbearing age, who are or who might become pregnant, or who are nursing, should not consume striped bass or longnose gar from Canyon Lake.
- 23. Lake Alan Henry in Garza and Kent counties.
 - Chemical of Concern: Mercury
 - For blue catfish, flathead catfish, crappie, largemouth bass and spotted bass, adults should limit consumption to two 8-ounce meals per month. Children under 12 and women of childbearing age who are or might become pregnant, or who are nursing, should not consume any of the indicated species from Lake Alan Henry.
- 24. Lake Meredith in Hutchinson, Moore and Potter counties.
 - Chemical of Concern: Mercury
 - For walleye, adults should limit consumption to two 8-ounce meals per month, and children under 12 should limit consumption to two 4-ounce meals per month.

Note: Additional information concerning Texas Department of State Health Services closures or advisories may be obtained by calling (800) 685-0361 (shellfish) or (512) 834-6757 (other advisories) or visiting: www.dshs.state.tx.us/seafood

OFFSHORE AQUACULTURE REGULATIONS

The Texas Parks and Wildlife Department adopted rules that prescribe the procedures and conditions for operating an offshore aquaculture facility in Texas waters, and implement the department's responsibilities under Agriculture Code, Chapter 134 by providing protection for marine resources in the wild, including endangered species. TPWD's responsibility is to protect the health and viability of native populations of fish, shellfish, and aquatic life in state waters, including endangered species. In general, the new rules prescribe the conditions under which marine species may be introduced into an offshore aguaculture facility without damaging surrounding water and marine resources.

The regulation of offshore aquaculture involves both state and federal jurisdictions. With respect to state agencies, the Texas Department of Agriculture (TDA) is the primary agency responsible for regulating aquaculture, the Texas Commission on Environmental Quality (TCEQ) has primary responsibility for establishing and enforcing

water quality standards, the Texas General Land Office (GLO) is responsible for managing state-owned submerged lands, the Texas Animal Health Commission (TAHC) is responsible for management of animal disease necessary to protect agriculture, and the Texas Department of State Health Services (TDSHS) is the primary agency for protecting human health and safety, including seafood safety. The United States Army Corps of Engineers (COE) and the United States Coast Guard (USCG) are responsible for establishing maritime navigation standards and the identification, marking, and mitigation of navigational hazards.

The intent of this rulemaking is that individuals applying to the various agencies for their necessary permissions be able to do so simultaneously so that the many needed reviews, inspections and other activities can be accomplished in the minimum amount of time. However, the rule also specifies that all of these other permissions be obtained before the permit is approved by TPWD. For more information, call Robert Adami at (361) 939-7784.

GENERAL REGULATIONS

These rules also apply to fish, shrimp, crabs or other aquatic life caught in the Exclusive Economic Zone and landed in Texas.

IMPORTANT NOTICE: A person who seeks reinstatement of license privileges following license revocation or denial must apply for license privilege reinstatement and pay a \$100 application fee.

CIVIL RESTITUTION

When a Texas Game Warden encounters a violation of hunting and fishing regulations, there will be a criminal complaint filed in either a justice court or a county court. Fines for such violations are assessed by the presiding judge hearing the case. In addition to assessed fines that may be associated with a criminal complaint, violators are also liable to civil restitution for the loss of or damage to wildlife resources that have resulted from the violation. Civil restitution will be assessed following each violation and each violator will receive an invoice for this restitution from the department. Failure to pay the civil recovery value will result in the department's refusal to issue any license, tag or permit in the violator's name until restitution is made. An individual who hunts or fishes after such a refusal commits a Class A misdemeanor which is punishable by a fine not less than \$500 or more

than \$4,000; punishment in jail not to exceed one year; or both fine and confinement. For questions concerning civil restitution call (512) 389-4630.

Texas residents 17 years of age or older while fishing, hunting or trapping MUST have on their person a driver's license or personal identification certificate issued by the Department of Public Safety. Non-residents must have similar documents issued by the agency of the state or country of which the person is a resident that is authorized to issue driver's licenses or personal identification certificates.

POSSESSION OF PROHIBITED FISHING DEVICES

It is unlawful to possess a device designed to catch fish or other aquatic life in or on the public water of this state where the use of the device is prohibited.

In coastal waters, a prohibited device may be possessed on board a vessel if the vessel is in port or in a marked channel going directly to or from an area in this state where the use of the device is permitted.

Gill nets, trammel nets, strike nets and seines (other than minnow seines) may not be possessed within 500 yards of any public coastal waters.

DEFINITIONS

Aquaculture: The business of producing and selling cultured species raised in private facilities.

Aquatic Product: Any live or dead uncooked, fresh or frozen aquatic animal life.

Artificial Lure: Any lure (including flies) with hook or hooks attached that is man-made and is used as a bait while fishing.

Bait: Something used to lure any wildlife resource. It is unlawful to use gamefish or any part thereof as bait.

Bycatch Reduction Device (BRD): A device installed in the cod end (tail bag) of a shrimp trawl for the purpose of excluding finfish from the net. NOTE: BRDs are required in certain trawls.

Cast Net: A net which can be thrown or cast to drop over an area.

Charter Vessel: A vessel less than 100 gross tons that meets the requirements of the U.S. Coast Guard to carry six or fewer passengers for hire and that carries a passenger for hire at any time during the calendar year. A charter vessel with a commercial permit is considered to be operating as a charter vessel when it carries a passenger who pays a fee or when there are more then three persons aboard, including operator and crew.

Circle Hook: A hook originally designed and manufactured so that the point of the hook is turned perpendicularly back toward the shank of the hook to form a generally circular or oval shape.

Community Fishing Lake: All public impoundments 75 acres or smaller located totally within an incorporated city limits or a public park, and all impoundments of any size lying totally within the boundaries of a state park. For a list of community fishing lakes in your area, call (800) 792-1112 or visit www.tpwd. state.tx.us/fishboat/fish/recreational/lakes/cfl.phtml.

Crab Line: A baited line with no hook or pole attached.

Crab Measurement: Blue crabs are measured across the widest point of the body from tip of spine to tip of spine. Stone crab claws are measured by the propodus length which is that distance from the tip of the immovable claw finger to the first joint behind the claw.

Daily Bag Limit: The quantity of a species that may be taken in one day.

Day: A 24-hour period of time that begins at midnight and ends the following midnight.

Fishing: Taking or attempting to take fish, shrimp, crabs, oysters, clams, mussels or any other aquatic life by any means.

Fishing Guide: A person who, for compensation, accompanies, assists, or transports a person or persons engaged in fishing in the waters of this state.

Fishing Guide Deck Hand: A person in the employ of a fishing guide who assists in operating a boat for compensation to accompany or to transport a person or persons engaged in fishing in the water of this state.

Gaff: Any hand-held pole with a hook attached.

Game Fish (includes hybrids or subspecies of fish on this list):

- Bass, Guadalupe
- Bass, largemouth
- Bass, smallmouth
- Bass, spotted
- Bass, stripedBass, white
- DdSS, WIIILE
- Bass, yellow
- Catfish, blue
- Catfish, channel
- Catfish, flathead
- Cobia
- Crappie, black
- Crappie, white
- Drum, red
- Mackerel, kingMackerel, Spanish

- · Marlin, blue
- · Marlin, white
- Pickerel
- Sailfish
- Sauger
- Seatrout, spotted
- Sharks
- Snook
- · Spearfish, longbill
- · Swordfish, broadbill
- Tarpon
- Tripletail
- Trout, brown
- Trout, rainbow
- Wahoo
- Walleye

Gear Tag: A tag constructed of material as durable as the device to which it is attached. The gear tag must be clearly legible and show the name and address of the person using the device and except for saltwater trotlines and crab traps, the date the device is set out.

Gig: Any hand-held shaft with single or multiple points, barbed or barbless.

Harvester/Shell Recovery Tag: An identifying marker that must be affixed to the outside of each sack of oysters at the time of harvest, in the location of harvest, contain information required by the Department of State Health Services under the National Shellfish Sanitation Program, and remain affixed during transportation of the oysters to a dealer.

Headboat: A vessel that holds a valid Certificate of Inspection issued by the U.S. Coast Guard to carry passengers for hire. A headboat with a commercial vessel permit is considered to be operating as a headboat when it carries a passenger who pays a fee or, in the case of persons aboard fishing for or possessing coastal migratory fish or Gulf reef fish, when there are more than three persons aboard, including operator and crew.

Individual Fishing Quota (IFQ): A form of limited access that assigns a fixed share of the total allowable catch to each user of the resource.

Jug Line (fresh water): A fishing line with five or less hooks tied to a free-floating device.

Lawful Archery Equipment: Longbow, recurved bow, compound bow and crossbow.

Mussels and Clams: Includes all freshwater and marine bivalve mollusks except oysters.

• Freshwater mussels - bivalve mollusks of the family Unionidae.

Natural Bait: A whole or cut-up portion of a fish or shellfish or a whole or cut-up portion of plant material in its natural state, provided that none of these may be altered beyond cutting into portions.

Nongame Fish: All species not listed as game fish except endangered or threatened fish which are defined and regulated under separate rules.

Non-resident: A person who does not meet the resident requirements.

Offshore Aquaculture Facility: All enclosures and associated infrastructure used to produce, hold, propagate, transport or sell stock under authority of an offshore aquaculture permit.

Paddle Craft: Any non-motorized vessel.

Paddle-craft Fishing Guide: A person who, for compensation, accompanies, assists, or transports a person or persons by means of a non-motorized vessel engaged in fishing in the coastal waters of this state.

Permanent Residence: One's principal or ordinary home or dwelling place. This does not include a temporary abode or dwelling such as a hunting/fishing club, or any club house, cabin, tent or trailer house used as a hunting/fishing club, or any hotel, motel or rooming house used during a hunting, fishing, pleasure or business trip.

Permanent Structure: A building designed, planned and constructed so as to remain at one location.

Pole and Line: A line with hook, attached to a pole. This gear includes rod and reel.

Possession Limit: The maximum number of a species of game, fish or other animals that may be possessed at one time.

Purse Seine: A net with flotation on the corkline adequate to support the net in open water without touching bottom with a rope or wire cable strung through rings attached along the bottom edge to close the bottom of the net.

Resident: A person who has lived in Texas continuously for more than 6 months immediately before applying for a license. (This includes residents and their spouses or unmarried children living at home who enter the United States Armed Forces and continue to list Texas as their state of residency with the armed forces.)

Sack: 110 pounds of oysters including the weight of the sack.

Seine: A section of non-metallic mesh webbing. The top edge buoyed upwards by a floatline and the bottom edge weighted.

Spear: Any shaft with single or multiple points, barbed or barbless, which may be propelled by any means, but does not include arrows.

Spear Gun: Any hand operated device designed and used for propelling a spear, but does not include the crossbow.

Stock: Native species of fish, shellfish, or aquatic plants intended for use in, being transported to, or contained within an offshore aquaculture facility under the terms of an offshore aquaculture permit.

Throwline (fresh water): A fishing line with five or less hooks and with one end attached to a permanent fixture. Components of a throwline may also include swivels, snaps, rubber and rigid support structures.

Trap: A rigid device of various designs and dimensions used to entrap aquatic organisms.

Trawl: A beam trawl or otter trawl with a bag-shaped net which is used to catch shrimp.

- Beam Trawl A trawl, without wings, the mouth of which is held open by a rigid beam of wood or metal.
- Otter Trawl A funnel-shaped trawl, with wings, the mouth of which is held open by floats and weights and spread by trawl doors fastened to the wings.

Trotline: A non-metallic main fishing line with more than five hooks attached and with each end attached to a fixture.

Turtle Excluder Device (TED): A device installed in a shrimp trawl forward of the cod end (tail bag) for the purpose of excluding sea turtles from the net. NOTE: TEDs are required in certain trawls.

Umbrella Net: A non-metallic mesh net that is suspended horizontally in the water by multiple lines attached to a rigid frame.

POTENTIALLY HARMFUL EXOTIC FISH, SHELLFISH AND AQUATIC PLANTS

The importation, sale, transportation and release of exotic fish, shellfish, or aquatic plants designated harmful or potentially harmful by the Texas Parks and Wildlife Commission are prohibited except by special permit from the department. The list of potentially harmful species may be obtained by calling (800) 792-1112 or visit: www.tpwd.state.tx.us/huntwild/wild/species/exotic/prohibited_aquatic.phtml.

LICENSE REQUIREMENTS

License requirements and fees are subject to change. (License fees are not refundable.)

RECREATIONAL LICENSE REQUIREMENTS FOR COMMERCIAL FISHERMEN

Persons who possess a General Commercial Fisherman's License must purchase a Recreational Fishing License or a Combination Hunting and Fishing License to fish for recreational purposes.

Non-resident commercial fishermen must obtain a Non-Resident Fishing License or a Non-Resident One-Day All-Water Fishing License to fish for recreational purposes.

In addition to the above, a Saltwater Sportfishing Stamp is required to fish for recreational purposes in coastal waters of this state and a Freshwater Fishing Stamp is required to fish for recreational purposes in fresh waters of this state. When fishing under a recreational sport license; recreation size, bag and possession limits apply and no aquatic species taken under a recreational license may be sold.

SHRIMP, CRAB, FINFISH AND OYSTER LICENSE MANAGEMENT

A moratorium on the sale of licenses or a license management program (limited entry) has been in effect for the Texas bay and bait shrimp fishery since 1996, the crab fishery since 1998, the saltwater finfish fishery since 2000 and both the gulf shrimp and oyster fisheries since 2005. To retain eligibility in each of these fisheries, purchase of the previous year's license is required. A license buyback provision is in place for bay and bait shrimp boat, crab and finfish commercial licenses, but not for gulf shrimp boat or oyster boat licenses.

For further information regarding any limited entry requirements, license buybacks or other provisions of the program contact:

Art Morris, Texas Parks and Wildlife Department, Coastal Fisheries Division, Natural Resources Center, 6300 Ocean Drive, Suite 2500, Corpus Christi, TX 78412, (361) 825-3356, email: art.morris@tpwd.state.tx.us.

GENERAL LICENSES

General Commercia	al Fisherman's
Resident (Type 3	\$72) \$26
	pe 340) \$189

Required for any person who:

- catches aquatic products from the waters of this state for pay or for the purpose of sale, barter or exchange or any other commercial purpose; or
- unloads in this state aquatic products that were taken from water outside this state and have not been previously unloaded in another state or a foreign country, for pay or for the purpose of sale, barter or exchange or any other commercial purpose.
- a non-resident who is residing in a state that denies the privilege of commercial fishing in that state to a Texas resident because of residency status is not eligible for a non-resident general commercial fisherman's license.

Exceptions:

 a person who holds a commercial shrimp boat captain's license, commercial oyster boat captain's license, a bait dealer's license and catching bait only, commercial crab fisherman's license, commercial finfish fisherman's license, Class A and Class B menhaden boat license, or the crew of a licensed commercial shrimp boat or oyster boat is not required to obtain a general commercial fisherman's license.

Commercial Finfish Fisherman's

Resident (Type 371)	\$360
Non-resident (Type 361)	\$1,440

This is a limited entry license. See Page 8 – SHRIMP, CRAB, FINFISH AND OYSTER LICENSE MANAGEMENT.

Required for any person who takes finfish for commercial purposes from the coastal waters of this state.

- Finfish Fisherman: defined as a person who catches finfish from the coastal waters of this state for the purpose of sale, barter, exchange or any other commercial purpose.
- Finfish: defined as those living resources having either cartilaginous or bony skeletons (Chondrichthyes and Osteichthyes).

Exceptions:

- A person who is licensed as a bait dealer and who takes finfish for bait only is not required to obtain a commercial finfish fisherman's license.
- A person who is in a vessel licensed as a menhaden boat and who takes menhaden is not required to obtain a commercial finfish fisherman's license.
- A person who holds a commercial shrimp boat captain's license or the crew of a licensed commercial shrimp boat is not required to obtain a commercial finfish fisherman's license when catching finfish incidental to legal shrimp trawling operations.
- A person may operate a boat bearing a commercial finfish fisherman's license plate ONLY if that person possesses on board the following documentation:
 - a commercial finfish fisherman's license OR
 - a general commercial fisherman's license, the original finfish fisherman's license AND a copy of an affidavit permitting the boat operator to fish the commercial finfish fishing devices owned by the person to whom the commercial finfish fisherman's license was issued. The affidavit must contain the date, original signature of the licensee, and commercial finfish license number which matches the commercial finfish license plate number on the boat.
- A person operating a boat for the purpose of commercial finfish fishing is not required to possess a commercial fishing boat license.

Note:

 A person purchasing this license will receive two (2) license plates bearing a number unique to that person.

- A boat operated for the purposes of commercial finfish fishing is required to have commercial finfish fisherman's license plates prominently displayed as to be clearly visible from both sides of the boat.
- No more than one set of commercial finfish fisherman's license plates may be on board a commercial finfish fishing boat at any one time.

Commercial Shrimp Boat Captain's	
Resident (Type 333)	\$50
Non-resident (Type 433)	

Required of any person who operates a commercial shrimp boat catching or attempting to catch shrimp and other aquatic products from the public waters of this state or unloading or attempting to unload in this state shrimp and other aquatic products taken from waters outside this state.

Commercial Oyster Boat Captain's Resident (Type 309).....\$32 Non-resident (Type 409).....\$126

Required of any person who operates a commercial oyster boat while taking oysters from the public waters of this state.

Commercial Oyster Fisherman's	
Resident (Type 370)	\$126
Non-resident (Type 470)	\$315

Required of any person who takes oysters from the public waters of this state for pay or for the purpose of sale, barter or exchange or any other commercial purpose. (Not required of the captain and crew of licensed commercial oyster boats.)

Commercial Crab Fisherman's Resident (Type 338).....\$630 Non-resident (Type 438).....\$2,520

This is a limited entry license. See Page 8 – SHRIMP, CRAB, FINFISH AND OYSTER LICENSE MANAGEMENT.

Required for any person who takes crabs for commercial purposes from the coastal waters of the state.

NOTE: No person may hold more than three commercial crab fisherman's licenses.

Exceptions:

- A person may operate a boat bearing a commercial crab fisherman's license plate ONLY if that person possesses on board the following documentation:
 - a commercial crab fisherman's license OR
 - a general commercial fisherman's license, AND a copy of an affidavit

permitting the boat operator to fish the commercial crab fishing devices owned by the person to whom the commercial crab fisherman's license was issued. The affidavit must contain the date, original signature of the licensee, and commercial crab license number which matches the commercial crab license plate number on the boat.

 A person operating a boat for the purpose of commercial crab fishing is not required to possess a commercial fishing boat license.

Note:

- A person purchasing this license will receive two (2) license plates bearing a number unique to that person.
- A boat operated for the purposes of commercial crab fishing is required to have a commercial crab fisherman's license plate prominently displayed as to be clearly visible from both sides of the boat.
- No more than one set of commercial crab fisherman's license plates may be on board a commercial crab fishing boat at any one time.

Commercial Mussel and Clam Fishe	rman's
Resident (Type 320)	\$38
Non-resident (Type 420)	. \$1,008

Required of any person taking mussels, clams or their shells from the public waters of this state for commercial purposes. See Page 40 – MUSSELS AND CLAMS.

Fishing Guide Licenses:

Required for any person who for compensation, accompanies, assists, or transports any person engaged in fishing in the public waters of the state.

Fresh Water Resident and Non-resident (Type 600)......\$132 All-Water Resident (Type 610).....\$210 Non-resident (Type 710).....\$1,050

Required of any person operating as a fishing guide in all public waters (salt water only or both fresh and salt water).

NOTE: No person operating a motorized vessel or boat as a fishing guide on or in the salt waters of this state may be issued a fishing guide license unless the person presents original documentation to the license agent that the applicant possesses a valid and appropriate U.S. Coast Guard (USCG) Operator's License. It is the operator's responsibility to assure compliance

with USCG regulations. For additional information, contact the USCG Regional Examination Center in Houston, Texas at (713) 948-3350.

All-Water Paddle Craft Resident (Type 650)......\$210 Non-resident (Type 750)......\$1,050

Required of any person operating as a fishing guide and utilizing paddle craft (canoes, kayaks, etc.) in all coastal waters.

NOTE: Persons operating as a fishing guide and utilizing paddle craft (canoes, kayaks, etc.) while guiding can qualify for a fishing guide license upon presentation to a license agent of certification or proof of completion of a TPWD boater safety course, CPR/First Aid training, and completion of the American Canoe Association Coastal Kayak Day Trip Leading Assessment or the British Canoe Union Four Star Leader Sea Kayak Certification. This license is applicable only to paddle craft and cannot be used when a person is operating a motorized vessel.

Any person who possesses a All-Water fishing guide license and a valid USCG vessel operator's license is qualified as an All-Water paddle craft fishing guide.

All-Water fishing guide and All-Water paddle craft licenses available only at TPWD Law Enforcement offices. Freshwater fishing guide licenses available at any location where licenses are sold.

BAIT DEALERS' LICENSES

All bait dealers who purchase aquatic product(s) from anyone except other dealers, and all bait dealers who harvest aquatic product(s) themselves are required to report these landings under the Trip Ticket Program. See Page 15 – COMMERCIAL HARVEST REPORTS.

Bait Dealer - Individual (Type 312).....\$38

Required for any person who catches, transports or sells his own catch of minnows, fish or other aquatic products (except shrimp) for bait.

Note: In addition to this license, a permit to sell nongame fish taken from public fresh water is required. The fee for this license is \$60 and can be obtained by calling (512) 389-4444.

Bait Dealer - Place of Business/Building	
(Type 515)\$38	

Required for any person who buys for the purpose of sale, minnows, fish, shrimp in non-coastal counties or other aquatic products for bait.

Bait Dealer - Place of Business/Motor Vehicle (Type 516).....\$38

Required for any person operating a place of business and buying, for the purpose of sale from a motor vehicle, minnows, fish, shrimp in non-coastal counties or other aquatic products for bait.

Bait-Shrimp Dealer (coastal counties) (Type 335)\$215

Required for any person who operates an established place of business engaged in selling shrimp for fish bait. Minnows, nongame fish or other aquatic products may also be sold for fish bait under this license. Only the place of business/building bait dealer's license is required for grocery stores which do not unload or purchase shrimp directly from commercial bait-shrimp boats.

OTHER BUSINESS LICENSES

"Place of business" means a permanent structure on land or a motor vehicle where aquatic products or orders for aquatic products are received or where aquatic products are sold or purchased, but does not include a boat or any type of floating device, a public cold-storage vault, the portion of a structure that is used as a residence, or a vehicle from which no orders are taken or no shipments or deliveries are made other than to the place of business of a licensee in this state.

Aquatic products lawfully taken from the waters of another state may be sold within this state by licensed dealers without regard to size limitations imposed on such products taken within this state. A record of the source and disposition of such undersized or oversized products shall be maintained by the dealer for as long as the undersized or oversized products are retained and for at least 30 days thereafter.

All fish dealers who purchase aquatic product(s) from anyone except other dealers, and all fish dealers who harvest aquatic product(s) themselves are required to report these landings under the Trip Ticket Program. See Page 15 – COMMERCIAL HARVEST REPORTS.

*Wholesale Fish Dealer (each place of business except trucks) (Type 314)......\$825

*Wholesale Fish Truck Dealer (for each truck used as a place of business) (Type 315)\$590

Required for any person who operates a place of business for the purpose of selling, offering for sale, canning, preserving, processing, or handling for shipments or sale aquatic products to retail or wholesale fish dealers, hotels, restaurants, cafes, or consumers.

*Note: HB 2470 of the 78th Legislature mandated a 10% surcharge on fees for these licenses. The funds generated by these increases will be dedicated to a shrimp marketing and promotion program administered by the Texas Department of Agriculture.

*Retail Fish Dealer (each place of business except trucks) (Type 302)......\$92.40 *Retail Fish Truck Dealer (each truck used as a place of business) (Type 316)......\$171.60

Required for any person who operates a place of business and sells aquatic products to **consumers**.

*Note: HB 2470 of the 78th Legislature mandated a 10% surcharge on fees for these licenses. The funds generated by these increases will be dedicated to a shrimp marketing and promotion program administered by the Texas Department of Agriculture.

Menhaden Fish Plant (Type 326) \$180

Required for any person who operates, at a fixed location on land, any installation where fish and fish by-products are processed by pressure, heat or chemical means into fish oil, fish solubles, fish scraps or other products.

Texas Finfish Import License (Type 380).....\$95

Required of any person in this state receiving bass of the genus Micropterus, blue marlin, crappie, flathead catfish, goliath grouper (formerly called jewfish), longbill spearfish, muskellunge, northern pike, red drum, sailfish, sauger, snook, spotted seatrout, striped bass, tarpon, walleye, white bass, white marlin, yellow bass or hybrids of any of these fish directly from another state or country; or importing, transporting, or selling these fishes in this state. (This license is not required for fishes raised under a Texas Department of Agriculture Aguaculture License, or persons transporting these fish by common carrier from outside this state to a point of delivery outside this state providing the fish are not unloaded in Texas and are accompanied by a bill of lading.)

Shell Buyer

Resident (Type 324)	. \$126
Non-resident (Type 424)\$	1,890

Required to purchase for commercial use mussel and clam shells that have been taken from the public waters. See Page 40 – MUSSELS AND CLAMS.

BOAT LICENSES

Current boat registration or documentation papers must be presented when purchasing a boat license.

A non-resident boat is defined as a boat that does not have a Texas Certificate of Number or a boat that does not have a United States Coast Guard Certificate of Documentation that lists the owner's address in Texas.

Commercial Fishing Boat

(Type 304).....\$27

Required of each boat that must be registered under federal or state laws and is used in taking aquatic products except menhaden, oysters and shrimp from the public waters of the state or for boats unloading within the state such products taken outside the state's waters for pay, barter, sale, exchange or any commercial purpose.

Class A Menhaden Boat

(Type 325)\$4,200

Required for each boat used in the coastal waters of this state for the purpose of catching, storing and transporting menhaden for pay, barter, sale or exchange. Persons aboard a menhaden boat for the purpose of taking menhaden are not required to possess a general commercial fisherman's license or commercial finfish fisherman's license.

Class B Menhaden Boat

(Type 329)\$50

Required for each boat used for the purpose of assisting a Class A Menhaden boat in catching menhaden. Persons aboard a Class B Menhaden boat for the purpose of catching menhaden are not required to possess a general commercial fisherman's license or commercial finfish fisherman's license.

Bait-Shrimp Boat

Resident (Type 337)	\$366
Non-resident (Type 437)	\$758

This is a limited entry license. See Page 8 – SHRIMP, CRAB, FINFISH AND OYSTER LICENSE MANAGEMENT.

Required for each boat that must be registered under federal or state laws and is used in the inside waters of the state for taking **bait** shrimp for pay, barter, sale or exchange. A boat licensed as a commercial bait shrimp boat may also be used to take edible aquatic products, other than shrimp, for pay, barter, sale or exchange from inside waters.

Bay-Shrimp Boat

Resident (Type 336)	\$382.80
Non-resident (Type 436)	\$825

This is a limited entry license. See Page 8 – SHRIMP, CRAB, FINFISH AND OYSTER LICENSE MANAGEMENT.

Required for each boat that must be registered under federal or state laws and is used in the inside major bay waters of the state for taking shrimp for pay, barter, sale or exchange. A boat licensed as a commercial bay shrimp boat may also be used to take other edible aquatic products for pay, barter, sale or exchange from inside waters.

Gulf-Shrimp Boat

Resident (Type 330)	\$495
Non-resident (Type 430)	. \$1,485

This is a limited entry license. See Page 8 – SHRIMP, CRAB, FINFISH AND OYSTER LICENSE MANAGEMENT

Required for each boat that must be registered under federal or state laws and is used in the Gulf of Mexico or "outside" waters of the state for taking shrimp and other edible aquatic products for pay, barter, sale or exchange or for boats unloading within the state such products taken outside the state's waters.

Commercial Oyster Boat License

Resident (Type 306)	\$441
Non-resident (Type 406)	\$1,764

Required for each boat used to transport or for taking oysters for pay or for the purpose of sale, barter, or exchange or any other commercial purpose from the public waters of this state by utilizing a dredge, tongs, or other mechanical means.

HARVESTER/SHELL RECOVERY TAGS

Green Tag (Type 301)	\$0.20
White Tag (Type 303)	\$0.20

Harvester/Shell Recovery tag must be affixed to the outside of each sack of oysters at the time of harvest, in the location of

harvest, contain information required by the Department of State Health Services under the National Shellfish Sanitation Program, and remain affixed during transportation of the oysters to a dealer.

The appropriate Harvester/Shell Recovery Tag (green or white) must be affixed to the sack regardless of the season or whether the requirements of 25 TAC §241.57 (relating to Molluscan Shellfish Harvesting and Handling) apply.

PERMIT TO SELL NONGAME FISH TAKEN FROM PUBLIC FRESH WATER

In addition to a General Commercial Fisherman's License, Bait Dealer's License, and/or a Commercial Fishing Boat License (if using a boat to catch nongame fish), no person may sell a nongame fish taken from the public fresh waters of this state unless that person first obtains a permit to sell nongame fish. (See Page 18 – SALE OF FISH – FRESH WATER. The fee for the PERMIT TO SELL NONGAME FISH is \$60, and can be obtained by calling (512) 389-4444.)

PURCHASE OF AQUATIC PRODUCTS FOR RESALE

Wholesale fish dealers and Retail fish dealers may display live tilapia, lawfully purchased from the holder of an exotic species permit, but must gut or behead the tilapia before selling or delivering to another person. It is unlawful to transfer live tilapia between fish dealers that do not possess exotic species permits.

Wholesale fish dealers may purchase for resale, or receive for sale, barter, exchange, or any other commercial purpose aquatic products only from persons or entities in this state who hold a valid:

- · general commercial fisherman's license;
- commercial oyster fisherman's license;
- · commercial oyster boat license;
- · wholesale fish dealer's license;
- · fish farmer's license;
- commercial oyster boat captain's license:
- commercial shrimp boat license;
- commercial shrimp boat captain's license;
- · commercial crab fisherman's license; or
- commercial finfish fisherman's license.

All wholesale fish dealers who purchase aquatic product(s) from anyone except other dealers, and all wholesale fish dealers who harvest aquatic product(s) themselves are required to report these landings under the Trip Ticket Program. See Page 15 – COMMERCIAL HARVEST REPORTS.

Retail fish dealers may purchase for resale, or receive for sale, barter, exchange, or any other commercial purpose aquatic products only from persons or entities in this state who hold a valid:

- · wholesale fish dealer's license;
- fish farmer's license;
- · general commercial fisherman's license;
- commercial shrimp boat captain's license;
- commercial shrimp boat license when the retail fish dealer has given written notification to the department of the dealer's intent to purchase aquatic products from the holder of a general commercial fisherman's license or a commercial shrimp boat license;
- · commercial crab fisherman's license; or
- · commercial finfish fisherman's license.

All retail fish dealers who purchase aquatic product(s) from anyone except other dealers, and all retail fish dealers who harvest aquatic product(s) themselves are required to report these landings under the Trip Ticket Program. See Page 15 – COMMERCIAL HARVEST REPORTS.

Restaurant owners, operators or employees may purchase aquatic products (only for consumption by the restaurant's patrons on the restaurant premises) only from persons or entities in this state who hold a valid:

- · general commercial fisherman's license;
- · wholesale fish dealer's license;
- · fish farmer's license;
- commercial shrimp boat license;
- commercial shrimp boat captain's license:
- · commercial crab fisherman's license; or
- · commercial finfish fisherman's license.

SHIPPING REGULATIONS

AQUATIC PRODUCT TRANSPORTATION INVOICES

All aquatic products (uncooked, fresh or frozen fish, shrimp, oysters, crabs, etc.) shipped for commercial purposes must be accompanied by an invoice prepared by the shipper containing the following information:

- · Invoice Number
- Date of Shipment
- Name and Physical Address of Shipper (Fish Dealer)
- Name and Physical Address of Receiver
- Dealer Number of Shipper
- Quantity of Aquatic Products contained in the shipment; finfish by species, number or weight; oysters by volume; and all other aquatic products by weight.

Shippers shall sequentially number invoices during each license year. No number may be used twice during any one license period.

Shipper and receiver shall maintain a copy of invoice for a period of one year from date of shipment.

INTERSTATE TRANSPORTATION

No person may bring into this state and deliver aquatic products for commercial purposes unless the person has obtained a wholesale fish dealer's license, a retail fish dealer's license, a bait dealer's license, or an exotic species interstate transport permit, as applicable, issued by the Texas Parks and Wildlife Department.

Aquatic products lawfully taken from the waters of another state may be sold within this state by licensed dealers without regard to size limitations imposed on such products taken within this state. A record of the source and disposition of such undersize or oversize products shall be maintained by the dealer for as long as the undersize or oversize products are retained and for at least 30 days thereafter.

No person may transport aquatic products out of this state for commercial purposes unless the transporter first obtains a wholesale fish dealer's license or a retail fish dealer's license. A person who delivers aquatic products for a licensed wholesale fish dealer or retail fish dealer must possess a copy of the dealer's license while making deliveries.

CONTAINERS

All containers of aquatic products shipped for commercial purposes must have a label attached to the outside listing the following information:

- Aquatic Products Transportation Invoice number of the shipment of which the container is a part
- Kind of aquatic product contained
- Weight of aquatic product in the container Finfish may not be shipped in individual packages that contain more than one species.

A commercial fisherman licensed to take aquatic products from Texas waters transporting **their own catch** within this state is not required to invoice the shipment or label containers.

LICENSES

Any person transporting aquatic products for commercial purposes must have in his possession the license authorizing the shipment.

- Commercial finfish fisherman's license OR
- General commercial fisherman's license and an affidavit from the holder of the commercial finfish fisherman's license authorizing the person to operate their fishing devices for shipments of the fisherman's own catch.
- Commercial shrimp boat license (or copy of commercial shrimp boat license) and commercial shrimp boat captain's license for shipments of shrimp and/or other aquatic products taken on a commercial shrimp boat.
- Commercial oyster boat captain's license and commercial oyster boat license (or copy of commercial oyster boat license), for shipments of oysters taken on a commercial oyster boat.
- Commercial oyster fisherman's license for shipments of the fisherman's own catch of oysters.
- Wholesale or retail fish dealer's truck Licenses (original license) or a copy of the wholesale or retail fish dealer's business license for shipments going to or from the place of business of fish dealer.

No person may transport aquatic products **out** of this state for commercial purposes unless the shipper first obtains a wholesale fish dealer's license, retail fish dealer's license or a bait dealer's license, whichever is applicable.

No person may bring into this state and **deliver** aquatic products for any commercial purpose unless he has obtained a wholesale fish dealer's license or a retail fish dealer's license, whichever is applicable.

A motor carrier providing contract carriage of aquatic products for a fish dealer is

not responsible for invoicing or labeling the shipment or obtaining a wholesale or retail fish dealer's license. The shipper (seller of the aquatic product) is responsible for invoicing and labeling the shipment and obtaining the proper dealer's license.

RECORDS

COMMERCIAL HARVEST REPORTS

Trip Tickets

NOTE: All aquatic product transactions are required to be recorded by individual trip regardless of the species involved in the transaction, and each trip's landings will be linked to information about the fisherman and his equipment. These transactions may be recorded electronically [using software provided by TPWD at the address below] or on paper using forms provided by TPWD [at the same address].

All dealers who purchase or receive aquatic product(s) from anyone other than another dealer **MUST** file a monthly report with the Texas Parks and Wildlife Department on or before the 10th day of each month following the month in which the reportable activity occurred. The report must be filed every month, whether or not reportable activity occurs. The filing of an incorrect or false report is unlawful. This report must include the forms for all transactions conducted during the period covered by the report. All commercial fishermen who sell their catch to individuals other than wholesale fish dealer, retail fish dealer, wholesale truck dealer, retail truck dealer, bait dealer, bait-shrimp dealer, MUST report these sales by filing a monthly report with the TPWD on or before the 10th day of each month following the month in which reportable activity occurred. Processed aquatic products not sold to the processing dealer must be

reported by the commercial fishermen at the landing weight prior to processing.

A trip ticket must include:

- the name of the seller;
- the commercial license number of the seller:
- commercial license type of seller;
- Texas driver's license;
- · the date of sale;
- · the number of pounds sold by species;
- unit and condition codes
- count and/or market size
- the water body or bay system from which the aquatic products were taken;
- · price paid per pound per species;
- gear used to harvest the aquatic product;
- trip time;
- · fishing time;
- · commercial fishing vessel name;
- commercial fishing vessel registration number;
- · dealer name; and
- the commercial license number of the dealer.

Trip tickets are required for all **aquatic** products and must be completed at the time the products are delivered from the fisherman to the dealer.

Source of Forms

Dealer report forms for aquatic products are available by writing: Commercial Harvest Program, Texas Parks and Wildlife Department, Dickinson Marine Laboratory, 1502 FM 517 E, Dickinson, TX 77539 or calling (281) 534-0117.

MARKING OF VEHICLES

All motor vehicles, trailers or semi-trailers transporting aquatic products for commercial purposes are required to exhibit the inscription "FISH" on the rear of the vehicle. The inscription shall read from left to right, be attached or painted on the vehicle in block letters of good proportion in contrasting color to the background and be at least six inches in height, or be marked in the lower left portion, on the rear of the vehicle with a decal (see illustration at right) as prescribed by the Texas Parks and Wildlife Commission. For information call (512) 389-4853. Each individual dealer or company is responsible for generating their own decal according to provided guidelines.

A motor carrier providing contract carriage of aquatic products for a fish dealer is not required to mark his vehicle providing the motor carrier does not own or have part ownership of the aquatic products.



(Reduced version of truck decal. Must be at least six inches by six inches in size and in contrasting color to the truck.)

IMPORTATION REGULATIONS

No person may import into this state or possess a wildlife resource taken outside this state, unless the person possessing the wildlife resource produces on demand by a game warden a valid hunting, fishing or other applicable license, stamp, tag, permit or document for the state or country in which the wildlife resource was legally taken.

A person importing or possessing a wildlife resource from another state or country must produce upon demand by a game warden a valid driver's license or personal identification certificate.

Fish imported into Texas and landed by boat, must comply with Texas bag and size limits. This does not apply to fish caught under the authority of an approved Federal Fishery Management Plan.

IMPORTATION OF COMMERCIALLY PROTECTED FISH

All shipments of commercially protected finfish must be accompanied by a "Commercially Protected Finfish Shipping Invoice." A copy of the invoice must accompany all commercially protected finfish shipments through their place of final sale to the consumer.

Commercially Protected Finfish

- Bass of the genus *Micropterus**
- Bass, striped*
- Bass, white*Bass, vellow
- Cattich flathand
- Catfish, flathead*
- Crappie, black*
- Crappie, white*Drum, red*
- Grouper, goliath (formerly called jewfish)
- Marlin, blue

- · Marlin, white
- Muskellunge
- Pike, northern
- Sailfish
- Sauger
- Seatrout, spotted
- Snook
- · Spearfish, longbill
- Tarpon
- Walleye
- Hybrids of any of these fish*
- *NOTICE: To be lawfully imported, sold or purchased in Texas, bass of the genus *Micropterus*, crappie, flathead catfish, red drum, striped bass, white bass or a hybrid of any of these fish must be farm raised and fed a prepared feed containing 20% or more of plant protein or grain by-products as a primary food source.

Commercially Protected Finfish Invoice

- 1. Shall accompany all shipments of commercially protected finfish imported, exported or shipped within the state.
- 2. Shall contain all of the following information, correctly stated and legibly written:
 - (a) Commercially Protected Finfish

- Shipping Invoice number;
- (b) Date of shipment;
- (c) Name and physical address of shipper;
- (d) Name and physical address of receiver;
- (e) Shipper's and receiver's Texas Finfish Import Dealer number when required;
- (f) Number <u>and</u> weight of whole fish or fillets by species contained in the shipment; and
- (g) State (or country, if outside the United States) of origin.
- 3. Shall be on the form prescribed by the Texas Parks and Wildlife Commission and 8-1/2 x 11 inches in size.
- 4. Be sequentially numbered during the license period.
- 5. The **shipper** and **receiver** is responsible for submitting a copy of each invoice for shipments made during each month to the **Texas Parks and Wildlife Department Regional Law Enforcement office** on or before the **10th day of the following month**, except a retail dealer or restaurant selling only to the consumer is not required to submit a copy of the invoice.
- 6. One copy of each invoice must be **retained** by the shipper and receiver, including retail dealers and restaurants, for a period of at least one year from the date of shipment.

Package Requirements

Commercial shipments of commercially protected finfish must be shipped in containers whose volume is no greater than six cubic feet or in containers that do not contain more than three individual fish each.

Package Labels

Each package of commercially protected finfish shall be labeled as to its contents. Labels shall be placed on the outside of each package and contain the following information:

- 1. The commercially protected finfish invoice number of the shipment of which the package is a part.
- 2. The number and weight of whole fish or fillets by species contained in the package.

Importation of Commercially Protected Finfish from the EEZ by Commercial Fishermen A commercially protected finfish lawfully taken or raised for commercial purposes in the Exclusive Economic Zone (EEZ) under the authority of a Federal Fishery Management Plan or Federal Permit may be transported into this state by the harvesting vessel. These commercially protected finfish may only be unloaded to the holder of a Texas Finfish Import License.

FRESHWATER/SALTWATER BOUNDARY

All public waters east and south of the followeast of Blessing, thence southward along State Hwy. 35 to the junction of FM Road 521 ing boundary are considered salt waters: north of Palacios, thence northeastward along beginning at the International Toll Bridge in FM Road 521 to the junction of State Hwy. 36 Brownsville, northward along U.S. Hwy. 77 to south of Brazoria, thence southward along the junction of Paredes Lines Road (FM Road) State Hwy. 36 to the junction of FM Road 1847) in Brownsville, thence northward along 2004, thence northward along FM Road 2004 FM Road 1847 to the junction of FM Road 106 east of Rio Hondo, thence westward along to the junction of Interstate Hwy. 45 between Dickinson and La Margue, thence northwest-FM Road 106 to the junction of FM Road 508 ward along Interstate Hwy. 45 to the junction in Rio Hondo, thence northward along FM of Interstate Hwy. 610 in Houston, thence Road 508 to the junction of FM Road 1420, east and northward along Interstate Hwy. 610 thence northward along FM Road 1420 to the to the junction of Interstate Hwy. 10 in Housjunction of State Hwy. 186 east of Raymondton, thence eastward along Interstate Hwy. ville, thence westward along State Hwy. 186 10 to the junction of State Hwy. 73 in Winnie, to the junction of U.S. Hwy. 77 near Raymondville, thence northward along U.S. Hwy. 77 to thence eastward along State Hwy. 73 to the junction of U.S. Hwy. 287 in Port Arthur, the junction of the Aransas River south of thence northwestward along U.S. Hwy. 287 Woodsboro, thence eastward along the south to the junction of Interstate Hwy. 10 in shore of the Aransas River to the junction of Beaumont, thence eastward along Interstate the Aransas River Road at the Bonnie View Hwy. 10 to the Louisiana State Line. boat ramp; thence northward along the Aransas River Road to the junction of FM Road 136 to FM Road 2678 to the junction of FM ORANGE Road 774 in Refugio, thence eastward along FM Road 774 to the junction of State Hwy. 35 south of Tivoli, thence **JEFFERSON** northward along State Hwy. 35 to the **HARRIS** junction of State Hwy. 185 between CHAMBERS Bloomington and Seadrift, thence northwestward along State Hwy. 185 to the junction The following of FM Road 616 in BRAZORIA Bloomington, public waters are not considered salt water: thence north-IACKSON (1) waters of Spindletop Bayou eastward along **VICTORIA** MATAGORDA inland from the concrete dam at FM Road 616 to Russels Landing on Spindletop the iunction of Bayou in Jefferson County; (2) north State Hwy. 35 REFÚGIO of the dam on Lake Anahuac in Chambers County: (3) the waters of Taylor Bayou and Big Hill Bayou inland from SAN PATRICIO the saltwater locks on Taylor Bayou in Jefferson County; (4) Galveston County - U.S. Highway 77 Reservoir on State Hwy. 146 and Galves-NUÉCES B - FM Road 1847 - FM Road 106 ton State Park Ponds #1 through #7 in KLEBERG FM Road 508 Galveston County; (5) Lakeview City - FM Road 1420 Park Lake, West Guth Park Pond, and E - State Highway 186 F - U.S. Highway 77 Waldron Park Pond in Nueces County: G - FM Road 774 (6) Lake Burke-Crenshaw and Lake H - State Highway 35 I - State Highway 185 Nassau in Harris County: (7) Fort Brown KENEDY J - FM Road 616 Resaca, Resaca de la Guerra, Resaca de K - State Highway 35 la Palma, Resaca de los Cuates, Resaca L - FM Road 521 E M - State Highway 36 de los Fresnos, Resaca Rancho Viejo, N - FM Road 2004 WILLACY and Town Resaca in Cameron County; O - Interstate Highway 45 D and (8) Little Chocolate Bayou Park P - Interstate Highway 610 - Interstate Highway 10 Ponds #1 and #2 in Port Lavaca in CAMERON - State Highway 73 Calhoun County. - U. S. Highway 287 - Interstate Highway 10

FISH

GENERAL REGULATIONS

It is unlawful to take, attempt to take, possess, sell or purchase fish within a protected length limit, in greater numbers, by other means, or at any time or place other than as provided in this auide.

It is unlawful to transport by boat or person any fish within a protected length limit, or in excess of the daily bag limit or possession limit established for those fish.

No person on board a licensed commercial fishing boat (a commercial fishing boat, commercial shrimp boat, menhaden boat, commercial oyster boat) may possess any fish species whose sale is prohibited. On board a commercial shrimp boat fish legally taken incidental to a legal shrimp operation may only be possessed by a person with a shrimp boat captain's license or a person who is the owner of a licensed commercial shrimp boat. To legally fish recreationally from a licensed commercial fishing boat, the commercial plates must be removed from the boat. While no commercial plates are on board, all recreational fishing regulations apply including size, bag and possession limits. While the commercial plates are on board, all commercial regulations apply, including size, bag and possession limits.

No person may possess a finfish of any species, except broadbill swordfish, shark or king mackerel, taken from public water that has the head or tail removed until such person finally lands the catch on the mainland, a peninsula or barrier island. not including jetties, piers and does not transport the catch by boat.

Leaving fish to die. A person commits an offense if the person leaves edible fish or bait fish taken from the public waters of this state to die without the intent to retain the fish for consumption or bait.

PROHIBITED ACTS IN **ALL PUBLIC WATERS**

It is unlawful to fail to immediately remove the intestines from grass carp, tilapia, or any other harmful exotic species when caught or possessed. (For a complete listing contact TPWD at (800) 792-1112.)

It is **unlawful** for any person to use a gaff except to aid in the landing of fish caught by other legal devices, means, or methods. Fish landed with a gaff may not be below the minimum, above the maximum, or within a protected length limit.

It is unlawful for any person to release into the public waters of this state a fish with a device or substance implanted or attached that is designed, constructed or adapted to produce an audible, visual or electronic signal used to monitor, track, follow or in any manner aid in the location of the released fish.

It is unlawful to catch, possess, use, transport, purchase or sell any game fish or any part thereof as bait.

Billfish, except swordfish, may not be landed or possessed by the captain or crew of a commercial fishing vessel.

SALE OF FISH - FRESH WATER

It is unlawful to sell any fish taken from the public fresh water of Texas except for the following:

(1) Channel and blue catfish over 14 inches in length taken in the following:

- Angelina County
- Bowie County
- Camp County
- Cass County
- Chambers County
- Franklin County
- Freestone County
- Greaa County
- Hardin County
- Harris County
- Harrison County
- Jasper County
- Jefferson County Lamar County
- Leon County
- Liberty County
- Madison County
- Marion County
- Montgomery County Morris County
- Nacogdoches County
- Navarro County

- Newton County
- Orange County
- Panola County
- · Polk County
- Red River County
- · Sabine County
- San Augustine County
- San Jacinto County
- Shelby County
- Titus County
- Trinity County
- Tyler County
- Upshur County
- Walker County
- the Neches and Trinity rivers in **Houston County**
- · the Colorado River in Bastrop, Colorado, Fayette, Matagorda or Wharton counties

(2) A PERMIT TO SELL NONGAME FISH

is required to sell alligator gar, shortnose gar, spotted gar, longnose gar, bowfin, gizzard shad, threadfin shad, common carp, goldfish, grass carp, bighead carp, bigmouth buffalo, black buffalo, smallmouth buffalo, river carpsucker, black bullhead, yellow bullhead, freshwater drum (gaspergou), Mozambique tilapia, blue tilapia, redbelly tilapia, Rio Grande cichlids (perch), silversides, mullet, listed shiners and minnows, and hybrids of these species taken from the public fresh waters of this state. Other nongame fish may not be sold. For permit information call (512) 389-4444.

SALE OF FISH - SALT WATER

All fish listed below taken from the public salt water of Texas may **NOT** be sold for any purpose. All other fish taken from public salt water may be sold provided all commercial fishing regulations including licensing, and size, possession and bag limits are met.

- Bass of the genus *Micropterus*
- Bass, striped
- Bass, white
- Bass, yellow
- Catfish, flathead
- Crappie, black
- Crappie, white
- Drum, red
- Grouper, goliath (formerly called jewfish)
- · Marlin, blue

- Marlin, white
- Muskellunge
- Pike, northern
- Sailfish
- Sauger
- · Seatrout, spotted
- Snook
- · Spearfish, longbill
- Tarpon
- Walleye
- Hybrids of any of these fish

Commercial Fishing Seasons

The commercial fishing seasons for red snapper, sharks and king mackerel caught in Texas waters shall run concurrently with commercial seasons established for these species in federal waters of the Exclusive Economic Zone (more than 9 nm off shore).

TEXAS STATE WATERS -FEDERAL WATERS

Texas recreational and commercial fishermen fishing more than 9 nautical miles off the coast of Texas are in federal waters and are subject to rules and regulations that may differ from those in state waters. To insure you are in compliance with federal regulations, you should contact the Gulf of Mexico Fishery Management Council at (888) 833-1844 (toll-free) or visit www.gulfcouncil.org and click on REGULATIONS.

INDIVIDUAL FISHING QUOTA (IFQ) FOR RED SNAPPER

No person aboard any vessel shall sell, barter, trade, or exchange red snapper; land or attempt to land red snapper for the purpose of sale, barter, trade, or exchange; or possess red snapper for the purpose of sale, barter, trade, or exchange unless the person possesses a valid federal permit for the harvest of Gulf of Mexico Reef Fish, a valid federal red snapper Individual Fishing Quota (IFQ) vessel endorsement and a sufficient allocation for red snapper.

TOTAL ALLOWABLE CATCH (TAC) FOR GULF MENHADEN

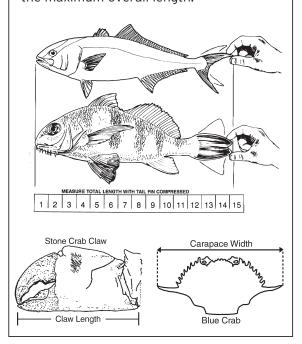
The commercial season for menhaden (*Brevoortia patronus*) is open beginning on the third Monday in April and will continue until whichever of the following first occurs: the first day in November; or the total catch for the season has reached 31,500,000 pounds.

PADRE ISLAND NATIONAL SEASHORE – SPECIAL REGULATIONS

Starting March 7, 2009 anyone, excluding vendors and concessionaires, who makes money from a public resource at the Padre Island National Seashore or within its aquatic perimeter is required to possess a National Park Service issued "Commercial Use Authorization" permit while operating their service. Direct questions at (361) 949-9239, ext. 33. Also check the website for a full explanation of the rule: www.nps.gov/pais

HOW TO MEASURE FISH AND CRABS

The length to be measured is that straight line distance from the tip of the snout to the extreme tip of the tail or caudal fin. All measurements are to be made as that straight line distance (not over the curve of the body) with the fish lying on its side and with the jaw closed in a normal position, not extended in any way. The tail should be squeezed or rotated to produce the maximum overall length.



COMMERCIAL BAG, POSSESSION AND LENGTH LIMITS

Species	Bag Limit	Possession Limit	Minimum Length (Inches)	Maximum Length (Inches)
Amberjack, greater	1	2	34	No limit
Drum, black ^a	No limit	No limit	14	30
Catfish: blue and channel	25 ^b (In any combination)	50 (In any combination)	14	No limit
Catfish, gafftopsail	No limit	No limit	14	No limit
Cobia	2	4	37	No limit
Flounder ^c	30/2°	30/2°	14	No limit
Gar, alligator	1	2	No limit	No limit
Grouper, gag	2	4	22	No limit
Mackerel, king	2	4	27	No limit
Mackerel, Spanish	15	30	14	No limit
Mullet: all species their hybrids and subspecies ^d	No limit	No limit	No limit	12 during Oct., Nov., Dec. & Jan.
Shark:				
Atlantic sharpnose, blacktip, bonnethead	1 See Special Regulation ^e below	2	24	No limit
Allowable shark species	Regulation below		64	No limit
Prohibited shark species ^f	0	0	Catch and release only	Catch and release only
Sheepshead ^a	No limit	No limit	15	No limit
Snapper, lane	No limit	No limit	8	No limit
Snapper, red ^g	4	8	15	No limit
Snapper, vermilion	No limit	No limit	10	No limit
Triggerfish, gray	20	40	16	No limit
Tripletail	3	6	17	No limit

^a Only the holder of a commercial finfish fisherman's license is exempt from recreational bag and possession limits while commercial fishing for black drum or sheepshead.

- 1) in Lake Livingston (Polk, San Jacinto, Trinity and Walker counties) the daily bag limit for channel and blue catfish is 50 in any combination;
- 2) in lakes lying totally within a state park and community fishing lakes (see the Texas Parks and Wildlife Outdoor Annual), the daily bag limit for channel and blue catfish is 5 in any combination and fish may be taken by pole and line only.
- ^c Special Regulation: The daily bag and possession limit of flounder for the holder of a valid commercial finfish fisherman's license is 30 fish, except on board a licensed commercial shrimp boat the limit is five per person with a current shrimp boat captain's license and is subject to the 50% bycatch rule (see page 23). For the period Nov. 1-30, flounder may be taken using hook and line only. Possession limit during the period Nov. 1-30 is two (2) fish.
- ^d May not take from public waters or possess on board a boat mullet over 12 inches during October, November, December and January. No limits apply during other months.
- ^e **Special Regulation:** The daily bag limit is one (1) fish for all allowable shark species **INCLUDING** Atlantic sharpnose, blacktip and bonnethead.
- ^f <u>Prohibited shark species:</u> Atlantic angel, Basking, Bigeye sand tiger, Bigeye sixgill, Bigeye thresher, Bignose, Caribbean reef, Caribbean sharpnose, Dusky, Galapagos, Longfin mako, Narrowtooth, Night, Sandbar, Sand tiger, Sevengill, Silky, Sixgill, Smalltail, Whale, White.
- ⁹ Special Regulation: Red snapper may be taken using pole and line, but it is unlawful to use any kind of hook other than a circle hook when using natural bait.

^b Exceptions to catfish daily bag limit:

The possession limit does not apply to fish in the possession of:

- (1) a person who has an invoice or sales ticket showing the name and address of the seller, number of fish by species, date of the sale, and other information required on a sales ticket or an invoice.
- (2) for all wildlife resources (including fish) taken for personal consumption and

for which there is a possession limit, the possession limit shall not apply after the wildlife resource has reached its final destination.

It is unlawful for any person while fishing on or in public waters to have in possession fish in excess of the daily bag limit or fish within a protected length limit as established for those waters.

FRESHWATER DEVICES, MEANS AND METHODS

This section describes what fishing devices may be lawfully used to take fish from public freshwater and in what areas the devices may be used. Areas of the state where fish may be taken commercially from public fresh water are described on Page 16 – SALE OF FISH – FRESH WATER.

It is **unlawful** for any person to fish with more than 100 hooks on all devices combined or for any person to take, attempt to take, or possess fish caught by any device, means, or method other than as listed in this guide.

In community fishing lakes and in sections of rivers lying totally within the boundaries of state parks, game and nongame fish may be taken by pole and line only.

Channel and blue catfish may be taken only by pole and line (includes rod and reel), hand, trotline, jugline or throwline.

Nongame fish may be taken by pole and line (includes rod and reel), trotline, jugline, throwline, shad trawl, minnow seine, dip net, cast net, minnow trap, gig, umbrella net, speargun and spear or bow and arrow.

Cast Net: It is unlawful for any person to use a cast net exceeding 14 feet in diameter. Nongame fish only may be taken.

Dip Net: It is **unlawful** for any person to take **game fish** with a dip net except a dip net may be used to aid in the landing of fish caught on other legal devices.

Jugline: It is unlawful for any person to use a jugline with more than five hooks attached. Gear tags must be attached within six inches of the free floating device, are valid for 10 days after the date set out, and must include the number of the permit to sell nongame fish taken from public fresh water, if applicable. For commercial purposes, a jugline must be marked with an orange free floating device; for non-commercial purposes, a jugline must be marked with a white free

floating device. The use of a jugline is prohibited in Lake Bastrop, Bellwood Lake, Boerne City Park Lake, Lake Bryan, Lakes Coffee Mill and Davy Crockett in Fannin County, Dixieland Reservoir, Gibbons Creek Reservoir, Lake Naconiche, North Concho River from O.C. Fisher Dam to the Bell Street Dam, Lake Pflugerville in Travis County, South Concho River from Lone Wolf Dam to Bell Street Dam, Tankersley Reservoir in Titus County, Wheeler Branch Reservoir in Somervell County, community fishing lakes and in reservoirs or sections of rivers lying totally within the boundaries of a state park.

Hand Fishing: Fishing by the use of hands only and without any other fishing device such as gaff, pole hook, trap, or spear.

 May be used to take channel and blue catfish in fresh water only.

Lawful Archery Equipment: Only nongame fish, may be taken for commercial purposes.

Minnow Seine: It is unlawful for any person to use a minnow seine: which exceeds 20 feet in length; with mesh exceeding 1/2-inch square; or which is not manually operated. Nongame fish only may be taken.

Minnow Trap: It is unlawful for any person to use a minnow trap exceeding 24 inches in length or with a throat opening larger than one inch by three inches; or without a valid gear tag attached (tags are valid for 10 days). Nongame fish only may be taken.

Shad Trawl: It is **unlawful** for any person to use a shad trawl longer than 6 feet or with a mouth larger than 36 inches in diameter. A shad trawl may be equipped with a funnel or throat and must be towed by a boat or by hand. Nongame fish only may be taken.

Speargun and Spear: Nongame fish only may be taken. Not a legal means to take fish in a community fishing lake.

Throwline: It is unlawful for any person to use a throwline with more than five (5) hooks attached: or without a valid gear tag attached (tags are valid for 10 days). The use of a throwline is prohibited in Lake Bastrop, Bellwood Lake, Boerne City Park Lake, Lake Bryan, Lakes Coffee Mill and Davy Crockett in Fannin County, Dixieland Reservoir, Gibbons Creek Reservoir, Lake Naconiche, North Concho River from O.C. Fisher Dam to Bell Street Dam, Lake Pflugerville in Travis County, Tankersley Reservoir in Titus County, South Concho River from Lone Wolf Dam to Bell Street Dam, Wheeler Branch in Somerville County, community fishing lakes and in sections of rivers lying totally within the boundaries of a state park.

Trotline: It is **unlawful** for any person **to use a trotline:** with a mainline length exceeding 600 feet; without valid gear tags (gear tags must be attached within three feet of each end of the trotline and are valid only for 30 days after the date set out); with hook inter-

vals of less than three horizontal feet; with metallic stakes; with the main fishing line and attached hooks and stagings above the water's surface; or with more than 50 hooks.

The use of trotlines is prohibited in Pinkston Reservoir, Lake Bastrop, Lake Bryan, Gibbons Creek Reservoir, Fayette County Reservoir, Bellwood Lake, Boerne City Park Lake, Lakes Coffee Mill and Davy Crockett in Fannin County, Dixieland Reservoir, Lake Naconiche, North Concho River from O.C. Fisher Dam to Bell Street Dam, Lake Pflugerville in Travis County, Tankersley Reservoir in Titus County, South Concho River from Lone Wolf Dam to Bell Street Dam, Wheeler Branch in Somerville County, community fishing lakes and in reservoirs or sections of rivers lying totally within the boundaries of a state park.

Umbrella Net: It is unlawful for any person to use an umbrella net with the area within the frame exceeding 16 square feet; or without a valid gear tag attached (tags are valid for 10 days). Nongame fish only may be taken.

SALTWATER DEVICES, MEANS AND METHODS

It is unlawful to take gamefish on any device except pole and line (includes rod and reel). Nongame fish may be taken with lawful archery equipment, cast net (for bait only), gig, minnow seine (for bait only), perch trap (for bait only), pole and line (includes rod and reel), spear gun and spear, or trotline. Purse seines may be used for taking menhaden only.

In salt water, it is unlawful to fish with any device that is marked with a buoy made of a plastic bottle(s) of any color or size.

Cast Net: It is unlawful for any person to use a cast net exceeding 14 feet in diameter. Nongame fish only, to be used for bait only, may be taken.

Circle Hook: It is **unlawful** to fish for red snapper using any kind of hook other than a circle hook when using natural bait.

Minnow Seine: It is unlawful for any person to use a minnow seine which exceeds 20 feet in length. Nongame fish only, to be used for bait only, may be taken.

Perch Traps: For use in SALT WATER only.

- May be used to take NONGAME fish for bait only.
- May not exceed 18 cubic feet.

- Must be marked with a floating visible orange buoy not less than 6 inches in height and 6 inches in width. The buoy must have a GEAR TAG (see page 6) valid only for 30 days attached.
- Must be equipped with a degradable panel as described for crab traps (see pages 37-39).
- Buoys or floats may not be made of plastic bottle(s) of any color or size.
- It is unlawful to place any type of trap within the area in Cedar Bayou between a department sign erected where Mesquite Bay flows into Cedar Bayou and the department sign erected near the point where the pass empties into the Gulf of Mexico.

Purse Seine: Purse seines with not less than 1-1/2 inch stretched mesh, not including the bag, may be used only for taking menhaden from the third Monday in April through the first day in November. Purse seines for taking menhaden may not be used in any bay, river, pass or tributary, nor within one mile of any barrier, jetty, island or pass, nor within 1/2 mile offshore in the Gulf of Mexico. When using a purse seine to take menhaden, edible aquatic products may not exceed five percent by volume of the menhaden in possession.

Trotline: A non-metallic main fishing line with more than five (5) hooks attached and with each end attached to a fixture.

- May be used to take nongame fish, channel catfish and blue catfish.
- Red drum, spotted seatrout and sharks caught on a trotline may not be retained or possessed.
- Maximum Number of Trotlines Allowed:
 - It is unlawful to fish for commercial purposes with more than 20 trotlines at one time.
 - It is unlawful to fish for non-commercial purposes with more than one trotline at one time.

Tag Requirements:

- Must be used with valid GEAR TAGS (see page 6) which must be attached within 3 feet of the first hook at each end of the trotline.
- Construction and Design Restrictions:
 - The mainline length may not exceed 600 feet.
 - · May not use metallic stakes.
 - May not place the main fishing line and attached hooks and stagings above the water's surface.
 - Must be marked with yellow flagging attached to stakes or with a yellow floating buoy not less than 6 inches in height and 6 inches in width, attached to end fixtures.
 - Floats must be yellow.
 - Buoys or floats may not be made of plastic bottle(s) of any color or size.
 - May not be baited with other than natural bait (EXCEPT Sail Lines).
 Natural bait is whole or cut-up portion of a fish or shellfish or a whole or cut-up portion of plant material in its natural state, provided that none of these may be altered beyond cutting into portions.
 - · Hooks must be 3 feet apart.
 - May not be used with hooks other than circle-type hook (comparable to Mustad 11/O circle hook Model #39960ST) with point curved in and having a gap (distance from point to shank) of no more than 1/2 inch, and with the diameter of the circle not less than 5/8 inch (EXCEPT Sail Lines).
- · Placement and Location Restrictions:
 - May not be used in or on the waters of the Gulf of Mexico within the jurisdiction of this state;

- May not be placed closer than 50 feet from any other trotline, or set within 200 feet of the edge of the Intracoastal Waterway or its tributary channels.
- May not be used in Aransas County in Little Bay and the water area of Aransas Bay within one-half mile of a line from Hail Point on the Lamar Peninsula, then direct to the eastern end of Goose Island, then along the southern shore of Goose Island, then along the causeway between Lamar Peninsula and Live Oak Peninsula, then along the eastern shoreline of the Live Oak Peninsula past the town of Fulton, past Nine-Mile Point, past the town of Rockport to a point at the east end of Talley Island, including that part of Copano Bay within 1,000 feet of the causeway between Lamar Peninsula and Live Oak Peninsula.
- No trotline or trotline components (EXCEPT Sail Lines), including lines and hooks, but excluding poles, may be left in or on coastal waters between the hours of 1 p.m. on Friday through 1 p.m. on Sunday of each week, except that attended sail lines are excluded from the restrictions imposed by this clause. Under the authority of the Texas Parks and Wildlife Department Code. §66.206(b), in the event small craft advisories or higher marine weather advisories issued by the National Weather Service are in place at 8 a.m. on Friday, trotlines may remain in the water until 6 p.m. on Friday. If small craft advisories are in place at 1 p.m. on Friday, trotlines may remain in the water until Saturday. When small craft advisories are lifted by 8 a.m. on Saturday, trotlines must be removed by 1 p.m. on Saturday. When small craft advisories or higher marine weather advisories are still in place at 1 p.m. on Saturday, trotlines may remain in the water through 1 p.m. on Sunday. It is a violation to tend, bait or harvest fish or any other aquatic life from trotlines during the period that trotline removal requirements are suspended under this provision for adverse weather conditions. For purposes of enforcement, the geographic area customarily covered by marine weather advisories will be delineated by department policy.

SHRIMP

GENERAL REGULATIONS

LICENSE REQUIRED

- Commercial Shrimp Boat Captain's License
- Commercial Shrimp Boat License (Bay, Bait or Gulf)

(see pages 8 and 10-11)

To legally sport fish from a licensed commercial shrimp boat and to legally catch and retain fish species prohibited from sale, the commercial plates must be removed from the boat. While no commercial plates are on board, all sport fishing regulations apply including licenses, size, bag and possession limits. All commercial regulations apply when the commercial plates are on board.

It is unlawful to:

- take or attempt to take shrimp within the boundaries of any natural or man-made pass leading from the inside waters to the outside waters (Gulf of Mexico) of the state.
- use a trawl or fail to have the spreading devices on deck and the trawl bag untied at a time when shrimping is prohibited.
- possess a trawl that is too wide or has small mesh in an area where the trawl is prohibited. Such trawls may be possessed on vessels in port or in a marked channel going directly to or from an area in this state where the use of the trawl is permitted.
- head shrimp aboard a boat in inside waters.
- possess a device designed to catch fish or other aquatic life, including a shrimp trawl, in or on the public waters of the state where the use of the device is prohibited.
- catch and retain fish species prohibited from sale on a licensed commercial shrimp boat while the commercial plates are on board.
- retain a red drum, spotted seatrout or lightning whelk on board a licensed commercial shrimp boat if there is a trawl on board the boat.

It is **unlawful** for any person:

- aboard a vessel licensed as a commercial bay shrimp boat to off-load, transfer, sell, or barter any amount of live or dead shrimp to a person aboard another vessel;
- aboard a vessel to off-load, transfer, purchase, or barter from a person aboard

- a vessel licensed as a commercial **bay** shrimp boat any amount of live or dead shrimp;
- aboard a vessel licensed as a commercial bait shrimp boat to off-load, transfer, sell, or barter any amount of live or dead shrimp, except an amount of live or dead shrimp not to exceed two quarts per sport fisherman or one gallon (by volume) for two or more sport fishermen may be offloaded, transferred, sold, or bartered to a person aboard a sport fishing vessel; or
- aboard a vessel to off-load, transfer, purchase, or barter from a person aboard a vessel licensed as a commercial **bait** shrimp boat any amount of live or dead shrimp, except a person aboard a recreational fishing vessel may off-load, transfer, purchase, or barter an amount of shrimp not to exceed two quarts per sport fisherman or one gallon (by volume) for two or more recreational fishermen.

Commercial shrimp boat license plates must be prominently displayed as to be clearly visible from both sides of the boat.

Fresh shrimp may be held in possession only through open seasons and five days thereafter, **except** that bait dealers and sport fishermen may possess bait shrimp throughout the year.

The captain of a licensed commercial shrimp boat is required to hold a Commercial Shrimp Boat Captain's license.

Nongame fish and other aquatic products taken incidental to legal shrimp trawling operations may be retained provided each person that retains a lawful limit of fish has a current shrimp boat captain's license, or is the licensed owner of the shrimp boat, and:

- the total weight of aquatic products retained, in any combination, do not exceed 50% by weight of shrimp on a shrimping vessel; or
- from May 1 to Sept. 30 up to 1,500 live nongame fish not regulated by bag or size limit and/or 300 dozen ribbonfish may be retained daily for bait purposes only on board a vessel licensed for commercial bait shrimp fishing.

The taking of aquatic products of **illegal size** on board a licensed commercial shrimp boat engaged in the lawful taking of shrimp is not a violation if the aquatic products of unlawful size are returned to the waters from which taken in a manner to ensure their **best chance of survival**.

DISPLAY BOAT NUMBERS

All commercial shrimp boats are required to exhibit the vessel's documentation or registration number on the **port** and **starboard** sides of the deckhouse or hull and on an **appropriate weather deck**. The number in block Arabic numerals in contrasting color to the background must be at least 18 inches in height on vessels over 65 feet and 10 inches in height for all other vessels and be permanently attached.

METHOD OF NET MEASUREMENT

All total widths specified for commercial otter trawls, including try nets, are measured along the uninterrupted corkline from leading tip of door to leading tip of door, including any and all add-on devices or attachments to the corkline. All beam trawl widths are measured along the beam in its fully extended position. (See page 32.)

Mesh sizes specified for commercial trawls apply to the trawl, bag and trawl liner and are measured in inches of length between the two most widely separated knots in any consecutive series of five stretched meshes after the trawl has been placed in use.

SPECIAL REGULATIONS (Bay and Bait Shrimping)

A boat having on board or displaying a bait shrimp boat license must operate only under commercial bait shrimp regulations, including: 1) 200 pound daily limit; 2) maintaining 50% of the shrimp alive; 3) places authorized for bait shrimping; and 4) sale or unload to a bait shrimp dealer or sportsman. See Page 24 – GENERAL REGULATIONS.

A shrimp boat licensed both as a bay shrimp boat and a bait shrimp boat may not shrimp in both a major bay and any other water on the same calendar day during the period May 15 through July 15 (Spring Open Season).

A shrimp boat licensed both as a bay shrimp boat and a bait shrimp boat may not take more than 600 pounds of heads-on shrimp per calendar day during the period May 15 through July 15 (Spring Open Season).

WATERS DEFINED

Outside Waters—That part of the Gulf of Mexico extending from the shoreline seaward to nine nautical miles.

Inside Waters—All bays, passes, rivers or other bodies of water landward from the Gulf of Mexico. In these waters, the tide rises and falls and saltwater shrimp are found or migrate.

Major Bays (arranged geographically north to south)

- Sabine Lake (north of Cameron Causeway to the south of a line marked by the GIWW [Sabine Neches Canal/Sabine River] between the eastern most tip of Goat Island to the western most tip of Stewts Island)
- Trinity Bay (southward from a line extending from the mouth of Double Bayou in Chambers County to Double Bayou Channel Marker 14, to Separator C-2, to Point Barrow in Chambers County)
- Galveston Bay
- East Bay (westward from a line extending from Frozen Point to the GIWW Marker 12)
- Matagorda Bay (westward of a line extending from a location on the mainland where a line running immediately northwest [bearing 330 degrees] from Shellfish Marker A intersects the mainland; thence southeasterly to Shellfish Marker A located near the mainland, thence to Shellfish Marker B located near the end of Shell Island Reef, thence to the tide gauge located near the Matagorda Peninsula, and thence southeasterly [bearing 153 degrees] to the Matagorda Peninsula)
- East Matagorda Bay
- Tres Palacios Bay (south of a line from Grassey Point to the mouth of Pilkington Bayou)
- Espiritu Santo Bav
- Lavaca Bay (seaward of State Hwy. 35)
- San Antonio Bay (seaward of a line from McDowell Point to Mosquito Point)
- Aransas Bay
- Corpus Christi Bay (exclusive of the area bounded by a line extending from the GIWW at the southwest point of Dagger Island chain, along Dagger Island to the southeast tip of Ransom Island, then southeast to the westernmost point of land north of Marker 14 in the Corpus Christi Ship Channel)
- All exclusive of tributary bays, bayous and inlets, lakes and rivers.

Bait Bays include major bays and the following (arranged geographically north to south)

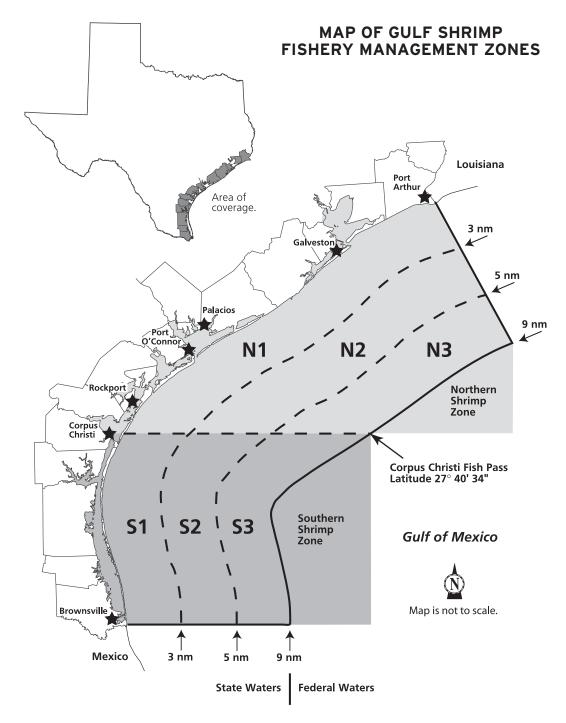
- Gulf Intracoastal Waterway (GIWW) exclusive of all tributaries
- Chocolate Bay
- West Bay (south and west of Interstate Hwy. 45 Causeway Bridge and the GIWW

inclusive of the area south of a line extending westward from the Interstate Hwy. 45 Causeway Bridge at Virgina Point, along the southern edge of Tiki Island to the northeastern tip of North Deer Island at Channel Marker 48)

- Trinity Bay (northward from a line extending from the mouth of Double Bayou in Chambers County to Double Bayou Channel Marker 14, to Separator C-2, to Point Barrow in Chambers County)
- The Old Brazos River (lying north of the GIWW in Brazoria County)
- Baroom Bay

- Upper Laguna Madre
- Alazan Bay
- Baffin Bay, and
- Lower Laguna Madre including the Brownsville Ship Channel

Nursery Areas (Those coastal waters not specifically named above as Major Bays or Bait Bays are considered Nursery Areas)—Includes tributary bays, bayous, inlets, lakes and rivers that provide growth and development environments for postlarval and juvenile shrimp. Does not include outside waters, major bays or bait bays.



OUTSIDE WATERS

Commercial Gulf-Shrimp Boats - Closed Seasons, Limits and Gear Restrictions

Closed Seasons:

- Federal Waters (from 9 nautical miles to 200 nautical miles from the Texas Coast), shrimping is closed:
 - from May 15** July 15**
 IMPORTANT NOTICE: The rules
 regarding the Summer Closed Season
 for Federal Waters off Texas may have
 changed prior to publication of this
 guide. For current rules, please call the
 National Marine Fisheries Service at
 (727) 824-5305 or contact your nearest
 TPWD Law Enforcement office.
- Within 5 nautical miles of the Texas coast (Zones N1, N2, S1, S2), shrimping is closed:
 - at night (30 minutes after sunset to 30 minutes before sunrise)
 - from Dec. 1 Feb. 15
- Within 5 nautical miles of the Texas coast in the South Zone (Zones S1, S2), shrimping is closed:
 - from Feb. 16 May 15**
- Within 9 nautical miles of the Texas coast (Zones N1, N2, N3, S1, S2, S3), shrimping is closed:
 - from 30 minutes after sunset May 15** to 30 minutes after sunset July 15**

**SPECIAL NOTICE: These dates may be changed by the department providing 72 hours public notice on new closing dates and 24 hours notice on new opening dates.

Net Limitations:

- Net Type I:
 - Trawl Size: Otter trawls must have doors at least 3 feet long as measured along the door centerline from leading tip of door to trailing edge of door; and each net cannot exceed any of the following dimensions as measured along an uninterrupted corkline from leading tip of door to leading tip of door including any and all add-on devices or attachments to the corkline.

· Net Dimensions:

Door Length (ft.)	Total Width (ft.)
3' or more but less than 4'	71'
4' or more but less than 5'	73'
5' or more but less than 6'	75'
6' or more but less than 7'	77'
7' or more but less than 8'	79'
8' or more but less than 9'	81'
9' or more but less than 10'	83'
10' or more but less than 11'	85'
11' or more but less than 12'	87'
12' or more	89'

Net Type II:

 Trawl Size: Otter trawls must have doors at least 3 feet long as measured along the door centerline from leading tip of door to trailing edge of door; and each net cannot exceed any of the following dimensions as measured along an uninterrupted corkline from leading tip of door to leading tip of door including any and all add-on devices or attachments to the corkline.

Net Dimensions:

Door Length (ft.)	Total Width (ft.)
3' or more but less than 4'	40'
4' or more but less than 5'	42'
5' or more but less than 6'	44'
6' or more but less than 7'	46'
7' or more but less than 8'	48'
8' or more but less than 9'	50'
9' or more but less than 10'	52'
10' or more	54'

· Seabob Net:

 Trawl Size: Otter trawls must have doors at least 3 feet long as measured along the door centerline from leading tip of door to trailing edge of door; and each net cannot exceed any of the following dimensions as measured along an uninterrupted corkline from leading tip of door to leading tip of door including any and all add-on devices or attachments to the corkline.

Net Dimensions:

Door Length (ft.)	Total Width (ft.)
3' or more but less than 4'	48'
4' or more but less than 5'	50'
5' or more but less than 6'	52'
6' or more but less than 7'	54'
7' or more but less than 8'	56'
8' or more but less than 9'	58'
9' or more but less than 10'	60'
10' or more	62'

- Try Nets (Gulf and Inshore Bay Shrimping):
 - · Otter Trawls:
 - Total width: 21 feet
 - · Doors: 450 square inches
 - Beam Trawls: May not exceed 10 feet in width
- Try Nets (Inshore Bait Shrimping):
 - · Otter Trawls:
 - Total width: 12 feet
 - · Doors: 450 square inches
 - Beam Trawls: May not exceed 5 feet in width

See tables on pages 28-29 for open seasons, limits and requirements for the Southern and Northern Zones for Commercial Gulf-Shrimp Boats.

OUTSIDE WATERS

SOUTHERN SHRIMP ZONE (South of a line from the Corpus Christi Fish Pass [Latitude 27° 40' 34"] to the Mexican Border)

	The State Outsic	de Waters of the	The State Outside Waters of the Southern Shrimp Zone are OPEN TO SHRIMPING as follows:	e OPEN TO SHRIMP	ING as follows:	
	Map Segments (see pg. 25)	Location	Season (Dates)	Hours	Limits	Trawl Requirements
əuoz	S3	5-9 nautical miles	July 16** - Nov. 30 Dec. 1 - May. 15**	Day and Night	Bag: No Limit Size: No Limit	• Number of trawls: No Limit • Mesh Size: Not less than 8-3/4 inches over 5 stretched
Shrimp Z	S2	3-5 nautical miles	July 16** - Nov. 30	30 min. before sunrise to 30 min. after sunset		mesnes • Trawl Size: No Limit • Approved BRDs [‡] are required • Approved TEDs [‡] are required (FEDERAL REGULATION)
Southern	51	Inside 3 nautical miles	July 16** - Nov. 30	30 min. before sunrise to 30 min. after sunset	Bag: No Limit Size: No Limit	 Number of trawls: No more than 2 Mesh Size: Not less than 8-3/4 inches over 5 stretched meshes Trawl Size: Net Type I (see pg. 27) Approved BRDs[†] are required Approved TEDs[‡] are required (FEDERAL REGULATION)
_						

**SPECIAL NOTICE: These dates may be changed by the department providing 72 hours public notice on new closing dates and 24 hours notice on new opening dates.
† BRD means Bycatch Reduction Device † TED means Turtle Excluder Device

OUTSIDE WATERS

NORTHERN SHRIMP ZONE (North of a line from the Corpus Christi Fish Pass [Latitude 27° 40' 34"] to the Louisiana Border)

	The State Outsi	de Waters of the	The State Outside Waters of the Northern Shrimp Zone are OPEN TO SHRIMPING as follows:	e OPEN TO SHRIMP	ING as follows:	
	Map Segments (see pg. 25)	Location	Season (Dates)	Hours	Limits	Trawl Requirements
	N3	5-9 nautical miles	July 16** - Nov. 30 Dec. 1 - May 15**	Day and Night	Bag: No Limit Size: No Limit	 Number of trawls: No Limit Mesh Size: Not less than 8-3/4 inches over 5 stretched
	onoZ qmi	3-5 nautical miles	Feb. 16 - May 15** July 16** - Nov. 30	30 min. before sunrise to 30 min. after sunset		 mesnes Trawl Size: No Limit Approved BRDs[‡] are required Approved TEDs[‡] are required
, , ,,,,,,,,,,,,,,,,,,,,,,,,,,,,,,,,,,	Northern Sh	Inside 3 nautical miles	Feb. 16 - May 15** July 16** - Nov. 30	30 min. before sunrise to 30 min. after sunset	Bag: No Limit Size: No Limit	 Number of trawls: No more than 2 Mesh Size: Not less than 8-3/4 inches over 5 stretched meshes Trawl Size: Net Type I (see pg. 27) Approved BRDs[†] are required Approved TEDs[‡] are required
	N1, N2 & N3	Seabobs	Dec. 1 - May 15** July 16** - Nov. 30	30 min. before sunrise to 30 min. after sunset	No person catching seabobs may catch or have on board a boat any other species of shrimp which exceed 10%, in weight or number of the entire catch.	 Number of trawls: No more than 1 Mesh Size: 6-1/2 inches over 5 stretched meshes Trawl Size: Seabob Net (see pg. 27) Approved BRDs[‡] are required Approved TEDs[‡] are required (FEDERAL REGULATION)
	ILON IVIDEDES	CF. Those dates m	***CDECIAL NOTICE: Those acts of view acts to acts	+400ml	وم من مناطبه عيب	donartmonth of the political professional pr

**SPECIAL NOTICE: These dates may be changed by the department providing 72 hours public notice on new closing dates and 24 hours notice on new opening dates.
† BRD means Bycatch Reduction Device # TED means Turtle Excluder Device

INSIDE WATERS

Commercial Bay-Shrimp Boats - Seasons, Limits and Gear Restrictions (Major Bays Only)

Location	Season (Dates)	Hours	Limits	Trawl Requirements
Major Bays	Spring Open Season May 15 - July 15	30 min. before sunrise to 2 p.m.	Bag: 600 pounds Size: No Limit	 Main Net: No more than 1 net may be used at any one time as a main net. Mesh Size: 6-1/2 inches over 5 stretched meshes Trawl Size: Net Type II (see pg. 27) (Beam trawls used as the main trawl cannot exceed 25 feet in width.) Approved BRDs[†] are required. Approved TEDs[‡] are required (FEDERAL REGULATION).
Major Bays	Fall Open Season Aug. 15 - Nov. 30	30 min. before sunrise to 30 min. after sunset	Bag: No Limit Size: <u>Aug. 15 – Oct. 31:</u> 50 h-o/lb* <u>Nov. 1 – Nov. 30:</u> No Limit	 Main Net: No more than 1 net may be used at any one time as a main net. Aug. 15 - Oct. 3!: Mesh Size: Not less than 8-3/4 inches over 5 stretched meshes Nov. 1 - Nov. 30: Mesh Size: 6-1/2 inches over 5 stretched meshes Approved BRDs† are required Approved TEDs* are required (FEDERAL REGULATION). Trawl may not exceed 95 ft. in total width.
Major Bays – Only south of the Colorado River	Winter Open Season Feb. 1 – April 15	30 min. after sunset to 30 min. before sunrise	Bag: No Limit Size: No Limit	 Main Net: No more than 1 net may be used at any one time as a main net. Mesh Size: 6-1/2 inches over 5 stretched meshes Trawl Size: Net Type II (see pg. 27) (Beam trawls used as the main trawl cannot exceed 25 feet in width.) Approved BRDs[†] are required. Approved TEDs[‡] are required (FEDERAL REGULATION).
† BRD means Byc	† BRD means Bycatch Reduction Device	‡ TED meal	means Turtle Excluder Device	* h-o means heads on

INSIDE WATERS

Commercial Bait-Shrimp Boats – Seasons, Limits and Gear Restrictions (Major Bays and Bait-Bays)

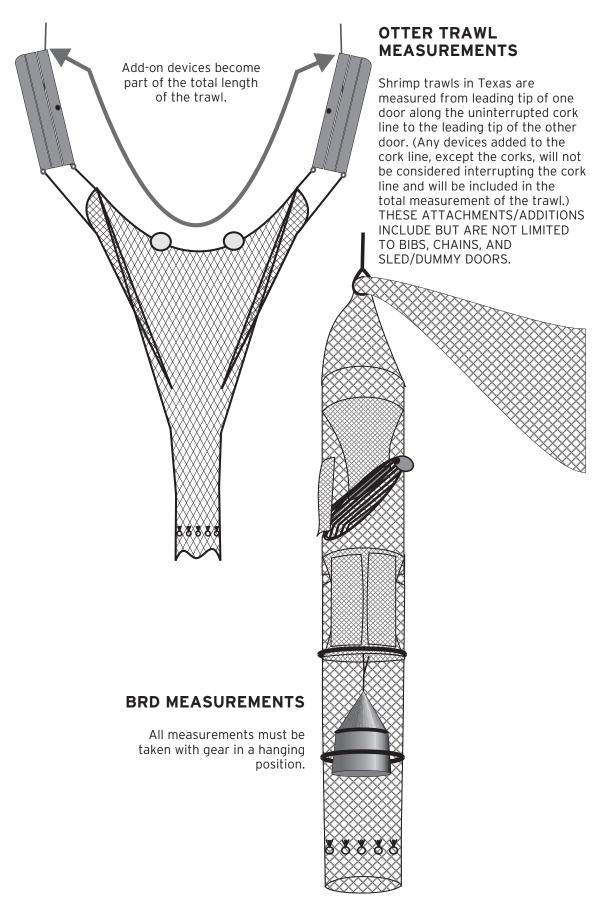
Location	Season (Dates)	Hours	Limits	Trawl Requirements
Major Bays and Bait Bays	Year-round	Aug. 15 - Mar. 31: 30 min. before sunrise to 30 min. after sunset Apr. 1 - Aug. 14: 30 min. before sunrise to 2 p.m.	Bag: 200 pounds Size: No Limit Special Requirements: Nov. 15 - Aug. 15: at least 50% of the onboard catch must be kept in a live condition. Aug. 16 - Nov. 14: all shrimp must have heads attached.	 Main Net: No more than 1 net may be used at any one time as a main net. Mesh Size: 6-1/2 inches over 5 stretched meshes Trawl Size: Net Type II (see pg. 27) (Beam trawls used as the main trawl cannot exceed 25 feet in width.) Approved TEDs* are required (FEDERAL REGULATION).

Nueces County Laguna Madre Special Commercial Bait-Shrimping Regulations

- All year in the Gulf Intracoastal Waterway between markers 17 and 57 in the Laguna Madre in Nueces County, commercial bait-shrimp boats may take bait-shrimp from 1 a.m. to 30 minutes before sunrise each day with a legal beam trawl only.
- of Pita Island; then continuing on a line to the southernmost point on the westerly most spoil island bordering the north side of the New Humble Channel (commonly referred to as Hap's Channel); then continuing on a line along the north edge of the New Humble Channel (commonly referred to as Hap's Channel) to its junction with line starting on the mainland at the most northeasterly point on the north side of the entrance of Whiteley Channel then proceeding in a straight line to the north end It is unlawful for any person to take or attempt to take shrimp with a trawl at any other time or in any other place in the Laguna Madre in Nueces County north of a the Gulf Intracoastal Waterway; then continuing on a straight line to the Nueces/Kleberg County line marker on Padre Island.

† BRD means Bycatch Reduction Device

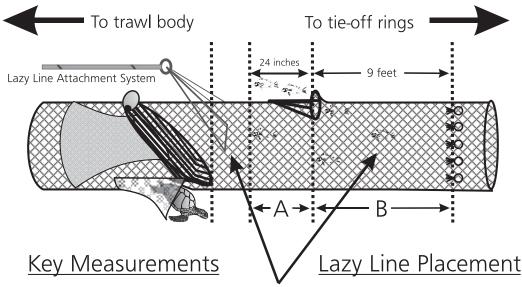
* TED means Turtle Excluder Device



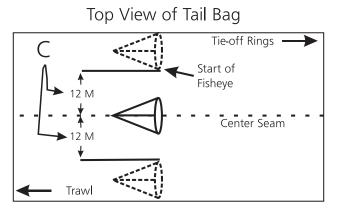
For additional information on specifications for trawls, BRDs and TEDs, call the nearest Coastal Law Enforcement office (see back cover).

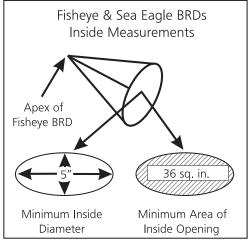
Diagrams are derived from images provided by the National Marine Fisheries Service.

FISHEYE AND SEA EAGLE BRDs



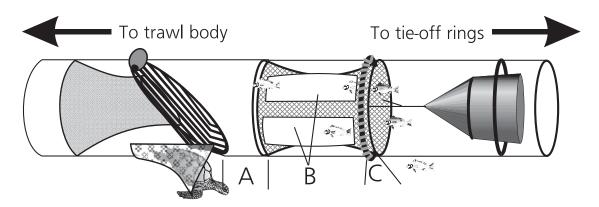
- A. Fisheye opening may not be placed less than 24 inches behind lazy line attachment system.
- B. Fisheye opening must be less than 9 ft. from the cod end tie-off rings.
- C. Fisheye may not be placed more than 12 meshes either side of the center seam of the tail bag.
- Lazy lines, choker straps, elephant ears, rings and other lines may be placed in these areas.
- Fisheye opening may not be obstructed by any ropes, rings, elephant ears or straps.



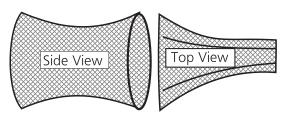


For additional information on specifications for trawls, BRDs and TEDs, call the nearest Coastal Law Enforcement office (see back cover).

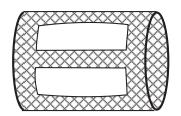
JONES-DAVIS BRD



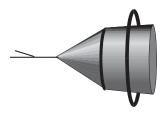
Components



Funnel Section



Escape Openings (Openings are cutouts in the body of the trawl tail bag)



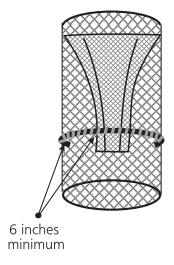
Jones-Davis Cone Stimulator



Semi-rigid Hoop

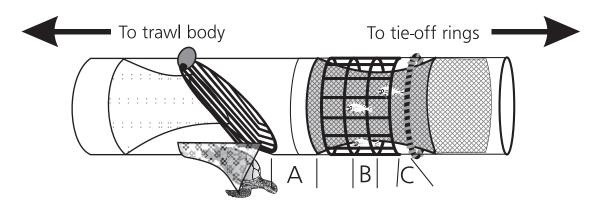
Key Measurements

- A. Leading edge of the Escape Opening must be within 18 inches of the posterior edge of the TED grid.
- B. BRD escape opening should total a minimum of 864 sq. in.
- C. Clearance between the 28-inch hoop and the side of the funnel, when hanging, should be at least 6 inches.

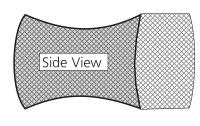


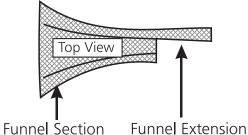
For additional information on specifications for trawls, BRDs and TEDs, call the nearest Coastal Law Enforcement office (see back cover).

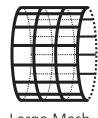
LARGE MESH EXTENDED FUNNEL BRD



Components







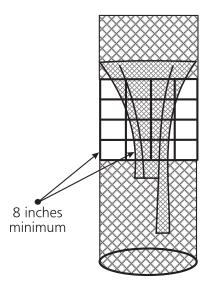
Large Mesh Escape Section



Semi-rigid Hoop

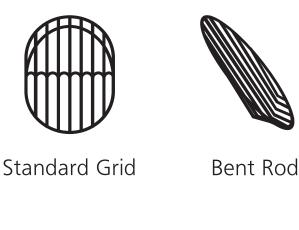
Key Measurements

- A. BRD funnel should not be more than 14 inches from the posterior edge of the TED grid.
- B. Mesh size of the Large Mesh Escape Section should be between 4 and 5 inches on a side.
- C. Clearance between the posterior edge of the large mesh escape section and the funnel, when hanging, should be at least 8 inches.

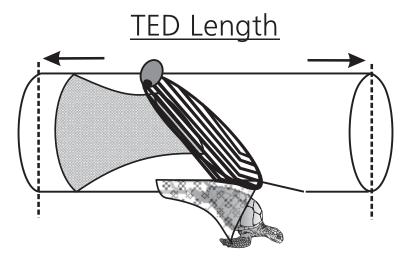


For additional information on specifications for trawls, BRDs and TEDs, call the nearest Coastal Law Enforcement office (see back cover).

APPROVED TED DESIGNS







If webbing immediately around TED has a mesh size smaller than allowed for the trawl, such webbing may not be greater than 60 total stretched meshes in length.

For additional information on specifications for trawls, BRDs and TEDs, call the nearest Coastal Law Enforcement office (see back cover).

CRABS

NOTE: It is unlawful to place, fish or leave a crab trap component in the coastal waters of the state from Feb. 15-24, 2013.

- There are no public salt waters, seasons or times closed to the taking and retaining of crabs and ghost shrimp, EXCEPT as provided in this guide.
- It is lawful to take, attempt to take or possess crabs and ghost shrimp by means, in numbers, and of sizes ONLY as described below.

BAG, POSSESSION AND LENGTH LIMITS

Blue crab

- · Daily Bag: No limit
- · Possession: No limit
 - Except that not more than 5% by number, of undersized blue crabs may be possessed for <u>bait purposes only</u> and must be placed in a separate container.
 - May not possess egg-bearing (sponge) crabs.
 - May not possess a female crab that has its abdominal apron detached.
- · Minimum Length: five inches
 - Measured across the widest point of the body from tip of spine to tip of spine (see page 19).

Stone crab (right claw only)

- · Daily Bag: No limit
- · Possession: No limit
 - Only the right claw may be retained or possessed.
 - The body of the stone crab must be returned immediately to the water from which it was taken.
- Minimum Length: 2-1/2 inches claw measurement
 - Measured from the tip of the immovable claw to the first joint behind the claw (see page 19).

DEVICES AND RESTRICTIONS

Crab Line: A baited line with no hook attached.

- Must be marked with a white floating buoy not less than 6 inches in height, 6 inches in length and 6 inches in width.
- Buoys must be marked with a commercial crab fisherman's license plate number in letters of a contrasting color at least 2 inches high attached to the trap.
- Buoys or floats may not be made of plastic bottle(s) of any color or size.

Crab Traps:

- May only remove crab traps from the water or remove crabs from crab traps during the period from 30 minutes before sunrise to 30 minutes after sunset.
- Maximum Number of Traps Allowed:
 - Only 200 crab traps at a time may be used while fishing under the authority of a commercial crab fisherman's license.
 - Only 20 crab traps at a time may be used while fishing under the authority of a commercial finfish fisherman's license.
- <u>Tag Requirements</u>: Must be used with a valid GEAR TAG (see page 6) attached within 6 inches of the buoy.
- <u>Construction and Design Restrictions</u> (See Page 39):
 - · May not exceed 18 cubic feet.
 - Must be equipped with at least two escape vents in each crab-retaining chamber and located on the outside trap walls.
 - Escape vents must be at least 2-3/8 inch in diameter.
 - Must be marked with a white floating buoy not less than 6 inches in height, 6 inches in length and 6 inches width.
 - Crab traps fished under the authority of a commercial crab fisherman's license must have buoys marked with a commercial crab fisherman's license plate number in letters of a contrasting color at least 2 inches high attached to the trap.
 - Crab traps fished under the authority of a commercial finfish fisherman's license must have buoys marked with a commercial finfish fisherman's license plate number preceded with the letter "F" in letters of a contrasting color at least 2 inches high attached to the trap.
 - Buoys or floats may not be made of plastic bottle(s) of any color or size.
 - Must be equipped with a degradable panel.
 A trap is considered to have a degradable panel if one of the following methods is used in construction of the trap:
 - the trap lid tie-down strap is secured to the trap at one end by a simple loop of untreated jute twine (comparable to Lehigh brand #530), sisal twine (comparable to Lehigh brand #390) or untreated steel wire with a diameter of 20 gauge or smaller. The trap lid must be secured so that when the twine or wire degrades, the lid will no longer be securely closed; or
 - the trap contains at least one sidewall, not including the bottom panel, with a rectangular opening no smaller

- in either dimension than 3 inches by 6 inches. Any obstruction placed in this opening may not be secured in any manner EXCEPT it may be laced, sewn, or otherwise obstructed by a single length of untreated jute twine (comparable to Lehigh brand #530), sisal twine (comparable to Lehigh brand #390) or untreated steel wire with a diameter of 20 gauge or smaller knotted only at each end and not tied or looped more than once around a single mesh bar. When the twine or wire degrades, the opening in the sidewall of the trap will no longer be obstructed; or
- the obstruction may be loosely hinged at the bottom of the opening by no more than two untreated steel hog rings and secured at the top of the obstruction in no more than one place by a single length of untreated jute twine (comparable to Lehigh brand #530), sisal twine (comparable to Lehigh brand #390) or untreated steel wire with a diameter of 20 gauge or smaller. When the twine or wire degrades, the obstruction will hinge downward and the opening in the sidewall of the trap will no longer be obstructed.
- Placement and Location Restrictions:
 - May not place a crab trap or portion thereof closer than 100 feet from any other crab trap, EXCEPT when traps are secured to a pier or dock.
 - May not fish a crab trap in public fresh waters.
 - May not fish a crab trap within 200 feet of a marked navigable channel in Aransas County; and in the water area of Aransas Bay within one-half mile of a line from Hail Point on the Lamar Peninsula, then direct to the eastern end of Goose Island, then along the southern shore of Goose Island, then along the eastern shoreline of the Live Oak Peninsula past the town of Fulton, past Nine Mile Point, past the town of Rockport to a point at the east end of Talley Island including that part of Copano Bay within 1,000 feet of the causeway between Lamar Peninsula and Live Oak Peninsula.

- May not possess, use or place more than three crab traps in waters north and west of Highway 146 where it crosses the Houston Ship Channel in Harris County.
- May not use or place more than three crab traps in public waters of the San Bernard River north of a line marked by the boat access channel at Bernard Acres.
- Baiting Crab Traps: It is unlawful to use any part of a game fish for bait, except for processed catfish heads used as crab-trap bait by a licensed crab fisherman, provided the catfish is obtained from an aquaculture facility permitted to operate in the United States. A person who uses catfish as bait under this subparagraph shall, upon the request of a department employee acting within the scope of official duties, furnish appropriate authenticating documentation, such as a bill of sale or receipt, to prove that the catfish was obtained from a legal source.

Other Devices:

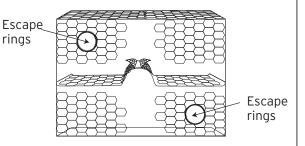
- Devices legally used for taking of fresh or saltwater fish or shrimp may be used to take crab if operated in places and at times authorized by a proclamation of the Texas Parks and Wildlife Commission or the Texas Parks and Wildlife Department Code.
- See applicable pages in this guide to determine authorized uses, places and times for other legal devices.

ARANSAS NATIONAL WILDLIFE REFUGE -SPECIAL REGULATIONS

Beginning March 1, 2009 the Aransas National Wildlife Refuge began enforcing a no commercial crabbing regulation within refuge marshes. For more information contact the Aransas National Wildlife Refuge at (361) 286-3559.

ESCAPE RINGS

A crab trap must be equipped with at least two escape vents in each crabretaining chamber and located on the outside trap walls (saltwater perch traps are not required to be equipped with escape rings). Escape vents must be at least 2-3/8 inches in diameter.



DEGRADABLE PANELS

A crab trap and a saltwater perch trap must be equipped with a degradable panel. A trap is considered to have a degradable panel if one of the following methods is used in construction of the trap:

Option 1	The lid tie-down strap is hooked into a LOOP of approved material.	
Option 2	The lid tie-down strap is hooked into a BRIDLE of approved material.	
Option 3	A hole (minimum of 3 in. x 6 in.) may be cut in the trap sidewall AND EITHER	
	a. The hole is laced over with a single strand of approved material; OR b. Wire mesh is laced into the hole with a single strand of approved material; OR	
	c. The hole is covered by a hinged door tied once at the top with a single strand of approved material.	

OYSTERS

NOTICES -

- 1. As authorized by Section 3 of SB 932, the executive director of the department may close an oyster area upon finding that the area is being overworked or damaged, or if the area needs to be receeded or restocked. Information on closures will be available at all TPWD offices.
- 2. A Harvester/Shell Recovery Tag must be affixed to the outside of each sack of oysters at the time of harvest, in the location of harvest, contain information required by the Department of State Health Services under the National Shellfish Sanitation Program, and remain affixed during transportation of the oysters to a dealer.
- 3. The appropriate Harvester/Shell Recovery Tag (green or white) must be affixed to the sack regardless of the season or whether the requirements of 25 TAC §241.57 (relating to Molluscan Shellfish Harvesting and Handling) apply.

Commercial Oystering Seasons—Nov. 1 through Apr. 30 except in all private leases with permits from the Texas Parks and Wildlife Department where there is no closed season. During open season, oysters may be taken only from sunrise to 3:30 p.m.

Commercial Oyster Limits—No oyster boat may take more than 50 sacks of oysters per boat per day, and may possess no more than six sacks (equivalent of two barrels) of unculled oysters. A sack is defined as 110 pounds of oysters (including the sack).

Legal Size Limits—Three (3) inches (greatest length of shell) or larger. Oysters 3/4 inch to 3 inches are to be culled and returned to reef from which taken; provided, however, that each cargo may contain not more than 15 percent of oysters of this size. Not more than six sacks of unculled oysters are permitted on board while on a reef.

Legal Means and Methods—It is unlawful while taking or attempting to take oysters for pay or the purpose of sale, barter or exchange or any other commercial purpose to use more than one dredge, use a dredge which exceeds 48 inches in width and a twobarrel capacity, have more than one dredge connected in any manner to a winch, chain or other lifting device during the open public season; or have any additional dredge(s) on board unless secured below deck, to the wheelhouse or to the deck in such a manner as to be lashed, tied, shackled or chained as to prevent its immediate use. Commercial oyster boats limited to not more than 50 sacks of legal size oysters.

Special Provisions-Oysters may be taken only from waters approved by the State Commissioner of Health.

New Laws: The penalty for a commercial oyster boat taking oysters in a closed area has increased to a Parks and Wildlife Class "A" Misdemeanor (see criminal penalties section) and everyone on the vessel will be in violation.

The harvesting, shucking, processing and sale of oysters must conform to all regulations specified by the Texas Department of State Health Services.

MUSSELS AND CLAMS

A moratorium on the sale of new licenses is in effect for the Texas commercial freshwater mussel fishery. A commercial mussel or clam fisherman's license can only be obtained by a person who held a resident or non-resident commercial mus-

sel or clam fisherman's license valid for the 2003-2004 or 2004-2005 license years or who obtained a commercial mussel or clam fisherman's license between Sept. 1, 2005 and May 1, 2006. For additional information, please call (512) 389-4444.

SEA TURTLES AND OTHER AQUATIC LIFE

It is unlawful for any person to knowingly take, kill or disturb any **sea turtle** or **sea turtle eggs** in the State of Texas. To report stranded sea turtles or nests, please call 1-866-TURTLES.

There is no open season in any county for ALL MARINE MAMMALS INCLUDING PORPOISES, DOLPHINS AND WHALES.

Any other aquatic life (except threatened and endangered species) not addressed in this guide may be taken only by hand or with the devices defined as lawful for taking fish, shrimp, oysters or crabs in places and at times as provided in this guide.

CRIMINAL PENALTIES AND CIVIL VALUE RECOVERY

If you violate fish and wildlife laws, in addition to civil restitution you may:

- be fined (Class C \$25-\$500; Class B \$200-\$2,000;
 Class A \$500-\$4,000; State Jail Felony, \$1,500-\$10,000);
- · be jailed (Class B and higher offenses);
- face automatic suspension or revocation of licenses for up to five years;
- forfeit hunting gear, including firearms, used to commit a violation.

CIVIL RESTITUTION: In addition to the criminal penalty for hunting and fishing violations, the department will seek the civil recovery value for the loss or damage to wildlife resources. The civil restitution cost is payable to Texas Parks and Wildlife Department and is in addition to the fine assessed by the court. Failure to pay the civil recovery value will result in the department's refusal to issue a license, tag, or permit. An individual who hunts or fishes after the refusal commits a Class A misdemeanor which is punishable by a fine not less than \$500 or more than \$4,000; punishment in jail not to exceed one year; or both fine and confinement.

LICENSE REINSTATEMENT: A person who seeks reinstatement of license privileges following license revocation or denial must apply for license privilege reinstatement and pay a \$100 application fee. For questions concerning civil restitution call (512) 389-4630.

IMPORTANT NOTE: Texas is now a member of the Interstate Wildlife Violator Compact (IWVC). The IWVC is a multi-state compact that allows member states to share information about wildlife violators and to deny licensure to persons who have failed to comply with conservation law in member states. For example, if a person has had their hunting, fishing or trapping privileges suspended in one member state, the suspension may be recognized by any member state. For more information call (512) 389-4383.

WHERE TO GET INFORMATION AND LICENSES

Texas Parks and Wildlife Department Regional and Field Law Enforcement Offices

ABILENE, 281 North Willis (79603) (325) 673-3333 AMARILLO, 203 West 8th, Suite #200, LB14006 (79101) (806) 379-8900

BEAUMONT, 5550-K Eastex Freeway (77708) (409) 892-8666

BROWNSVILLE, 5460 Paredes Line Road, Suite 201 (78526) (956) 546-1952

BROWNWOOD, 301 Main, Suite D (76801) (325) 646-0440

COLLEGE STATION, 12845 FM 2154 (Wellborn Road), Suite 160 (77845) (979) 696-4148

CORPUS CHRISTI, 5541 Bear Lane, Suite 232 (78405) (361) 289-5566

EL PASO, 401 East Franklin, Suite 520 (79901) (915) 834-7050

FORT WORTH, 5400 Airport Freeway, Suite E (76117) (817) 831-3128

GARLAND, 346 Oaks Trail, Suite 100 (75043) (972) 226-9966

HOUSTON (NORTH), 350 North Sam Houston Pkwy E., Suite 100 (77060) (281) 931-6471

HOUSTON (SOUTH), 10101 Southwest Frwy, #206 (77074) (713) 779-8977

KERRVILLE, 309 Sidney Baker South (78028) (830) 257-7611

LAMARQUE, 14037 Delany Road (77568) (409) 933-1947 LAREDO, 5119 Bob Bullock Loop (78041) (956) 718-1087

LUBBOCK, 1702 Landmark Lane, Suite 1 (79415) (806) 761-4930

LUFKIN, 4100 S. Medford Drive, Suite 204B (75901) (936) 632-1311

MIDLAND, 4500 West Illinois, Suite 307 (79703) (432) 520-4649

MT. PLEASANT, 212 South Johnson (75455) (903) 572-7966

ROCKPORT, 715 South Highway 35 (78382) (361) 790-0312

RUSK, 580 West 6th Street (75785) (903) 683-2511

SAN ANGELO, 3407 South Chadbourne (76903) (325) 651-4844

SAN ANTONIO, 858 West Rhapsody (78216) (210) 348-7375

TEMPLE, 3615 So. General Bruce Drive (76504) (254) 778-2851

TYLER, 3330 South Southwest Loop 323 (75701) (903) 534-0388

VICTORIA, 2805 N. Navarro, Suite 600A (77901) (361) 575-6306

WACO, 1601 East Crest Drive (76705) (254) 867-7951

WICHITA FALLS, 100 Fremar Valley (76301) (940) 723-7327

COMMERCIAL FISHING LICENSE LIMITED ENTRY AND BUYBACK PROGRAMS

For further information regarding any commercial license management program or license buyback program contact: Art Morris, Texas Parks and Wildlife Department, Coastal Fisheries Division, Natural Resources Center, 6300 Ocean Drive, Suite 2500, Corpus Christi, TX 78412, (361) 825-3356, e-mail: art.morris@tpwd.state.tx.us.

Texas Parks and Wildlife Department Website: www.tpwd.state.tx.us

Operation Game Thief

Texas Parks and Wildlife Department • 4200 Smith School Road • Austin, Texas 78744 STOP POACHING! FOR 24-HOUR REPORTING OF VIOLATIONS, you may call: (800) 792-GAME; AUSTIN – (512) 389-4848; HOUSTON – (281) 842-8100

TOLL FREE INFORMATION (Monday through Friday, 8 a.m. to 5 p.m.)

For information concerning fishing regulations or other subjects related to TPWD. (800) 792-1112 (general information) OR (512) 389- + extension #

#4820 Hunting & Fishing Licenses #4626 Law Enforcement - Hunting #4853 Law Enforcement - Fishing #4828 Boat Registration #2011 Coastal Fisheries #4444 Inland Fisheries #4726 Pollution #4647 Scientific Permit #4628 Commercial Licenses




This digest will be revised as new regulations become effective. Note the date on the front cover and make sure you have the latest issue. For further information, please contact your local game warden or Texas Parks and Wildlife Department.

Life's better outside.®

Recreational Fishing Regulations for Gulf of Mexico Federal Waters

Updated 7/3/12



For Species Managed by the Gulf of Mexico Fishery Management Council



Gulf of Mexico Fishery Management Council

2203 N. Lois Avenue Suite 1100 Tampa, FL 33607

Tel: 813-348-1630 Fax: 813-348-1711 Email: gulfcouncil@gulfcouncil.org Web site: www.gulfcouncil.org

About the Gulf of Mexico Fishery Management Council

he Gulf of Mexico Fishery Management Council is one of eight regional Fishery Management Councils established by the Fishery Conservation and Management Act of 1976. The Council prepares fishery plans, which are designed to manage fishery resources within the 200-mile limit of the Gulf of Mexico.

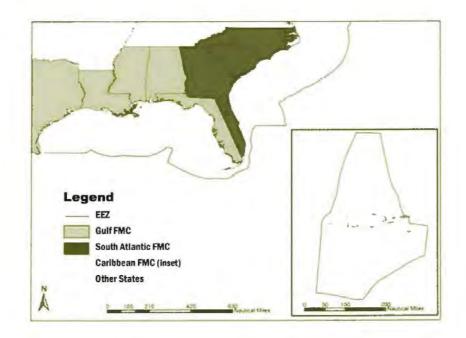
The Council consists of 17 voting members: the Southeast Regional Administrator of the National Marine Fisheries Service (NMFS) (or his designee), the directors of the five Guif state marine resource management agencies (or their designees), and 11 members who are nominated by the state governors and appointed by the Secretary of Commerce. Appointments are three year terms with a maximum of three consecutive terms. In addition, there are four nonvoting members representing the U.S. Coast Guard, U.S. Fish and Wildlife Service, Department of State, and the Gulf States Marine Fisheries Commission.

The Council meets five times a year at various locations around the Gulf coast. When reviewing potential rule changes, the Council draws upon the services of knowledgeable people from other state and federal agencies, universities, and the public, who serve on panels and committees.

Public hearings are held throughout the Gulf coast before the takes final action on proposed rule changes. Public testimony is also heard during the meeting at which final action is scheduled. Proposed rule changes are then submitted to NOAA Fisheries Service for further review and approval before implementation.

Table of Contents

Recreational Regulations for Snapper and Grouper	4
Coral/Other Species	7
Other Federal Recreational Regulations	8
Additional Rules	9
Recreational Permit Requirements	10
Special Pull-Out Section (Abbreviated Regulations)	11
Measurement Guidelines	15
Marine Sanctuaries and Closed Areas	16
Important Numbers	22



Recreational Fishing Regulations

Reef Fish			
Species	Minimum Size Limit	Season	Daily Bag Limit
Snappers			
Red Snapper	16" total length	Red snapper season June 1- July 16 (will close 12:01 a.m. July 17).	2 per person
Vermilion Lane	10" total length 8" total length	Year round Year round	20 per person within the 20-reef combined total
Gray/Mangrove Mutton Yellowtail Cubera Queen Blackfin Silk Wenchman	12" total length 16" total length 12" total length 12" total length None None None None	Year round	10 per person within the 10-snapper combined total includes all snappers except red, vermilion, and lane

Other Reef fish

Species	Minimum Size Limit	Season	Daily Bag Limit
Hogfish	12" fork length	Year round	5 per person
Gray Triggerfish	14" fork length	Closed June 11, 2012. Reopen January 1, 2013.	20 per person within the 20-reef fish combined total
Greater Amberjack	30" fork length	Closed June 1— July 31	1 per person Captain & crew may not retain a bag limit
Lesser Amberjack	14" – 22" fork length slot limit	Year round	5 fish combined total
Banded Rudderfish	14" - 22" fork length slot limit	Year round	

Recreational Fishing Regulations continued

Species	Minimum Size Limit	Season	Daily Bag Limit
Shallow-water Groupers			
Red Black Yellowfin Scamp Yellowmouth	20" total length 22" total length 20" total length 16" total length None	2/1 - 3/31 closed season for shallow- water grouper	4 per person combined total
Gag	22" total length	July 1-Oct. 31	2 per person within the 4 fish combined
Deep-water Groupers			grouper total
Yellowedge Snowy	None None	Year round	
Speckled Hind Warsaw	None None		1 per vessel, included in the 4-fish combined grouper total
Protected Group	ers		
Goliath (Jewfish)	HARVEST AND F	POSSESSION PROHIB	ITED
Species included Vermilion Snapp Lane Snapper Almaco Jack Gray Triggerfish Tilefish GoldfaceTilefish Blueline Tilefish	in the 20-reef fish ag er	ggregate bag limit	20 per person combined total

NOTES: For-hire captains and crew are prohibited from retaining bag limits of any grouper or red snapper while under charter.

Federally permitted for-hire reef fish vessels must comply with the more restrictive of federal or state reef fish regulations when fishing for reef fish in state waters.

See Pages 16-20 for Marine Protected Areas and other area/seasonal closures.

Recreational Fishing Regulations continued

- · Reef fish taken under the recreational bag limit may not be sold.
- Stressed areas for reef fish begin at the shoreward boundary of federal
 waters and generally follow the 10 fathom contour from the Dry
 Tortugas to Sanibel Island; the 20 fathom contour to Tarpon Springs; the
 10 fathom contour to Cape San Blas; the 25 fathom contour to south of
 Mobile Bay; the 13 fathom contour to Ship Island, Mississippi; the 10
 fathom contour off Louisiana; and the 30 fathom contour off Texas. Use of
 roller trawls and power heads is prohibited in designated "stressed areas."
- Reef fish gear is limited to no more than 3 hooks in a special management zone off Alabama. Nonconforming gear is restricted to bag limit. For reef fish without a bag limit nonconforming gear is restricted to 5% by weight of all fish aboard.
- Non-stainless steel circle hooks are required, along with venting tools and dehooking devices when angling for reef fish, because they reduce mortality on released fish.
- Operators of vessels with Gulf of Mexico reef fish commercial or charter vessel/headboat permits comply with guidelines for proper care and release of incidentally caught smalltooth sawfish and sea turtles must and possess on board specific gear to ensure proper release of such species.

Reef Fish as Bait

Federally managed reef fish are prohibited as bait.

Additional Rules, Regulations and Permit Requirements

Please see pages 8—10 for details on other applicable recreational rules, regulations and permit requirements.

Coastal Migratory Pelagics				
Species	Minimum Size Limit	Season	Daily Bag Limit	
Cobia (ling)	33" fork length	Year round	2 per person	
King Mackerel	24" fork length	Year round	2 per person including captain and crew of for-hire vessels	
Spanish Mackerel	12" fork length	Year round	15 per person	

Recreational Fishing Regulations continued

Shellfish				
Species	Minimum Size Limit	Season	Daily Bag Limit	
Spiny Lobster	More than 3" carapace. Divers must measure in water.	8/6 - 3/31 There is a special 2 day, non-trap, recreational season, to be the last consecutive Wednesday and Thursday in July.	6 per person, no transfer at sea between boats (During the 2 day special season, 12 per person off Florida, except 6 per person for Monroe County, Florida Keys.) See additional rules on page 9.	

Coral and Other Species

Species	Minimum Size Limit	Season	Daily Bag Limit
Live Rock		aquaculture operati	ck is prohibited (exceptions).
Other Marine Life Organisms	Marine life organisms from the EEZ harvested or possessed by Florida residents or landed in Florida are subject to Florida's Marine Life Rule. Contact the Florida Fish and Wildlife Commission for more information at 850 487-3122		
Other Species			
Red Drum	illegal to harve	est or possess in fed	deral waters

Other Federal Regulations

Highly Migratory Species

All HMS species (except blackfin tuna) require an HMS Angling Category permit from NOAA Fisheries. Permits are available by calling 888-872-8862 or visiting www.nmfspermits.com. No sale permitted for HMS species caught under an angling permit. Additional recreational reporting requirements apply for swordfish, billfish, and Atlantic bluefin tuna. For complete HMS regulations, contact the NOAA Fisheries HMS Management Division at 301-713-2347 or visit the web site at www.nmfs.noaa.gov/sfa/hms/.

For updates on tuna quota monitoring and tuna retention limit adjustments, anglers may call the Atlantic Tunas Information Line at 888-872-8862 or 978-281-9305, or visit www.nmfspermits.com. For further information on tunas, contact the HMS Management Division located in Gloucester, MA at 978-281-9260. Recreational swordfish and billfish landings should be reported to 800-894-5528.

Species	Minimum Size Limit	Season	Daily Bag Limit
Tuna		-	
Bluefin	27" curved fork length	size and permit	ubject to sub-quotas by categories, change are reduced to zero s are filled
Bigeye Yellowfin Albacore Skipjack Blackfin	27" curved 27" fork length None None None	Year round Year round Year round Year round Year round	None 3 per person None None None
Billfish	Minimum size lowe	r jaw to fork	
Blue Marlin White Marlin Sailfish Longbill spearfish	99" lower jaw 66" fork length 63" fork length HARVEST PROHIBITED	Year round Year round Year round	None None None
Swordfish	Whole fish: 47" lower jaw to tail fork, or 29" car- cass length	Year round	1 per person; maximum 4 per vessel (6 per ves- sel for Charter boats; 15 per vessel for Head boats)

Other Federal Regulations continued

Species	Minimum Size Limit	Season	Daily Bag Limit
Sharks			
All sharks*	54" fork length	Year round	1 per vessel
* Exceptions: Atlantic sharpnose	None	Year round	1 per person
Bonnethead	None	Year round	1 per person

Prohibited Sharks-Recreational Harvest

Atlantic angel	Bigeye thresher	Bigeye sand tiger	Caribbean reef	Caribbean sharpnose
Bigeye sixgill	Basking	Bignose	Dusky	Sand tiger
Galapagos	Longfin mako	Narrowtooth	Night	White
Sevengill	Sixgill	Smalltail	Whale	Sandbar

Additional Rules

Charter vessels/ headboat two- day bag limit allowance	Persons on qualified charter vessels or headboats with two captains for trips in excess of 24 hours may pos- sess 2 days' bag limits of reef fish species, king mack- erel and Spanish mackerel. One-day bag limits apply on all other species and trips regardless of length.
Cobia (ling)	The 2-day bag limit allowance for charter vessels and headboats does not apply to cobia.
Spiny Lobster	Removal of tail prohibited at sea. See commercial regulations for trap use. No spears, hooks, or piercing devices. No taking of spiny or slipper lobsters that are berried (egg-bearing).

Head and Fins Attached Rule

All fish except for bait and oceanic migratory species taken from federal waters must have heads and fins intact through landing. Up to $1\frac{1}{2}$ pounds of finfish per person is exempt from the head and fins intact rule for personal consumption provided the vessel is equipped to cook such finfish.

Recreational Permit Requirements


Recreational Requirements	cional Requirements	
Permit	Required for:	
Charter vessel/headboat coastal pelagics permit	Charter vessel and headboats fishing for mackerels, cobia, little tunny, cero, dolphin, bluefish. NOTE: Issuance of new permits is under a moratorium effective June 16, 2003	
Charter vessel/headboat reef fish permit	Charter vessels and headboats require a reef fish permit when fishing for snappers, groupers, amberjack, tilefish, hogfish, and gray triggerfish. NOTE: Issuance of new permits is under a moratorium effective June 16, 2003.	
Highly migratory species (HMS) charter/headboat permit	HMS charter/headboat permit is required for all charter or headboats that fish for or possess an HMS.	
HMS recreational angling permit	Owners of vessels used to fish recreationally for Atlantic HMS Atlantic tunas (other than blackfin), billfish, sharks and swordfish.	

Applications for permits other than HMS permits may be obtained from National Marine Fisheries Service, Southeast Regional Office, 263 13th Avenue S., St. Petersburg, FL 33702 (telephone 877-376-4877). HMS permits can be purchased online at www.nmfspermits.com or by calling 888-872-8862.

24 hour toll-free hotline: 1-800-853-1964

Abbreviated Recreational Fishing Regulations for Gulf of Mexico Federal Waters

Updated 7/3/12



Special Pull-Out Section



Gulf of Mexico Fishery Management Council

2203 N. Lois Avenue Suite 1100 Tampa, FL 33607

Tel: 813-348-1630 Fax: 813-348-1711 Email: gulfcouncil@gulfcouncil.org Web site: www.gulfcouncil.org

To report federal fishing violations call the

Species	Minimum Size Limit	Season
Red Snapper	16" TL	Red snapper season June 1 July 16 (will close 12:01 a.r July 17).
Vermilion Snapper	10" TL	Year round
Lane Snapper	8" TL	
Gray/Mangrove, Cubera, Yellowtail Snapper	12" TL	Year round
Mutton Snapper .	16" TL	
Blackfin, Silk, Queen and Wenchman	None	
Black Grouper (SW	22" TL	Feb. 1-March 31 closure for
Red Grouper (SW)	20" TL	all shallow-water grouper
Yellowfin (SW)	20" TL	1
Scamp (SW	16" TL	1
Yellowmouth (SW	None	
Gag (SW	22" TL	July 1-Oct. 31
Snowy, Yellowedge (DW)	None	Year round
Speckled Hind, Warsaw (DW)		
Hogfish	12" FL	Year round
Gray Triggerfish	14" FL	Closed June 11, 2012. Reope January 1, 2013.
Greater Amberjack	30" FL	Closed June 1—July 31
Lesser Amberjack, Banded Rudderfish	14" - 22" FL	
Spiny Lobster	3" carapace measured in water	8/6-3/31 2-day mini-season last Wed & Thurs in July
Cobia (ling)	33" FL	Year round
Spanish Mackerel	12" FL	
King Mackerel	24" FL	

24 hour toll-free hotline: 1-800-853-1964

aily Bag Limit	Remarks
per person	For-hire captain & crew prohibited from retaining bag limit while under charter.
) per person within the 20 ef fish combined total	Also included in the 20 reef fish combined total are: all tilefish, Almaco Jack, and gray triggerfish.
) per person within the O-snapper combined total, cludes all snappers except d, vermilion, and lane.	
per person combined total	For-hire captain & crew prohibited from retaining bag limits of any grouper while under charter.
	Federally permitted for-hire reef fish vessels must comply with the more restrictive of federal or state reef fish regulations when fishing for reef fish in state waters.
	January 1—April 30 closure of "The Edges"
per person within 4 fish combined puper total	SW = Shallow-water)W = Deep-water
per vessel	
per person	·
) per person within the 20 re	eef fish combined total
per person. Captain & crew	may not retain a bag limít.
fish combined total	
	day during mini-season, except 6 in Monroe County). ea. No spears, hooks, or piercing devices. No taking of
per person	
per person	
per person including for-hire	captain & crew

To report federal fishing violations call the

Identification Chart Artwork © Diane Rome Peebles

Red Snapper	Black Grouper
Vermilion Snapper	Gag Grouper
Lane Snapper	Red Grouper
Gray/Mangrove	Yellowmouth
Cubera	Yellowfin
Mahogany	Scamp
Schoolmaster	Greater Amberjack
Yellowtail Snapper	Lesser Amberjack
Dog Snapper	Banded Rudderfish
Mutton Snapper	Cobia (ling)
Blackfin	Spanish Mackerel
Silk Snapper	King Mackerel

Measurement Guidelines

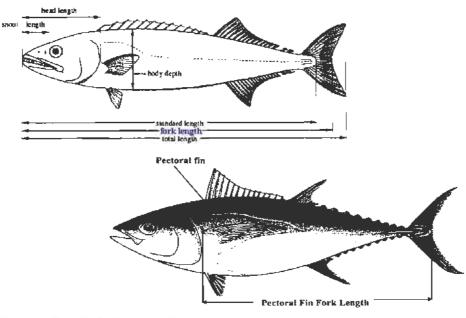
Fork length: the straight-line distance from the tip of the head (shout) to the rear center edge of the tail (caudal fin).

Total length: the straight-line distance from the tip of the snout to the tip of the tail (caudal fin), excluding any caudal filament, while the fish is lying on its side. The mouth of the fish may be closed and/or the tail may be squeezed together to give the greatest overall measurement.

Dressed weight: fish has been gutted and the head and fins removed, but is otherwise in whole condition.

Curved fork length: the tip of the upper jaw to fork of tail measured along the contour of the middle of the body.

Carcass length: the curved measure from posterior edge of gill opening to anterior portion of caudal keel.





Marine Sanctuaries and Area Closures

Flower Garden Banks National Marine Sanctuary

Phone: (409) 621-5151 Fax: (409) 621-1316

Email: flowergarden@noaa.gov URL: http://flowergarden.noaa.gov

The following is an abbreviated summary of prohibited or otherwise regulated activities within the Flower Garden Banks National Marine Sanctuary:

For full text of the regulations contact the Sanctuary office, or see: 15 CFR, Pt. 922, Subpart L, §922.122(a); 15 CFR, Pt. 922, Subpart A, §922.3

Fishing and Related Activities

The following activities are prohibited:

- Fishing by any means (e.g. spear guns, powerheads, traps, longlines, nets) except conventional hook and line gear.
- Possessing, except while passing through the Sanctuary without interruption, any fishing gear, device, or equipment (e.g. trawl gear, spearguns) except conventional hook and line gear.
- Possessing fish caught by any means other than conventional hook and line.
- · Feeding fish.

Conventional hook and line gear means any fishing apparatus operated aboard a vessel and composed of a single line terminated by a combination of sinkers and hooks or lures and spooled upon a reel that may be hand or electrically operated, hand-held or mounted.

Anchoring and Mooring

The following activities are prohibited:

- Anchoring any vessel within the Sanctuary boundaries.
- Mooring a vessel over 100 feet in registered length on a Sanctuary mooring buoy.

Discharges

Discharging or depositing any material or other matter within the Sanctuary is prohibited, with the following exceptions:

- Fish, fish parts, chumming materials or bait used in, or resulting from, fishing with conventional hook and line gear.
- Biodegradable effluents incidental to vessel use and generated by an approved marine sanitation device.
- Water generated by routine vessel operations (e.g. engine exhaust, cooling water, deck wash down, and gray water), excluding oily wastes from bilge pumping.

Injury to or Possession of Sanctuary Resources

The following activities are prohibited:

- Injuring or removing, or attempting to injure or remove, any coral or other bottom formation, coralline algae or other plant, marine invertebrate (e.g., spiny lobster, queen conch, shell, sea urchin), brine-seep biota or carbonate rock.
- Possessing within the Sanctuary (regardless of where collected, caught, harvested or removed), any coral or other bottom formation, coralline algae or other plant, or fish (except for fish caught by use of conventional hook and line gear).
- Placing or abandoning any structure, material or other matter on the seabed of the Sanctuary.

Flower Garden Banks National Marine Sanctuary Boundary Coordinates (NAD 83) Updated February 8, 2007

East Flower Garden Bank Boundary Coordinates:		
Position	Latitude	Longitude
E-1	27°52'54.84" N	93°37'41.84" W
E-2	27°53'35.80" N	93°38′23.90″ W
E-3	27°55'14.61" N	93°38'40.89" W
E-4	27°57'31.68" N	93°38'33.81" W
E-5	27°58'28.63" N	93°37'46.67" W
E-6	27°59'02.38" N	93°35'32.29" W
E-7	27°59'01.47" N	93°35'10.23" W
E-8	27°55'23.35" N	93°34'15.32" W
E-9	27°54'05.02" N	93°34'19.42" W
E-10	27°53'27.68" N	93°35'05.5 4 " W
E-11	27°52'53.04" N	93°36'57.77" W

West Flower Garden Bank Boundary Coordinates:		
Position	Latitude	Longitude
W-1	27°49'11.14" N	93°50'45.83" W
W-2	27°50'13.34" N	93°52'11.04" W
W-3	27°51'13.81" N	93°52'52.20" W
W-4	27°51'33.39" N	93°52'51.24" W
W-5	27°52'50.86" N	93°52'25.34" W
W-6	27°55'01.91" N	93°49'44.25" W
W-7	27°54'59.30" N	93°48'38.11" W
W-8	27°54'36.23" N	93°47′10.91" W
W-9	27°54'15.78" N	93°46'49.85" W
W-10	27°53'36.61" N	93°46'51.82" W
W-11	27°52'58.32" N	93°47'15.82" W
W-12	27 ° 50'41.24" N	93°47'22.70" W
W-13	27°49'11.88" N	93°48'43.28" W

Position	Latitude	Longitude
S-1	28°09'31.03" N	94°18'31.98" W
S-2	28°10'10.20" N	94°18'30.21" W
S-3	28°10'07.84" N	94°17'23.90" W
S-4	28°09'28.66" N	94°17'25.68" W

The following locations off the west-central coast of Florida are closed to all fishing from November 1 to April 30. Surface trolling for species other than reef fish is allowed May 1 to October 31.

Madison/Swanson Marine Reserve:		
Latitude Longitu		Longitude
NW	29°17'N.	85°50'W.
NE ·	29°17′N.	85°38'W.
SW	29°06'N.	85°50'W.
SE	29°06'N.	85°38'W.

Steamboat Lumps Marine Reserve:		
	Latitude Longitud	
NW	28°14′N.	84°48'W.
NE	28°14'N.	84°37'W.
SW	28°03'N.	84°48'W.
SE	28°03'N.	84°37'W.

Florida Keys National Marine Sanctuary

The following locations are closed to all fishing. Anchoring of fishing vessels is also not allowed. The boundaries of the areas are as follows:

EEZ portion of Tortugas North Ecological Reserve

Point	North lat.	West long.
Α	24E40'00"	83E06'00"
В	24E46'00"	83E06'00"
С	24E46'00"	83E00'00"
D	24E06'00"	83E38'00"

Tortugas South Ecological Reserve

Point	North lat.	West long.
A	24E33'00"	83E09'00"
В	24E33'00"	83E05'00"
С	24E18'00"	83E05'00"
D	24E18'00"	83E09'00"
A	24E33'00"	83E09'00"

"The Edges" 40 fathom contour is closed January 1—April 30. The Edges is a 390 nautical square mile region northwest of Steamboat Lumps.

The Edges Coordinates:		
Latitude	Longitude	
28°51" N	85° 16'W	
28°51" N	85° 04'W	
28°14'N	84° 54'W	
28°14'N	84° 42'W	
	Latitude 28°51" N 28°51" N 28°14'N	

Habitat Areas of Particular Concern

Bottom anchoring, the use of trawling gear, bottom longlines, buoy gear and all traps/pots are prohibited in the Habitat Areas of Particular Concern (HAPCs) listed below.

Pulley Ridge			
Position	North Latitude	West Longitude	
A	24°58'18" N	83°38'33" W	
В	24°58'18" N	83°37'00" W	
C	24°41'11" N	83°37'00" W	
D	24° 40'00" N	83°41'22" W	
E	24°43′55" N	83°47'15" W	
A	24°58'18" N	83°38'33" W	

McGrail Bank				
Position	North Latitude	West Longitude		
A	27°59'06.0" N	92°37'19.2" W		
В	27°59'06.0" N	92°32'17.4" W		
С	27°55'55.5" N	92°32'17.4" W		
D	27°55'55.5" N	92°37'19.2" W		
A	27°59'06.0"N	92°37'19.2"W		

Gulf of Mexico Federal Waters

The Gulf of Mexico Fishery Management Council manages federal waters of Gulf of Mexico Exclusive Economic Zone. Federal waters begin three to nine nautical miles offshore to 200 mile limit of the Gulf of Mexico. From Texas and Florida federal waters begin nine nautical miles out, and from Mississippi, Louisiana and Alabama, federal waters begin three nautical miles out.

Title 50: Wildlife and Fisheries

PART 600—MAGNUSON-STEVENS ACT PROVISIONS Subpart B—Regional Fishery Management Councils

§ 600.105 Intercouncil boundaries.

(c) South Atlantic and Gulf of Mexico Councils. The boundary coincides with the line of demarcation between the Atlantic Ocean and the Gulf of Mexico, which begins at the intersection of the outer boundary of the EEZ, as specified in the Magnuson-Stevens Act, and 83°00' W. long., proceeds northward along that meridian to 24°35' N. lat., (near the Dry Tortugas Islands), thence eastward along that parallel, through Rebecca Shoal and the Quicksand Shoal, to the Marquesas Keys, and then through the Florida Keys to the mainland at the eastern end of Florida Bay, the line so running that the narrow waters within the Dry Tortugas Islands, the Marquesas Keys and the Florida Keys, and between the Florida Keys and the mainland, are within the Gulf of Mexico.

State Authority in Federal Waters

A state may regulate vessels that are registered in that state and fishing in federal waters for species for which there are no federal fishery management plans or applicable federal regulations, or for which the appropriate fishery management plan has delegated management of the state and the state rules are consistent with federal regulations.

NOTE: Federally permitted for-hire reef fish vessels must comply with the more restrictive of federal or state reef fish regulations when fishing for reef fish in state waters.

Important Phone Numbers

NMFS Operations Branch NMFS Permits and Regulations Branch (see below for tuna permit applications)	727-824-5305 877-376-4877
To apply for permits online: www.nmfspermits.com	
NMFS nationwide federal fishing violations hotline NMFS 24-hour tuna information line (also for tuna permit applications) NMFS Highly Migratory Species Division NMFS Swordfish/Billfish Recreational Reporting	800-853-1964 888-872-8862 978-281-9260 301-713-2347 800-894-5528
Flower Garden Banks National Marine Sanctuary	409-621-5151
Florida Keys National Marine Sanctuary	305-809-4700
South Atlantic Fishery Management Council	843-571-4366
Gulf States Marine Fisheries Commission	228-875-5912
U.S. Coast Guard, 7th District (Florida east of St. Marks)	305-415-6781
U.S. Coast Guard, 8th District (St. Marks, Florida to Texas)	504-671-2245
Regional NMFS Office for Law Enforcement	727-824-5344
NMFS Enforcement Field Offices:	
St. Petersburg, FL Marathon, FL Niceville, FL Slidell, LA Galveston, TX Harlingen, TX	727-893-3616 305-743-3110 850-729-8628 985-643-6232 409-770-0812 956-423-3450

State Agencies:

Alabama Department of Conservation and Marine Resources	251-861-2882
Information or to report state fishing violations 24-hour voice mail to report state fishing	251-968-7576
violations	251-476-1256
Florida Fish and Wildlife Conservation Commission information To report state fishing violations Cellular phone	850-488-4676 850-488-9924 888-404-3922 *FWC
·	
Louisiana Department of Wildlife and Fisheries information To report state fishing violations	225-765-2800 800-442-2511
Mississippi Department of Marine Resources Information and to report state fishing	
violations	228-374-5000
Texas Parks and Wildlife Department Information To report state fishing violations	800-792-1112 512-389-4848 281-842-8100 800-792-game

Errata and Update Sheet

Supplemental "errata and update sheets" will be published periodically to reflect changes in fishing regulations implemented since this pamphlet was published. Contact the Gulf Council to obtain the most recent supplement.

NOTE: The Official Electronic Code of Federal Regulations for 50 CFR 622—for Fisheries of the Caribbean, Gulf of Mexico and South Atlantic is available online. Please visit www.gpoaccess.gov/cfr/index.html.



This publication was prepared for general informational purposes and has no legal force or effect. Fishing regulations are subject to change. A separate summary of commercial fishing regulations is available from the Gulf Council.

A publication of the Gulf of Mexico Fishery Management Council Pursuant to National Oceanic and Atmospheric Administration Award No. NA10NMF4410011



Gulf of Mexico Fishery Management Council

2203 N. Lois Avenue Suite 1100 Tampa, FL 33607

Tel: 813-348-1630 Fax: 813-348-1711

Email_gulfcouncil@gulfcouncil.org Web site: www.gulfcouncil.org

Commercial Fishing Regulations for Gulf of Mexico Federal Waters

Updated 4/23/12



For Species Managed by the Gulf of Mexico Fishery Management Council



Gulf of Mexico Fishery Management Council

2203 N. Lois Avenue Suite 1100 Tampa, FL 33607

Tel: 813-348-1630 Fax: 813-348-1711

Email: gulfcouncil@gulfcouncil.org Web site: www.gulfcouncil.org

About the Gulf of Mexico Fishery Management Council

he Gulf of Mexico Fishery Management Council is one of eight regional Fishery Management Councils established by the Fishery Conservation and Management Act of 1976. The Council prepares fishery management plans which are designed to manage fishery resources within the 200-mile limit of the Gulf of Mexico.

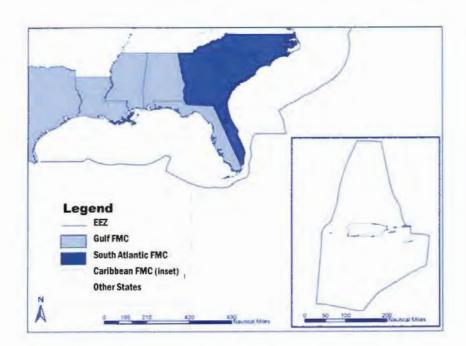
The Council consists of 17 voting members: the Southeast Regional Administrator of NMFS (or his designee), the directors of the five Gulf state marine resource management agencies (or their designees), and 11 members who are nominated by the state governors and appointed by the Secretary of Commerce. Appointments are three-year terms with a maximum of three consecutive terms. In addition, there are four nonvoting members representing the U.S. Coast Guard, U.S. Fish and Wildlife Service, Department of State, and the Gulf States Marine Fisheries Commission.

The Council meets five times a year at various locations around the Gulf coast. When reviewing potential rule changes, the Council draws upon the services of knowledgeable people from other state and federal agencies, universities, and the public, who serve on panels and committees.

Public hearings are held throughout the Gulf coast before the Council takes final action on proposed rule changes. Public testimony is also heard during the meeting at which final action is scheduled. Proposed rule changes are then submitted to NOAA Fisheries Service for further review and approval before implementation.

Table of Contents

Commercial Regulations for Coastal Migratory Pelagics	4
Reef Fish	5
Corals/Shellfish/Other	7
Commercial Permit Requirements	8
Other Requirements	9
New Regulations	15
Marine Sanctuaries and Area Closures	16
Important Numbers	22



Commercial Fishing Regulations—CMPs

Species	Minimum Size Limit	Trip Limit	Quotas/Closed Seasons
Coastal Migra	atory Pelagics		
Cobia (ling)	33" fork length	Daily bag and posses- sion limit of 2 per per- son	NOTE: Drift gill nets are prohibited
King Mackerel	Minimum 24" fork length Maximum of 5% by weight may be undersized	Eastern Zone: FL east coast subzone 11/1 to 3/31—50 fish per trip until quota filled. If 75% of quota is not harvested by 2/1, trip limit increases to 75 fish. 4/1 to 10/31— South Atlantic regula- tions apply, refer to South Atlantic Council regulation pamphlet. FL west coast subzone: Gillnets 6:00 a.m. day after the Martin Luther King Jr. Federal holiday until gear quota reached— 25,000 lbs/trip whole weight FL west coast subzone: Hook-and-line 7/1 until 75% gear quota—1,250 lbs/trip then 500 lbs/trip whole weight until gear quota filled Gill net 25,000 lbs/trip whole weight Western Zone: 7/1 - 3,000 lbs/trip until quota filled	Quota (subdivided as shown): 3,264,000 lbs whole weight Gulf group Eastern Zone: 2,252,160 lbs FL-east subzone 1,040,625 lbs whole weight FL-west subzone 1,209,374 lbs whole weight Northern Hook- and-line 168,750 lbs whole weight Southern Gillnets 520,312 lbs whole weight Southern Hook-and-line 520,312 lbs whole weight Southern Hook-and-line 520,312 lbs whole weight Western Zone: 1,010,000 lbs whole weight

Use of gillnets permitted only in the southern Florida west coast subzone. The gillnet fishery for Gulf group king mackerel in or from the Gulf EEZ is closed each fishing year from July 1 until 6:00 a.m. on the day after the Martin Luther King Jr. Federal holiday. The gillnet fishery also is closed during all subsequent weekends and observed Federal holidays, except for the first weekend following the Martin Luther King Jr. holiday, which will remain open to the gillnet fishery provided a notification of closure of that fishery has not been filed. Weekend closures are effective from 6:00 a.m. Saturday to 6:00 a.m. Monday. Holiday closures are effective from 6:00 a.m. on the observed Federal holiday to 6:00 a.m. the following day.

Species	Minimum Size Limit	Trip Limit	Quotas/Closed Seasons
Spanish Mackerel	12" fork length	None	Quota: 5.187 MP Gulf group. Season from 4/1 through 3/31.

Commercial Fishing Regulations—Reef Fish

Reef Fish

Red Snapper	13" total length	Red snapper is managed under an IFQ program. Anyone commercially fishing for red snapper must possess IFQ allocation and follow established protocols.	4.121 MP
Vermilion Lane Gray (Mangrove) Mutton Yellowtail Mahogany Schoolmaster Dog Cubera Blackfin Queen Silk Wenchman	10" total length 8" total length 12" total length 16" total length 12" total length None None None None	None None None None None None None None	NOTE: The Gulf Council is considering a Catch Share program for the entire commercial reef fish fishery and has set a control date of December 31, 2008 for all reef fish.
Tilefish	None	Tilefish is now managed under an IFQ program. Anyone commercially fishing for tilefish must possess IFQ allocation and follow established protocols.	Overall tilefish Quota: 0.44 MP gutted weight

Reef Fish continued

Species	Size Limit	Trip Limit	Quotas/Closed Seasons
Deep-Water Gro	oupers		
Snowy Yellowedge Warsaw** Speckled Hind**	None None None None	Grouper are managed under an IFQ program. Anyone commercially fishing for grouper or tilefish must possess IFQ allocation and follow established protocols.	DWG quota 1.127 MP gutted weight **For purposes of the IFQ, speckled hind and Warsaw grouper are also included as SWG.
Shallow-Water	Groupers	· ·	
Gag Red Black Yellowfin Scamp* Yellowmouth	24" total length 18" total length 24" total length 20" total length 16" total length None	*Scamp is considered a SWG species. For purposes of the IFQ, once an IFQ account holder's other SWG allocation has been landed and sold, or transferred, or if the IFQ account holder has no SWG allocation, the DWG allocation may be used to land and sell scamp.	Gag: .567 MP gutted weight Red Grouper: 5.37 MP gutted weight Other shallow water grouper: .510 MP
Goliath (Jewfish)	Harvest Prohibited		
Other Reef Fish			
Gray Triggerfish	14" fork length	None	106,000 lbs. round weight
Hogfish	12" fork length	None	None
Greater Amberjack Lesser Amberjack	36" fork length 14" - 22" fork length slot limit	None	503,000 lbs. round wt. March—May Closure None
Banded Rudderfish	14" - 22" fork length slot limit	None	None

Coral/Shellfish/Other

Corals and Coral Reefs

Allowable Octocorals	Quota: 50,000 colonies (Gulf and Atlantic)
Live Rock	Harvest or possession of wild live rock is prohibited. Harvest and possession of aquacultured live rock by permitted individuals.
Other Marine Life Organisms	Marine life organisms from the EEZ harvested or possessed by Florida residents or landed in Florida are subject to Florida's Marine Life Rule. Contact Florida Fish and Wildlife Commission for more information 850-488-4676.

Species	Size Limit	Trip Limit	Quotas/Closed Seasons
Shellfish			
Stone Crab	Minimum 2 ¾" claw	None	Season closed 5/16-10/14
Spiny Lobster	Carapace more than 3" or tail more than 5 ½". Divers must measure in water	None	Season closed 4/1 8/5
Shrimp	None, but white shrimp taken in the EEZ and transported to Louisiana must comply with the minimum size limit of that state.	None	Shrimp trawlers must have a BRD installed on each net rigged for fishing. Royal red shrimp is exempt. Royal red quota—392,000 lbs tail weight. Royal red shrimp season opens 1/1 and closes when quota is filled.

Other Species

Red Drum Illegal to harvest or possess in federal waters.

Commercial Permit Requirements

Commercial Permit Requirements: (Earned income qualification criteria apply to mackerel, reef fish, and shark permits.) Applications for permits may be obtained from National Marine Fisheries Service, Southeast Regional Office, 263 13th Avenue S., St. Petersburg, FL 33701, (telephone 877-376-4877), except for tuna permits, which may be obtained by calling 888-872-8862 or 978-281-9260.

Permit	Required for:
Spiny lobster federal vessel permit or Florida commercial harvester license and certificates	Florida commercial harvester license and certificates required for harvest or possession in excess of the bag limits in the EEZ off Florida or to land or sell in Florida. Federal vessel permit required for harvest or possession in excess of the bag limits in the EEZ other than off Florida or sale other than Florida. May retain up to 50 spiny lobsters under the minimum size limit, and one per trap.
Spiny lobster tail separation permit	Possession of a separated spiny lobster tail in or from the EEZ aboard a vessel. Also requires a spiny lobster federal vessel permit or Florida state license and certificates. Fishermen with tailing permits must land spiny lobster all whole or all tailed. See additional remarks on page 17.
Shrimp	Permit required for all vessels that intend to fish for shrimp in EEZ waters of the Gulf of Mexico. Permit moratorium in effect. Shrimp trawlers must have a BRD installed on each net rigged for fishing.
Mackerel vessel permit	Harvest of king or Spanish mackerel under quota and in excess of the bag limits. Issuance of new king mackerel permits is under a moratorium, but existing permits are transferable. There is no moratorium on issuance of Spanish mackerel permits, but these permits are not transferable.
King mackerel gillnet endorsement	Harvest of king mackerel in the Florida west coast subzone using a gillnet. Also requires a mackerel vessel permit. Permit moratorium, area restrictions, and restrictions on permit transfer in effect.
Reef fish vessel permit	Harvest and sale of all reef fish listed in the Reef Fish Fishery Management Plan under quota (where applicable) and in excess of the bag limits (where applicable), except goliath grouper and Nassau grouper (for which all harvest is prohibited). Issuance of new reef fish permits is under a moratorium. Existing permits are transferable.

Commercial Permit Requirements continued

Aquacultured live rock permit

Possession or harvest of cultivated live rock. Florida state permits are also required to land live rock in Florida. Wild live rock possession/harvest prohibited.

Allowable octocoral permit

Harvest or possession of allowable octocoral, other than allowable octocoral that is landed in Florida. Appropriate Florida state permits are required to land

allowable octocoral in Florida

Commercial tuna categories:

Vessels must have one of these permits to sell Atlantic bluefin tuna, albacore, Atlantic bonito, bigeye

General, Longline, Purse seine, Harpoon, tuna, skipjack tuna, or yellowfin tuna. Separate Atlantic bluefin quota and gear restrictions apply to each category. For further information contact the Atlantic tunas information line (888-872-8862) or NMFS HMS Management Division at 978-281-9260. Vessels must have a directed or incidental limited.

Charter/headboat Swordfish vessel permit

Vessels must have a directed or incidental limited access permit for commercial harvest and sale of swordfish under queta.

CIA

swordfish under quota.

Shark vessel permit Vessels must have a directed or incidental limited access permit for harvest and sale of sharks listed in the management unit of the Atlantic Sharks Fishery management Plan under quota and in excess of bag

limits.

Dealer Permits

A dealer permit is required for a dealer to receive Gulf reef fish harvested from federal waters of the Gulf of Mexico. A Gulf IFQ dealer endorsement is also required. Call 1-866-425-7627 for more information.

Other Requirements & Restrictions

January 1—April 30 closure of "The Edges" 40 fathom contour, a 390 nautical square mile region northwest of Steamboat Lumps.

Boundaries:

NW = 28°51'N, 85° 16'W NE = 28°51'N, 85° 04'W SW = 28°14'N, 84° 54'W SE = 28° 14'N, 84° 42'W

- Vessel monitoring systems are required onboard all vessels with federal commercial permits for Gulf reef fish, including charter vessels/ headboats that also have a commercial reef fish permit.
- Entangling nets mey not be used for directed harvest of reef fish.
- Reef fish taken under the recreational bag limit may not be sold.

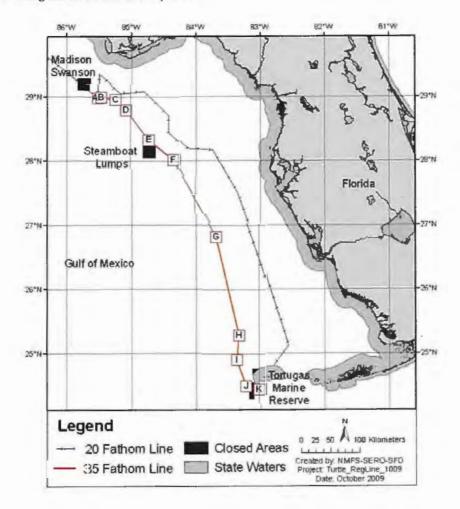
Other Requirements/Restrictions continued

- Vessels with shrimp trawls or entangling net gear aboard may not exceed the recreational reef fish bag limits.
- Venting tools and dehooking devices are required on board all vessels participating in the reef fish fishery.
- The use of non-stainless steel circle hooks is required when using natural baits in the reef fish fishery.
- Commercial vessels are prohibited from retaining reef fish caught under the recreational size and bag/possession limits when commercial quantities of Gulf reef fish are on board.
- Reef fish as bait, except sand perch or dwarf sand perch is prohibited.
- Stressed areas for reef fish begin at the shoreward boundary of federal waters and generally follow the 10 fathom contour from the Dry Tortugas to Sanibel Island; the 20 fathom contour to Tarpon Springs; the 10 fathom contour to Cape San Blas; the 25 fathom contour to south of Mobile Bay; the 13 fathom contour to Ship Island, Mississippi; the 10 fathom contour off Louisiana; and the 30 fathom contour off Texas. In designated "stressed areas" use of roller trawls, and power heads is prohibited.
- Reef fish gear is limited to no more than 3 hooks in a special management zone off Alabama. Nonconforming gear is restricted to bag limits, or for reef fish without a bag limit to 5% by weight of all fish aboard.
- Operators of vessels with Gulf of Mexico reef fish commercial or charter vessel/headboat permits comply with guidelines for proper care and release of incidentally caught smalltooth sawfish and sea turtles must and possess on board specific gear to ensure proper release of such species.
- A state may regulate vessels that are registered in that state and that
 are fishing in federal waters for species for which there are no federal
 fishery management plans or applicable federal regulations.
- All fish except for bait and oceanic migratory species taken from federal
 waters must have heads and fins intact through landing. Legal size fish
 within a bag limit may be consumed at sea.
- The use of longlines and buoy gear for reef fish is prohibited inside of 50 fathoms west of Cape San Blas, Florida. Vessels fishing within this zone and possessing longlines or buoy gear may not exceed the recreational bag limits, and for reef fish without a bag limit, 5% by weight of all fish aboard. See page 15 for new buoy gear regulations.
- Pelagic longlining for highly migratory pelagic is prohibited from the DeSoto Canyon area. Contact the National Marine Fisheries Service at 301-713-2347 for detailed coordinates.

Other Requirements/Restrictions continued

Reef fish bottom longline rules:

- The use of bottom longline gear in the reef fish fishery east of Cape San Blas.
 Florida, shoreward of a line approximating the 35-fathom depth contour is prohibited from June through August;
- Reduce the number of bottom longline vessels operating in the fishery through a longline endorsement provided only to federally-permitted vessels with demonstrated average annual landings of 40,000 pounds of fish taken by fish traps or longlines during 1999-2007;
- Maximum number of hooks that may possessed onboard each reef fish bottom longline vessel is 1,000 hooks total, only 750 of which may be fished or rigged for fishing at any time; and
- · Longline endorsement required.



Marine Sanctuaries & Area Closures

Flower Garden Banks National Marine Sanctuary

Phone: (409) 621-5151 Fax: (409) 621-1316

Email: flowergarden@noaa.gov URL: http://flowergarden.noaa.gov

The following is an abbreviated summary of prohibited or otherwise regulated activities within the Flower Garden Banks National Marine Sanctuary:

For full text of the regulations contact the Sanctuary office, or see: 15 CFR, Pt. 922, Subpart L, §922.122(a); 15 CFR, Pt. 922, Subpart A, §922.3

Fishing and Related Activities

The following activities are prohibited:

- Fishing by any means (e.g. spear guns, powerheads, traps, longlines, nets) except conventional hook and line gear.
- Possessing, except while passing through the Sanctuary without interruption, any fishing gear, device, or equipment (e.g. trawl gear, spearguns) except conventional hook and line gear.
- Possessing fish caught by any means other than conventional hook and line.
- · Feeding fish.

Conventional hook and line gear means any fishing apparatus operated aboard a vessel and composed of a single line terminated by a combination of sinkers and hooks or lures and spooled upon a reel that may be hand or electrically operated, hand-held or mounted.

Anchoring and Mooring

The following activities are prohibited:

- Anchoring any vessel within the Sanctuary boundaries.
- Mooring a vessel over 100 feet in registered length on a Sanctuary mooring buoy.

Discharges

Discharging or depositing any material or other matter within the Sanctuary is prohibited, with the following exceptions:

- Fish, fish parts, chumming materials or bait used in, or resulting from, fishing with conventional hook and line gear.
- Biodegradable effluents incidental to vessel use and generated by an approved marine sanitation device.
- Water generated by routine vessel operations (e.g. engine exhaust, cooling

24 hour toll-free hotline: 1-800-853-1964

2011

Abbreviated Commercial Fishing Regulations for Gulf of Mexico Federal Waters Updated 4/23/12



Special Pull-Out Section



Gulf of Mexico Fishery Management Council

2203 N. Lois Avenue Suite 1100 Tampa, FL 33607

Tel: 813-348-1630 Fax: 813-348-1711

Email: gulfcouncil@gulfcouncil.org Web site: www.gulfcouncil.org

To report federal fishing violations call the

Species	Size Limit	Trip Limit
Red Snapper	13" TL	See remarks
Vermilion Snapper	10" TL	None
Lane Snapper	8" TL	
Gray/Mangrove, Cubera, Mahogany, Schoolmaster, Yellowtail Snapper, Dog	12" TL	
Mutton Snapper	16" TL	
Blackfin, Silk, Queen and Wenchman	None	
Gag Grouper (SWG)	24" TL	Grouper are managed
Red Grouper (SWG)	18" TL	under an IFQ program. Anyone commercially
Black Grouper (SWG)	24" TL	fishing for red snapper must possess IFQ allocati
Yellowfin (SWG)	20" TL	and follow established protocols.
Scamp (SWG)*	16" TL	protocois.
Yellowmouth (SWG)	None	1
Snowy, Yellowedge (DWG)		
Speckled Hind, Warsaw **(DWG)		14
Hogfish	12" FL	None
Gray Triggerfish	14" FL	1
Greater Amberjack	36" FL	
Lesser Amberjack, Banded Rudderfish	14" - 22" FL	
Stone Crab	Міп 2¾" claw	None
Spiny Lobster	Carapace more than 3" or tail more than 5½"	None
Cobia (ling)	33" FL	Daily bag and possession limit of 2 per person
Spanish Mackerel	12" FL	None
King Mackerel	24" FL	

Quotas/Closed Seasons	Remarks
3.542 MP	Commercial red snapper is managed under an IFQ program. Anyone commercially fishing for red snapper must possess IFQ allocation and follow established protocols.
√one	NOTE: The Gulf Council is considering a Catch Share program for the entire commercial reef fish fishery and has set a control date of December 31, 2008 for all reef fish. A control date provides notice to affected fishermen that if the Council chooses to further restrict participation in the commercial reef fish fishery, they may use the control date to determine a permit holder's eligibility to participate in a catch share program.
	*Scamp is considered a SWG species. For purposes of the
i.37 MP	IFQ, once an IFQ account holder's other SWG allocation has been landed and sold, or transferred, or if the IFQ
)ther SWG .510 MP	account holder has no SWG allocation, the DWG allocation may be used to land and sell scamp.
	**For purposes of the IFQ, speckled hind and Warsaw grouper are also included as SWG.
127 MP	
lone	
.06,000 pounds round weig	ght
03,000 pounds round weig	ght March—May Season Closure
lone	
eason closed 5/16-10/14	1
eason closed 4/1—8/5 livers must measure in wat	er.
 uota: 5 187 MP Guif group	. Season opens 4/1 and closes when quota is filled.
	. 3333311 3pono 4y 1 and 313333 whom quota to finod.

To report federal fishing violations call the

Identification Chart Artwork @ Diane Rome Peebles

Red Snapper	Black Grouper
Vermilion Snapper	Gag Grouper
Lane Snapper	Red Grouper
Gray/Mangrove	Yellowmouth
Cubera	Yellowfin
Mahogany	Scamp
Schoolmaster	Greater Amberjack
Yellowtail Snapper	Lesser Amberjack
Dog Snapper	Banded Rudderfish
Mutton Snapper	Cobia (ling)
Blackfin	Spanish Mackerel
Silk Snapper	King Mackerel

water, deck wash down, and gray water), excluding oily wastes from bilge pumping.

Injury to or Possession of Sanctuary Resources

The following activities are prohibited:

- Injuring or removing, or attempting to injure or remove, any coral or other bottom formation, coralline algae or other plant, marine invertebrate (e.g., spiny lobster, queen conch, shell, sea urchin), brine-seep biota or carbonate rock.
- Possessing within the Sanctuary (regardless of where collected, caught, harvested or removed), any coral or other bottom formation, coralline algae or other plant, or fish (except for fish caught by use of conventional hook and line gear).
- Placing or abandoning any structure, material or other matter on the seabed of the Sanctuary.

Flower Garden Banks National Marine Sanctuary Boundary Coordinates (NAD 83) Updated February 8, 2007.

"The Edges" 40 fathom contour is closed January 1—April 30. The Edges is a 390 nautical square mile region northwest of Steamboat Lumps.

The Edges Coordin	ates:
Latitude	Longitude
28°51" N	85° 16′W
28°51" N	85° 04'W
28°14'N	84° 54'W
28°14'N	84° 42'W
	Latitude 28°51" N 28°51" N 28°14'N

Donition Letterdo Lengtindo			
Position	Latitude	Longitude	
S-1	28°09'31.03" N	94°18'31.98" W	
S-2	28°10′10.20″ N	94°18'30.21" W	
S-3	28°10'07.84" N	94°17'23.90" W	
S-4	28°09'28.66" N	94°17'25.68" W	

Marine Sanctuaries and Area Closures continued

East Flower Garden Bank Boundary Coordinates:			
Position	Latitude	Longitude	
E-1	27°52'54.84" N	93°37'41.84" W	
E-2	27°53'35.80" N	93°38'23.90" W	
E-3 27°55'14.61" N		93°38'40.89" V	
E-4	27°57'31.68" N	93°38'33.81" W	
E-5	27°58'28.63" N	93°37'46.67" W	
E-6	27°59'02.38" N	93°35'32.29" W	
E-7	27°59'01.47" N	93°35'10.23" W	
E-8	27°55'23.35" N	93°34'15.32" W	
E-9	27°54'05.02" N	93°34'19.42" W	
E-10	27°53'27.68" N	93°35'05.54" W	
E-11	27°52'53.04" N	93°36'57.77" W	

West Flower Garden Bank Boundary Coordinates:			
Position	Latitude	Longitude	
W-1	27°49'11.14" N	93°50'45.83" W	
W-2	27°50'13.34" N	93°52'11.04" W	
W-3	27°51'13.81" N	93°52'52.20" W	
W-4	27°51'33.39" N	93°52'51.24" W	
W-5	27°52'50.86" N	93°52'25.34" W	
W-6	27°55'01.91" N	93 ° 49'44.25" W	
W-7	27°54'59.30" N	93°48'38.11" W	
W-8	27°54'36.23" N	93°47'10.91" W	
W-9	27°54'15.78" N	93°46'49.85" W	
W-10	27°53'36.61" N	93°46′51.82″ W	
W-11	27°52'58.32" N	93°47'15.82" W	
W-12	27°50'41.24" N	93°47'22.70" W	
W-13	27°49'11.88" N	93°48'43.28" W	

Marine Sanctuaries and Area Closures continued

Florida Keys National Marine Sanctuary

The following locations are closed to all fishing. Anchoring of fishing vessels is also not allowed. The boundaries of the areas are as follows:

EEZ portion of Tortugas North Ecological Reserve

Point	North lat.	West long.
A	24E40'00"	83E06'00"
В	24E46'00" 83E06'00	
С	24E46'00"	83E00'00"
D	24E06'00"	83E38'00"

Tortugas South Ecological Reserve

Point	North lat.	West long.	
A	24E33'00"	24E33'00" 83E09'00	
В	24E33'00"	83E05'00"	
С	24E18'00"	83E05'00"	
D	24E18'00"	83E09'00"	
A	24E33'00" .	83E09'00"	



Marine Sanctuaries and Area Closures continued

The following locations off the west-central coast of Florida are closed to all fishing from November 1 to April 30. Surface trolling for species other than reef fish is allowed May 1 to October 31.

Madison/Swanson Ma	rine Reserve:		
Latitude Longitude			
29°17′N.	85°50'W.		
29°17′N.	85°38'W.		
29°06'N.	85°50'W.		
29°06'N.	85°38'W.		
29°06'N.			

	Steamboat Lumps Marin	e Reserve:
Latitude Lor		
NW	28°14'N.	84°48'W.
NE	28°14'N.	84°37'W.
SW	28°03'N.	84°48'W.
SE	28°03'N.	84°37′W.

Habitat Areas of Particular Concern

Bottom anchoring, trawling gear, bottom longlines, buoy gear and traps/pots are prohibited in the Habitat Areas of Particular Concern (HAPCs) listed below.

	Pulley Ridge		
Point	North Latitude	West Longitude	
A	24°58'18" N	83°38'33" W	
В	24° 58' 18" N	83°37'00" W	
С	24°41'11" N	83°37'00" W	
D	24°40'00" N	83°41'22" W	
E	24°43'55" N	83° 47'15" W	
Α	24°58'18" N	83°38'33" W	
	McGrail Bank		
Point	North Latitude	West Longitude	
A	27°59'06.0" N	92°37'19.2" W	
В	27°59'06.0" N	92°32'17.4" W	
С	27°55'55.5" N	92°32'17.4" W	
D	27°55'55.5" N	92°37'19.2" W	
A	27°59'06.0"N	92°37'19.2"W	

Gulf of Mexico Federal Waters

The Gulf of Mexico Fishery Management Council manages federal waters of Gulf of Mexico Exclusive Economic Zone. Federal waters begin three to nine nautical miles offshore to 200 mile limit of the Gulf of Mexico. From Texas and Florida federal waters begin nine nautical miles out, and from Mississippi, Louisiana and Alabama, federal waters begin three nautical miles out.

Title 50: Wildlife and Fisheries

PART 600—MAGNUSON-STEVENS ACT PROVISIONS Subpart B—Regional Fishery Management Councils

§ 600.105 Intercouncil boundaries.

(c) South Atlantic and Gulf of Mexico Councils. The boundary coincides with the line of demarcation between the Atlantic Ocean and the Gulf of Mexico, which begins at the intersection of the outer boundary of the EEZ, as specified in the Magnuson-Stevens Act, and 83°00' W. long., proceeds northward along that meridian to 24°35' N. lat., (near the Dry Tortugas Islands), thence eastward along that parallel, through Rebecca Shoal and the Quicksand Shoal, to the Marquesas Keys, and then through the Florida Keys to the mainland at the eastern end of Florida Bay, the line so running that the narrow waters within the Dry Tortugas Islands, the Marquesas Keys and the Florida Keys, and between the Florida Keys and the mainland, are within the Gulf of Mexico.

State Authority in Federal Waters

A state may regulate vessels that are registered in that state and fishing in federal waters for species for which there are no federal fishery management plans or applicable federal regulations, or for which the appropriate fishery management plan has delegated management of the state and the state rules are consistent with federal regulations.

NOTE: Federally permitted for-hire reef fish vessels must comply with the more restrictive of federal or state reef fish regulations when fishing for reef fish in state waters.

Important Phone Numbers

NMFS Operations Branch NMFS Permits and Regulations Branch (see below for tuna permit applications)	727-824-5305 877-376-4877
To apply for permits online: www.nmfspermits.com	
NMFS nationwide federal fishing violations hotline NMFS 24-hour tuna information line (also for tuna permit applications) NMFS Highly Migratory Species Division NMFS Swordfish/Billfish Recreational Reporting	800-853-1964 888-872-8862 978-281-9260 301-713-2347 800-894-5528
Flower Garden Banks National Marine Sanctuary	409-621-5151
Florida Keys National Marine Sanctuary	305-809-4700
South Atlantic Fishery Management Council	843-571-4366
Gulf States Marine Fisheries Commission	228-875-5912
U.S. Coast Guard, 7th District (Florida east of St. Marks)	305-415-6781
U.S. Coast Guard, 8th District (St. Marks, Florida to Texas)	504-671-2245
Regional NMFS Office for Law Enforcement	727-824-5344
NMFS Enforcement Field Offices:	
St. Petersburg, FL Marathon, FL Niceville, FL Slidell, LA Galveston, TX Harlingen, TX	727-893-3616 305-743-3110 850-729-8628 985-643-6232 409-770-0812 956-423-3450

State Agencies:

Alabama Department of Conservation and Marine Resources Information or to report state fishing	251-861-2882
violations 24-hour voice mail to report state fishing	251-968-7576
violations	251-476-1256
Florida Fish and Wildlife Conservation Regulations Information Commission information To report state fishing violations Cellular phone	850-487-0544 850-488-4676 850-488-9924 888-404-3922 *FWC
Louisiana Department of Wildlife and Fisheries information To report state fishing violations	225-765-2800 800-442-2511
Mississippi Department of Marine Resources Information and to report state fishing violations	228-374-5000
Texas Parks and Wildlife Department Information To report state fishing violations	800-792-1112 512-389-4848 281-842-8100 800-792-game

Errata and Update Sheets

Supplemental "errata and update sheets" will be published periodically to reflect changes in fishing regulations implemented since this pamphlet was published. Contact the Gulf Council to obtain the most recent supplement.

NOTE: The Official Electronic Code of Federal Regulations for 50 CFR 622—for Fisheries of the Caribbean, Gulf of Mexico and South Atlantic is available online. Please visit www.gpoaccess.gov/cfr/index.html.



This publication was prepared for general informational purposes and has no legal force or effect. Fishing regulations are subject to change. A separate summary of recreational fishing regulations is available from the Gulf Council.

A publication of the Gulf of Mexico Fishery Management Council Pursuant to National Oceanic and Atmospheric Administration Award No. NAO5NMF4410011



Gulf of Mexico Fishery Management Council

2203 N. Lois Avenue Suite 1100 Tampa, FL 33607

Tel: 813-348-1630 Fax: 813-348-1711

Email: gulfcouncil@gulfcouncil org Web site www.gulfcouncil.org



Gulf States Marine Fisheries Commission 2404 Government Street Ocean Springs, Mississippi, 39564 www.gsmfc.org